# **Planning Property Report**

from www.dtpli.vic.gov.au/planning on 16 March 2017 10:36 AM

Address: 3 MILLAR ROAD YANAKIE 3960

Crown Description: Allot. 48H PARISH OF YANAKIE

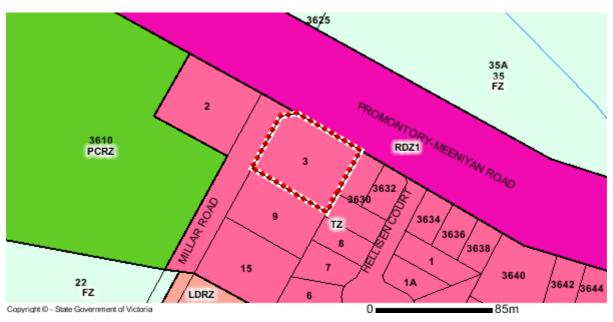
Local Government (Council): SOUTH GIPPSLAND Council Property Number: 190585

**Directory Reference: VicRoads** 103 D6

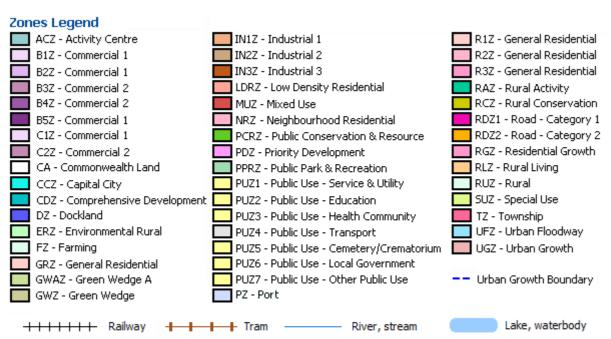
#### **Planning Zone**

**TOWNSHIP ZONE (TZ)** 

SCHEDULE TO THE TOWNSHIP ZONE



Note: labels for zones may appear outside the actual zone - please compare the labels with the legend.



Copyright © - State Government of Victoria

**Disclaimer:** This content is provided for information purposes only. No claim is made as to the accuracy or authenticity of the content. The Victorian Government does not accept any liability to any person for the information provided.

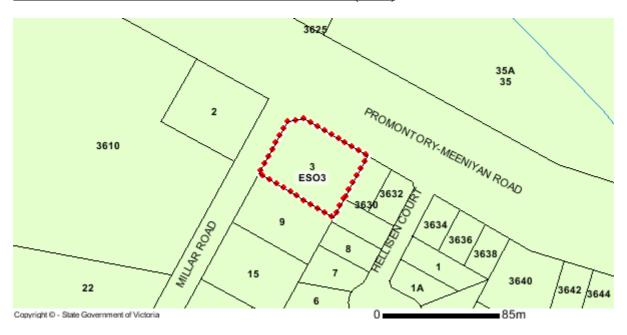
VICTORIA
State
Government

Environment, Land, Water and Planning

Read the full disclaimer at www.land.vic.gov.au/home/copyright-and-disclaimer Ordinary Meeting of Council No. 411 - 26 April 2017

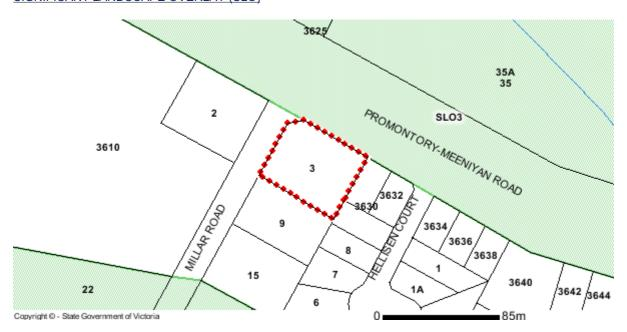
# **Planning Overlay**

#### **ENVIRONMENTAL SIGNIFICANCE OVERLAY (ESO) ENVIRONMENTAL SIGNIFICANCE OVERLAY - SCHEDULE 3 (ESO3)**



#### OTHER OVERLAYS

Other overlays in the vicinity not directly affecting this land SIGNIFICANT LANDSCAPE OVERLAY (SLO)



Copyright © - State Government of Victoria Disclaimer: This content is provided for information purposes only. No claim is made as to the accuracy or authenticity of the content. The Victorian Government does not accept any liability to any person for the information provided.



Water and Planning

### **Planning Overlays Legend**

| Overlays Legend                       |                                      |
|---------------------------------------|--------------------------------------|
| AEO - Airport Environs                | LSIO - Land Subject to Inundation    |
| BMO - Bushfire Management (also WMO)  | MAEO1 - Melbourne Airport Environs 1 |
| CLPO - City Link Project              | MAE02 - Melbourne Airport Environs 2 |
| DCPO - Development Contributions Plan | NCO - Neighbourhood Character        |
| DDO - Design & Development            | PO - Parking                         |
| DDOPT - Design & Development Part     | PAO - Public Acquisition             |
| DPO - Development Plan                | R0 - Restructure                     |
| EAO - Environmental Audit             | RCO - Road Closure                   |
| EMO - Erosion Management              | SBO - Special Building               |
| ESO - Environmental Significance      | SLO - Significant Landscape          |
| FO - Floodway                         | SMO - Salinity Management            |
| HO - Heritage                         | SRO - State Resource                 |
| IPO - Incorporated Plan               | VPO - Vegetation Protection          |
|                                       | — River, stream Lake, waterbody      |

Note: due to overlaps some colours on the maps may not match those in the legend.

# **Further Planning Information**

Planning scheme data last updated on 9 March 2017.

A **planning scheme** sets out policies and requirements for the use, development and protection of land. This report provides information about the zone and overlay provisions that apply to the selected land. Information about the State, local, particular and general provisions of the local planning scheme that may affect the use of this land can be obtained by contacting the local council or by visiting <u>Planning Schemes Online</u>

This report is NOT a **Planning Certificate** issued pursuant to Section 199 of the Planning & Environment Act 1987. It does not include information about exhibited planning scheme amendments, or zonings that may abut the land. To obtain a Planning Certificate go to <u>Titles and Property Certificates</u>

For details of surrounding properties, use this service to get the Reports for properties of interest

To view planning zones, overlay and heritage information in an interactive format visit Planning Maps Online

For other information about planning in Victoria visit <a href="www.delwp.vic.gov.au/planning">www.delwp.vic.gov.au/planning</a>

Copyright © - State Government of Victoria

**Disclaimer:** This content is provided for information purposes only. No claim is made as to the accuracy or authenticity of the content. The Victorian Government does not accept any liability to any person for the information provided.

VICTORIA
State
Government

Environment, Land, Water and Planning