

| Planning Information Services |

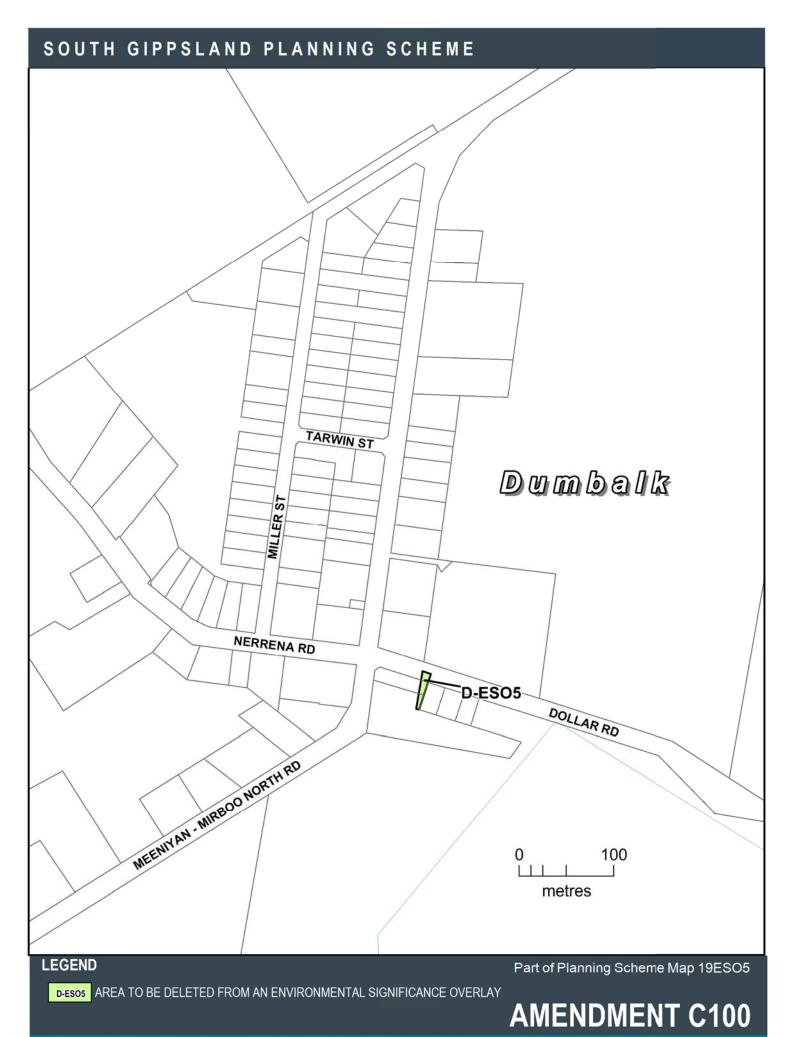








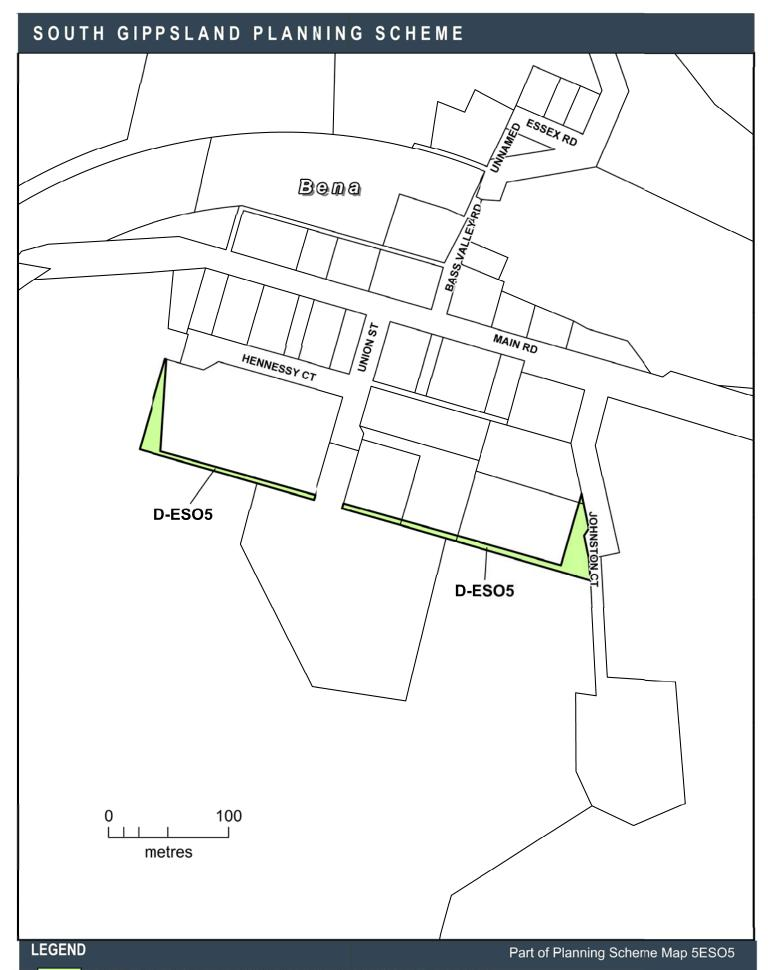




| Planning Information Services |







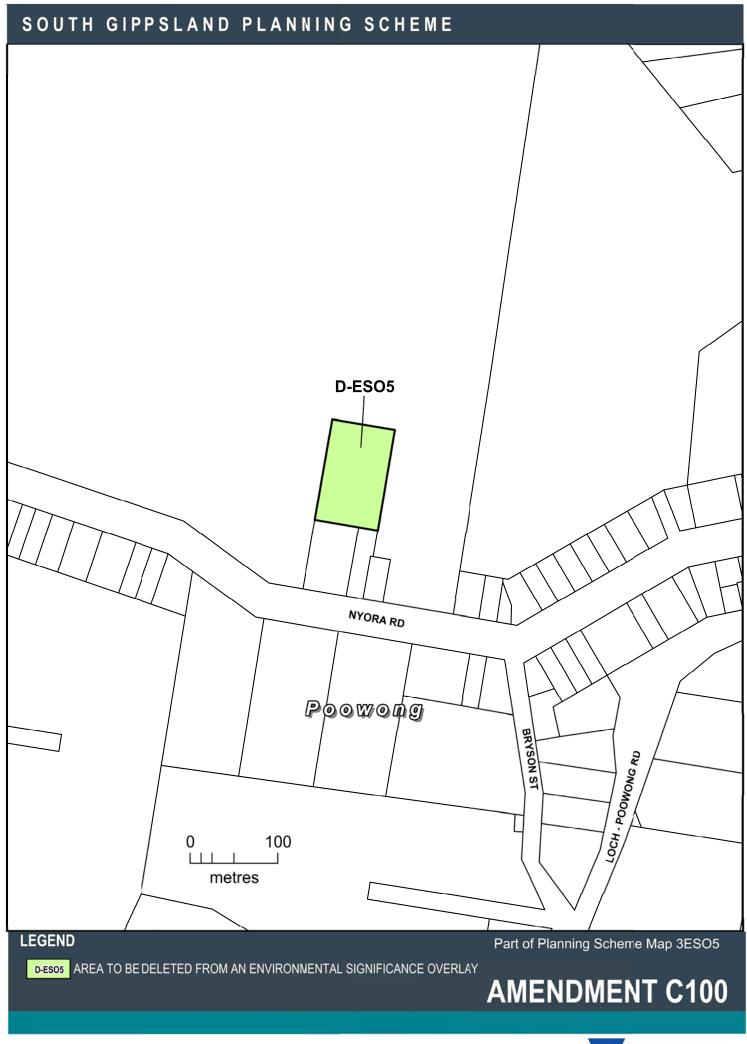
D-ESO5 AREA TO BE DELETED FROM AN ENVIRONMENTAL SIGNIFICANCE OVERLAY













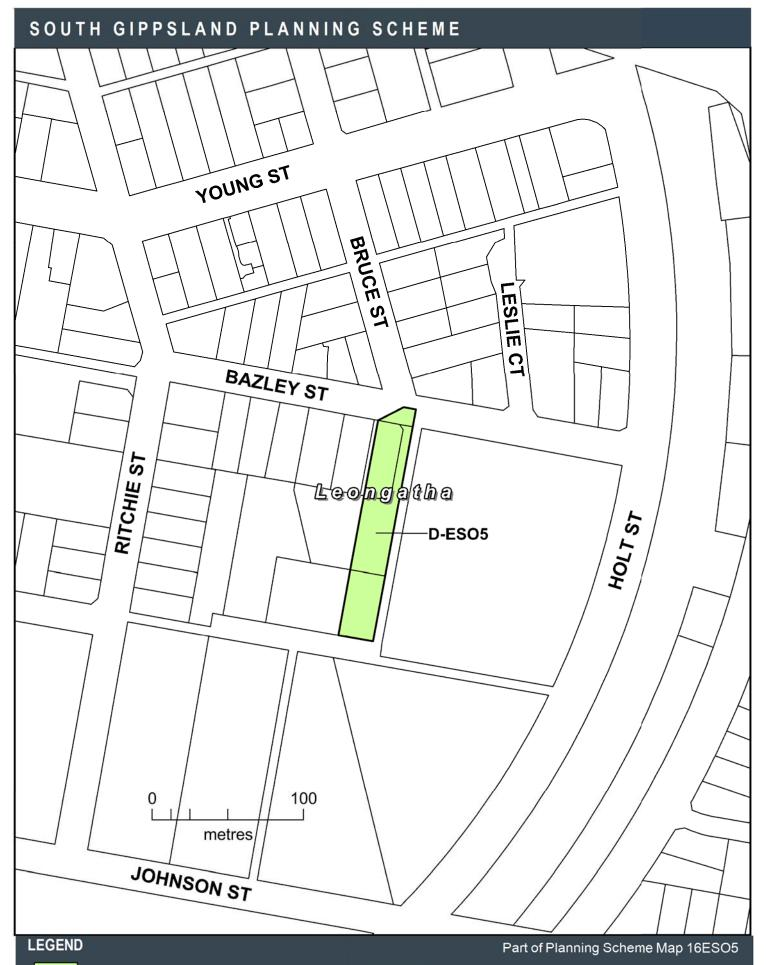




D-ESO5 AREA TO BE DELETED FROM AN ENVIRONMENTAL SIGNIFICANCE OVERLAY







D-ESO5 AREA TO BE DELETED FROM AN ENVIRONMENTAL SIGNIFICANCE OVERLAY





| Planning Information Services |



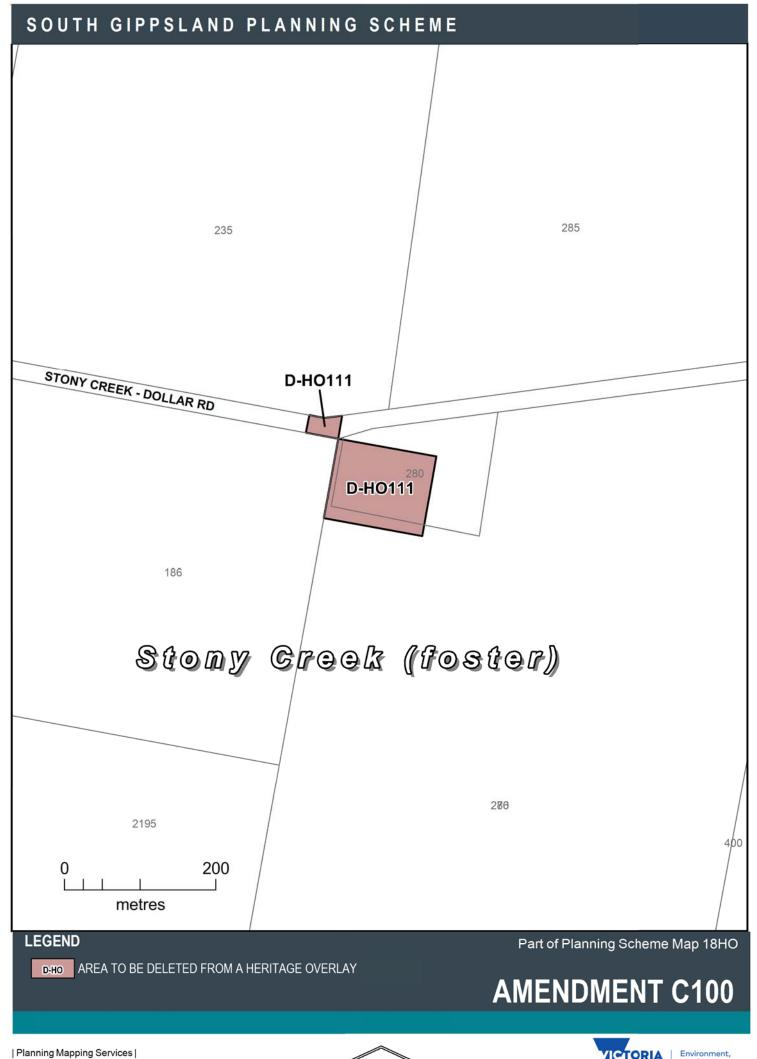




| Planning Mapping Services | | Planning Information Services |

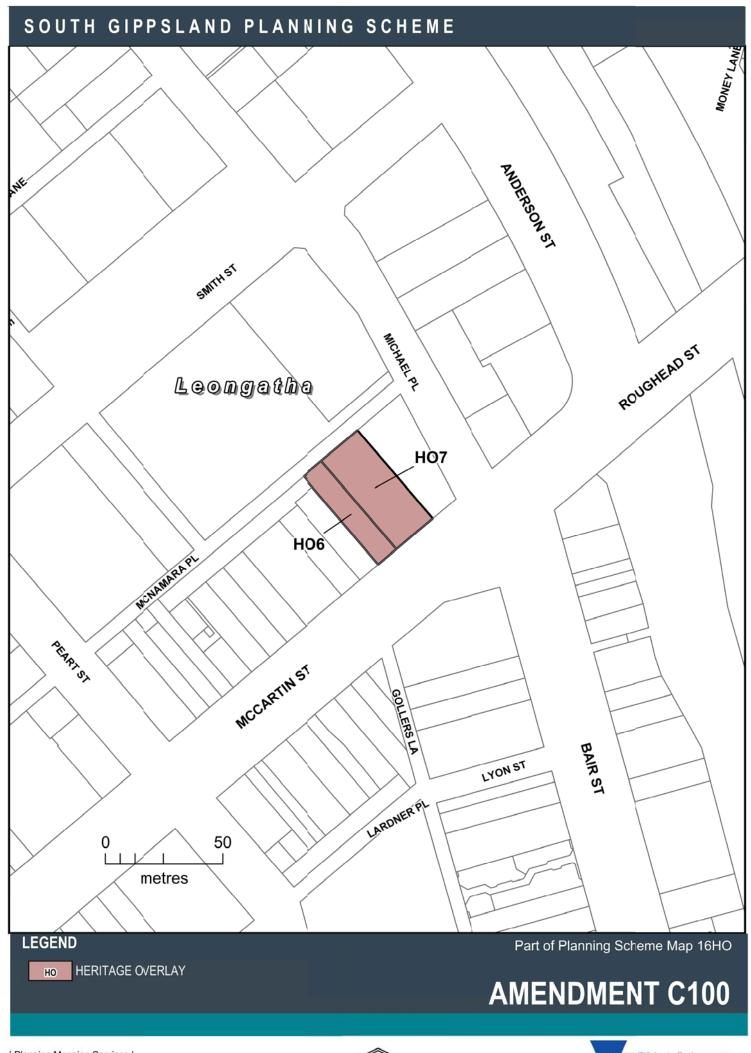




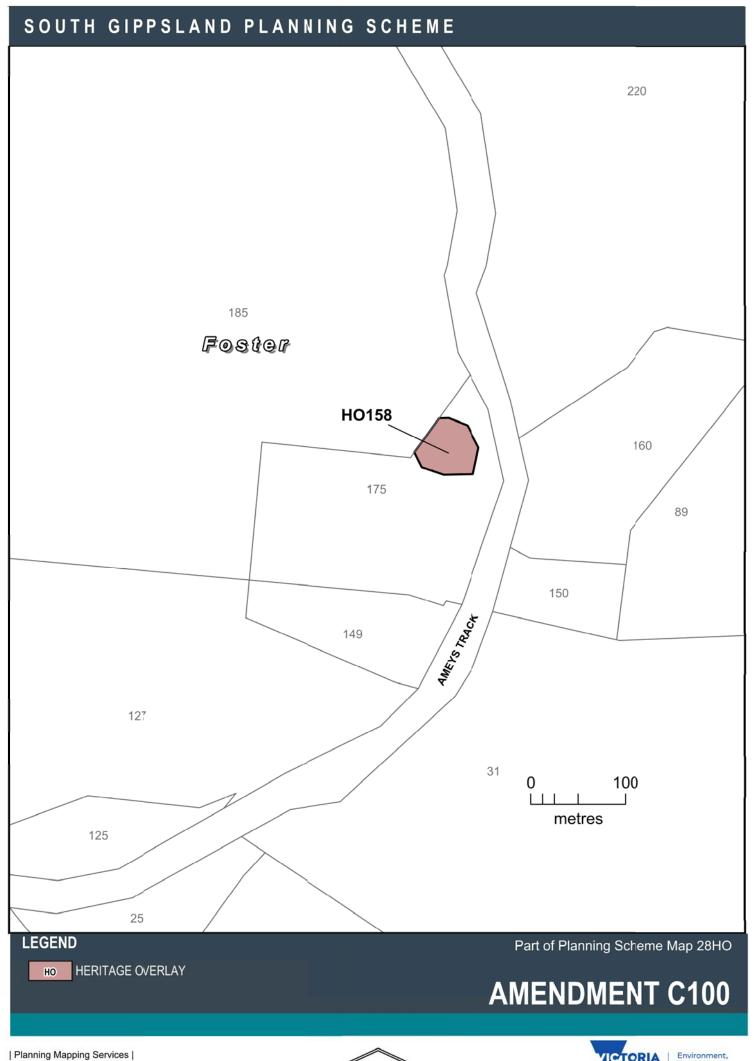






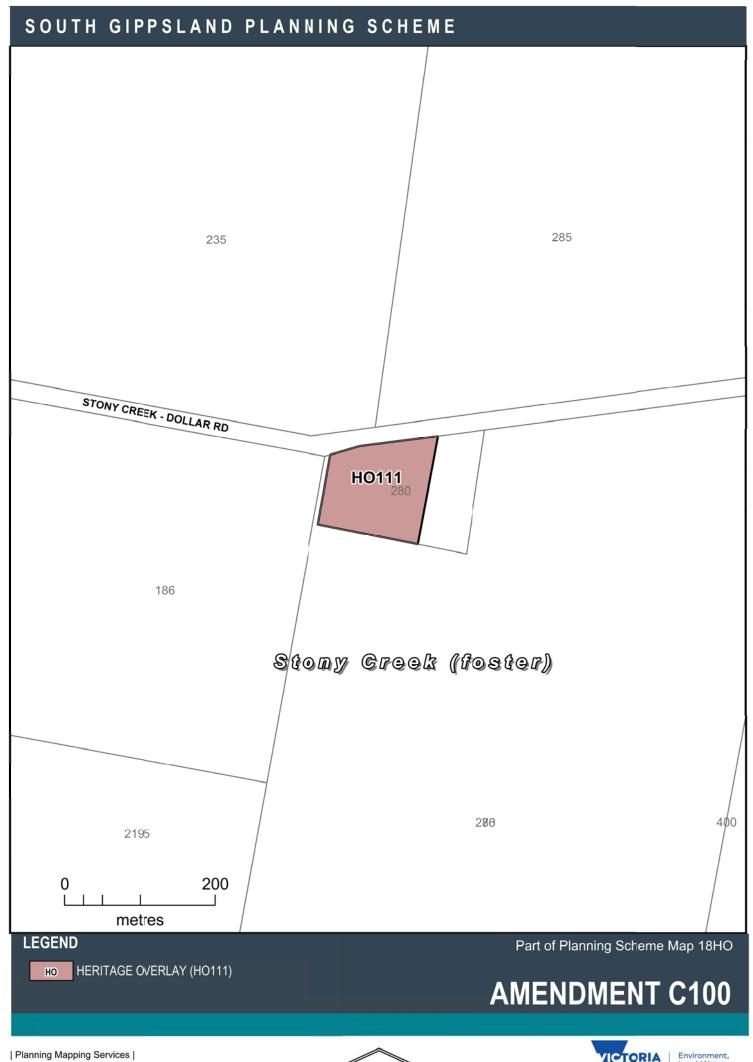






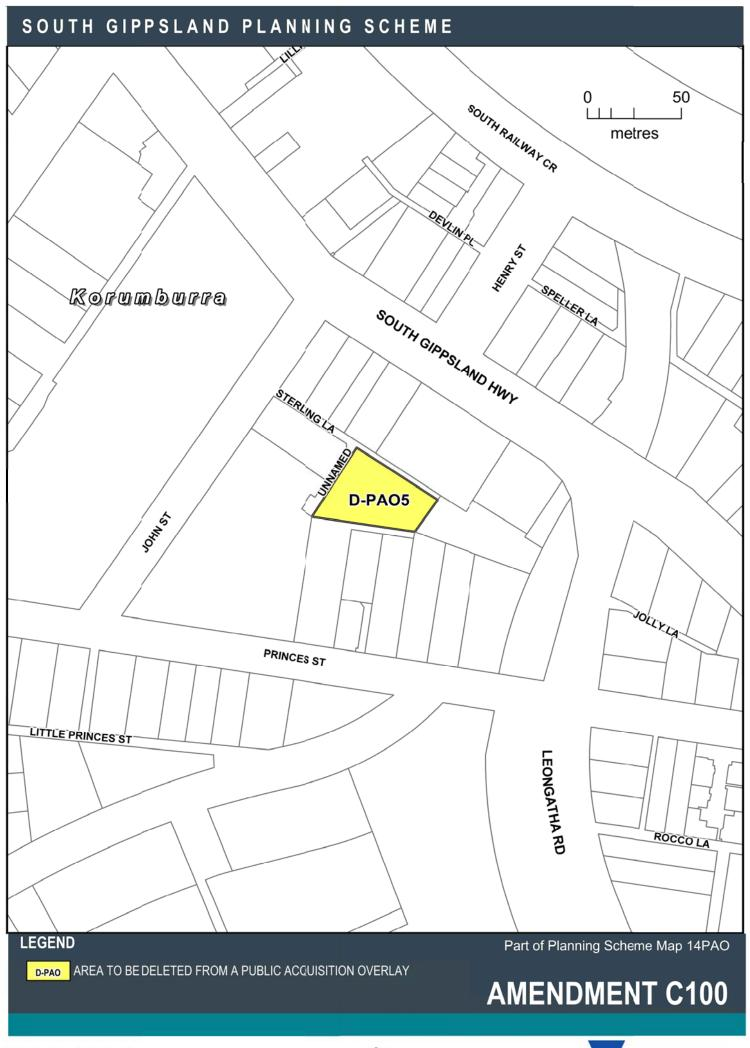




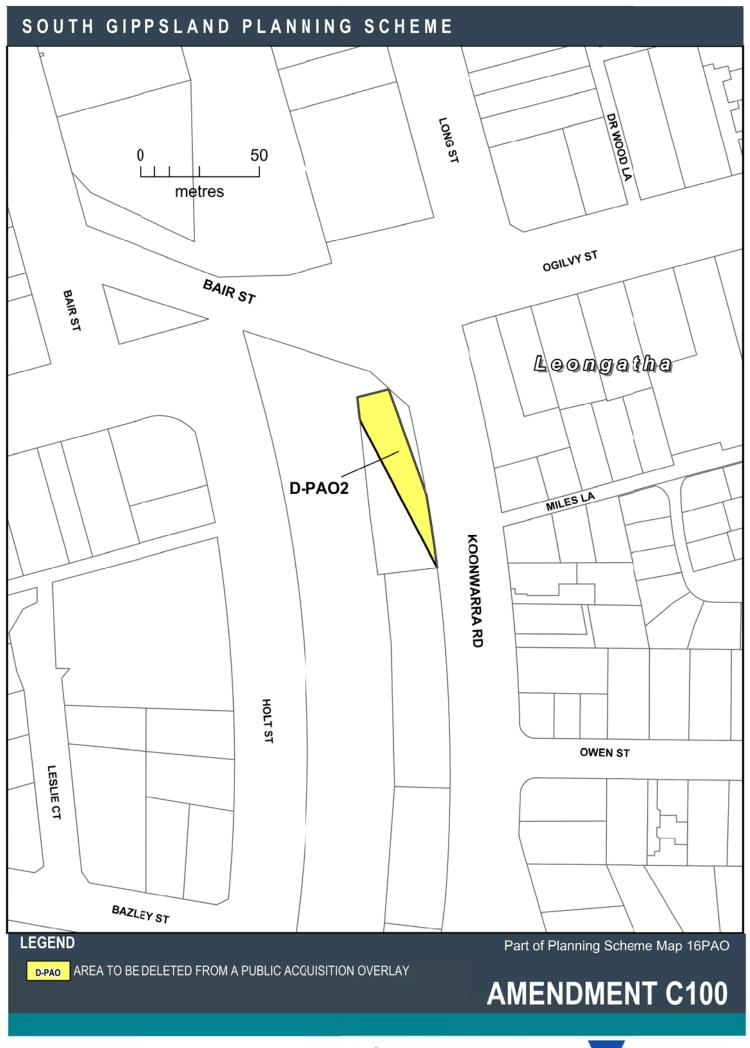








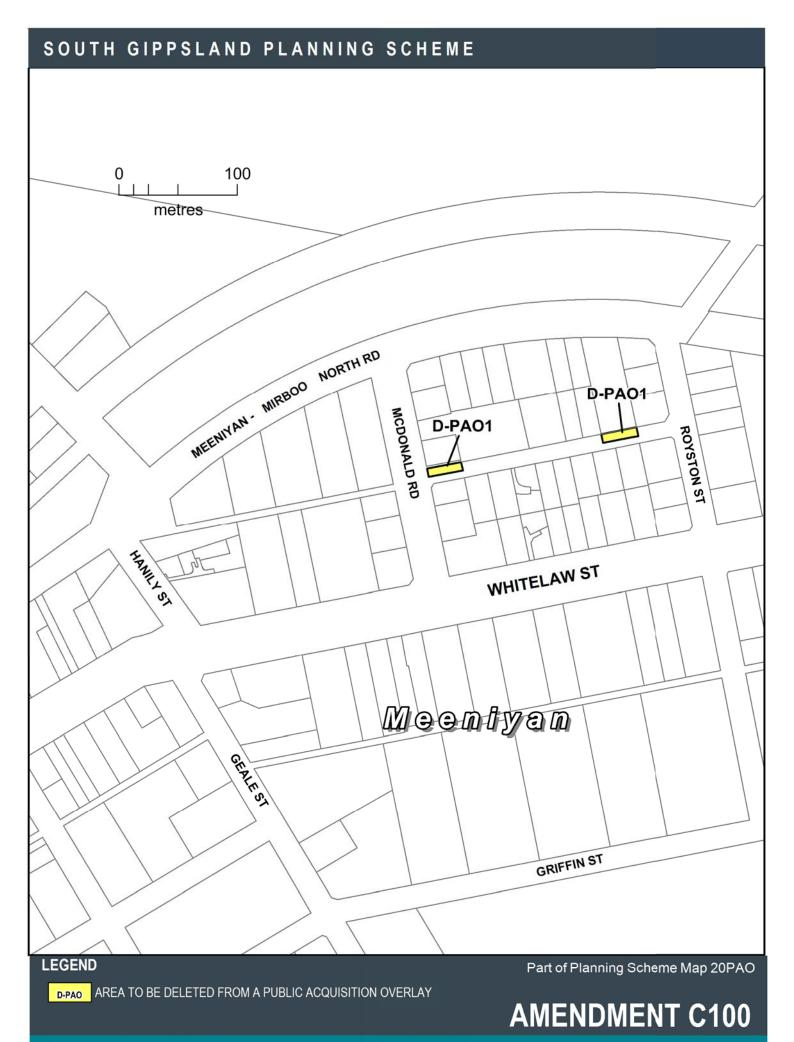




| Planning Information Services |

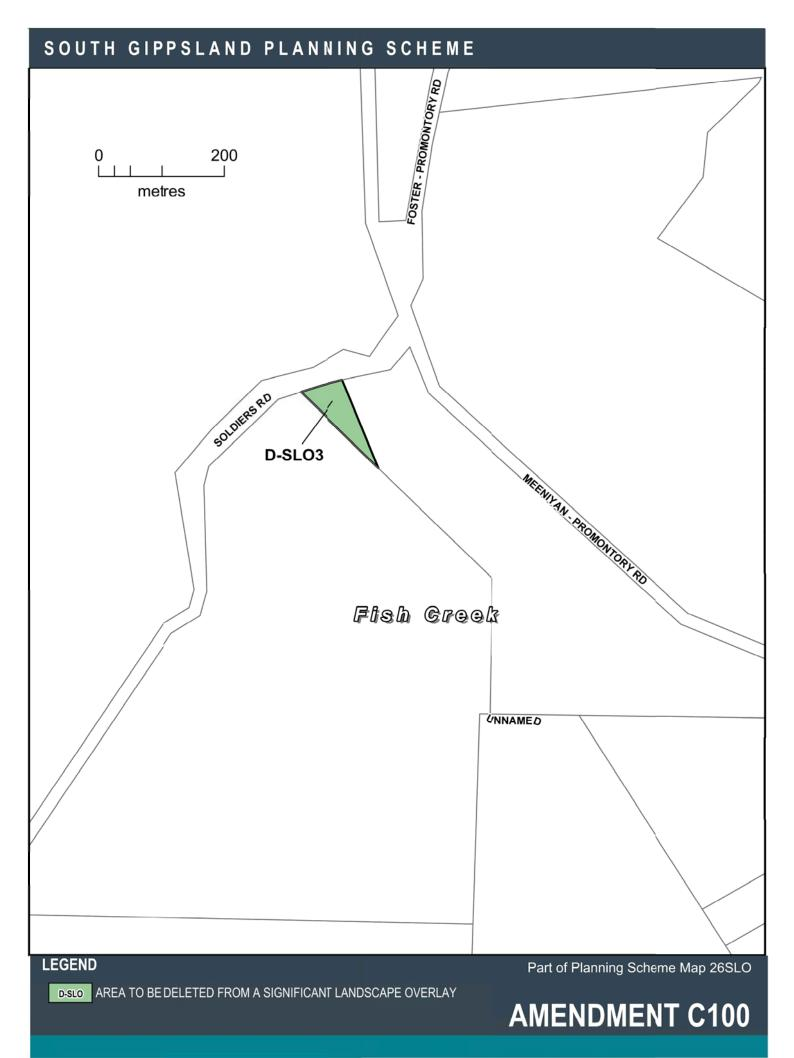






| Planning Information Services | | Planning |



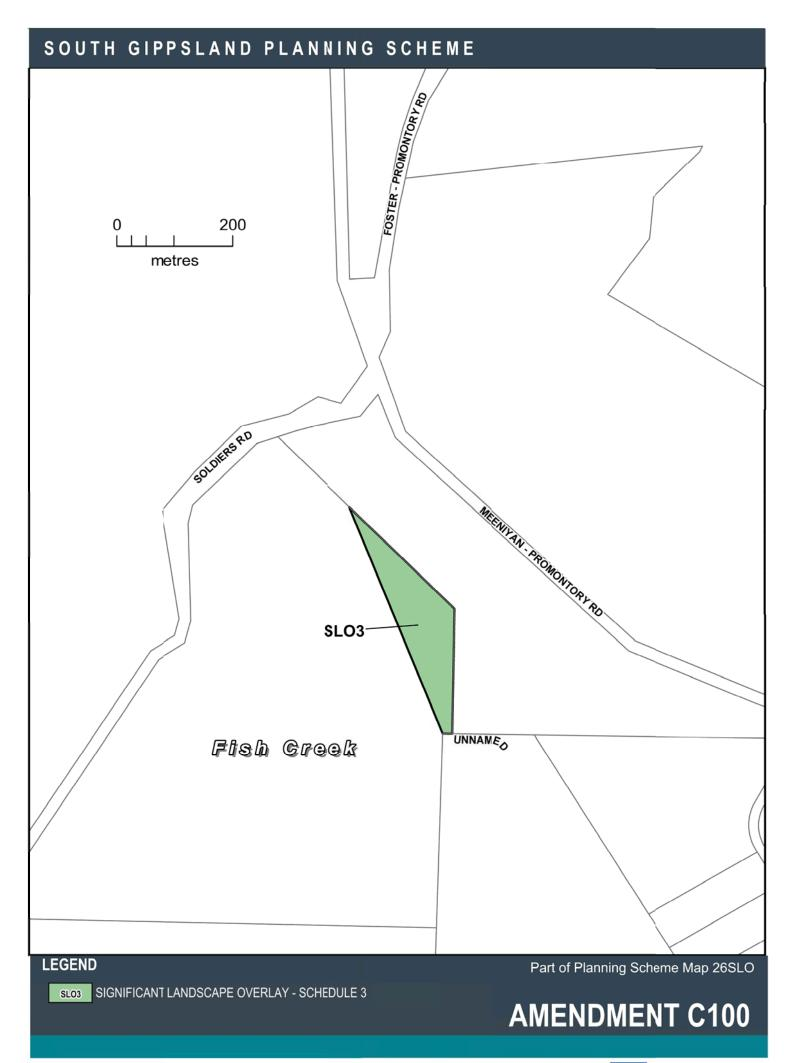




| Planning Information Services |



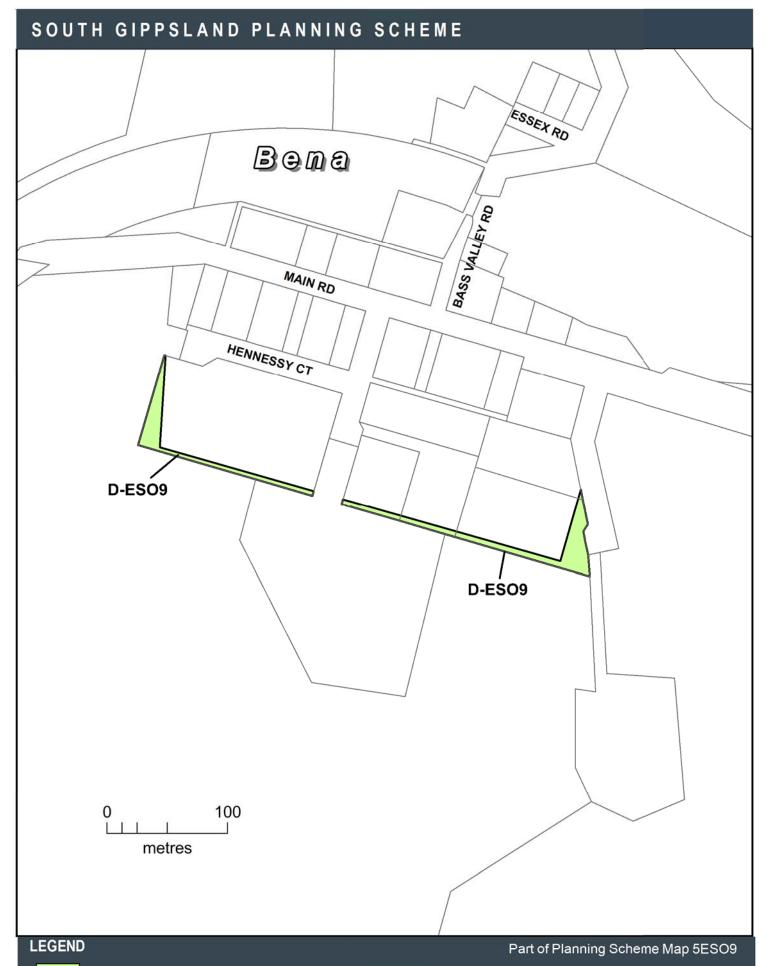




| Planning Mapping Services | | Planning Information Services |

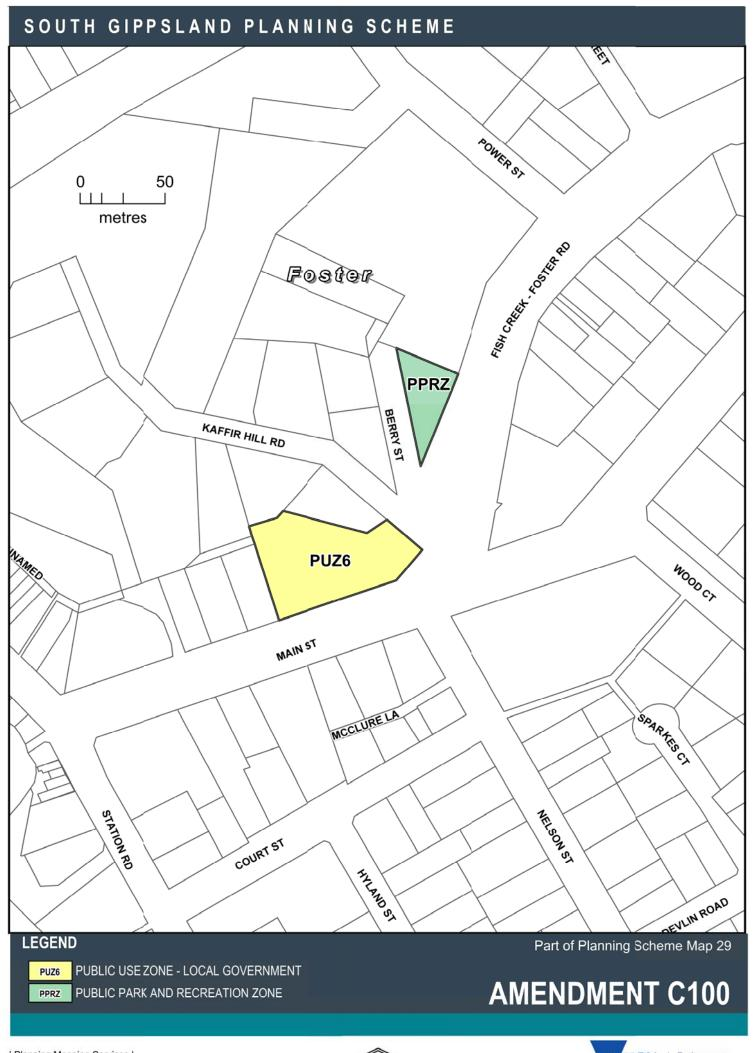




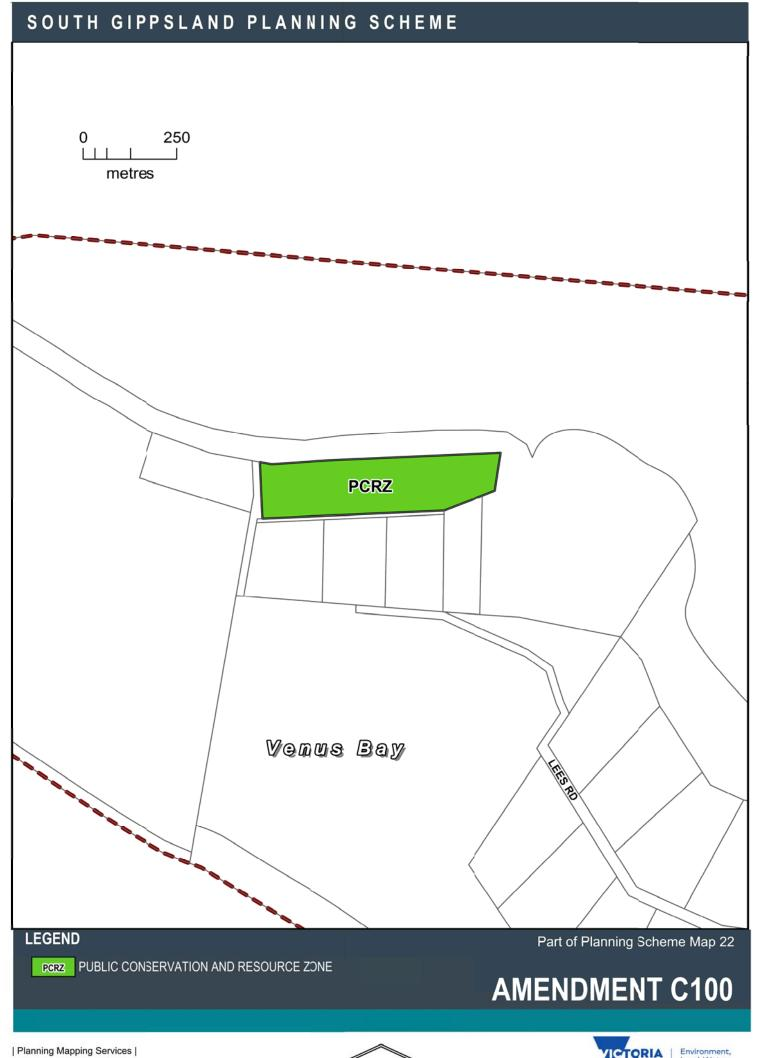


D-ES09 AREA TO BE DELETED FROM AN ENVIRONMENTAL SIGNIFICANCE OVERLAY



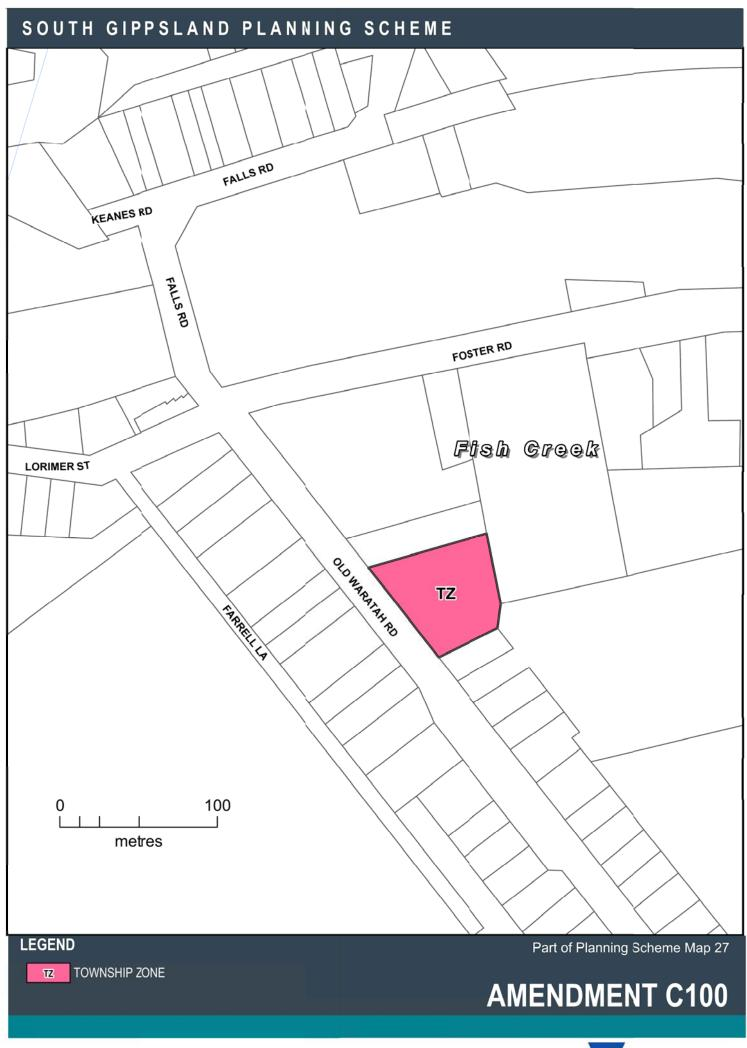




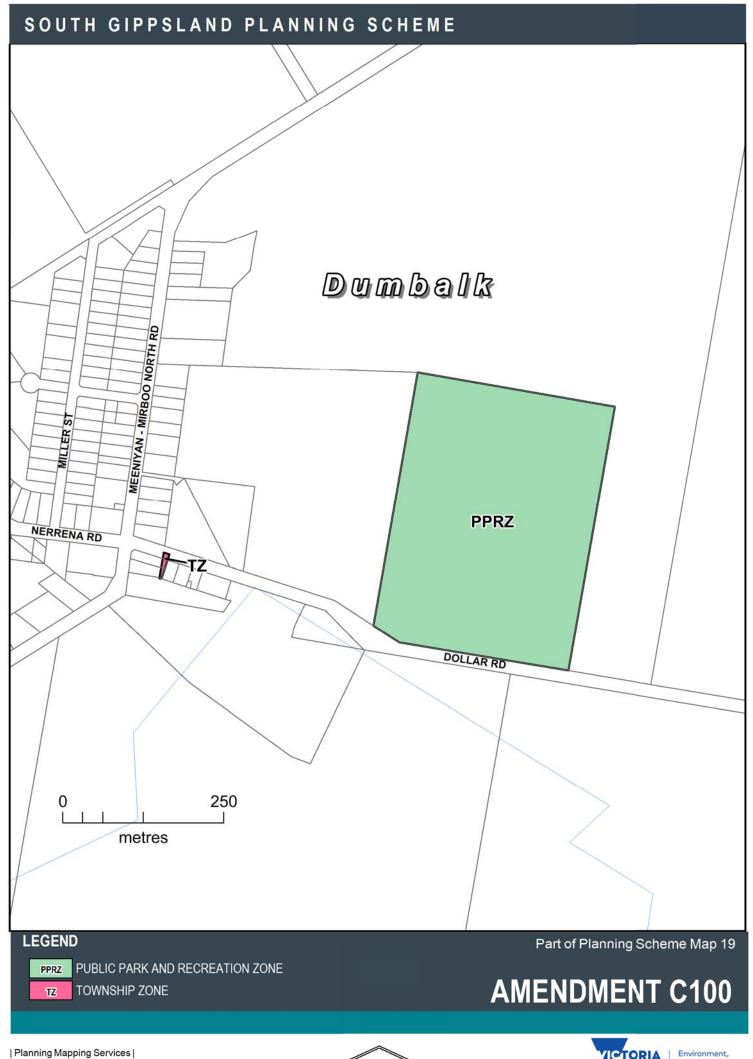






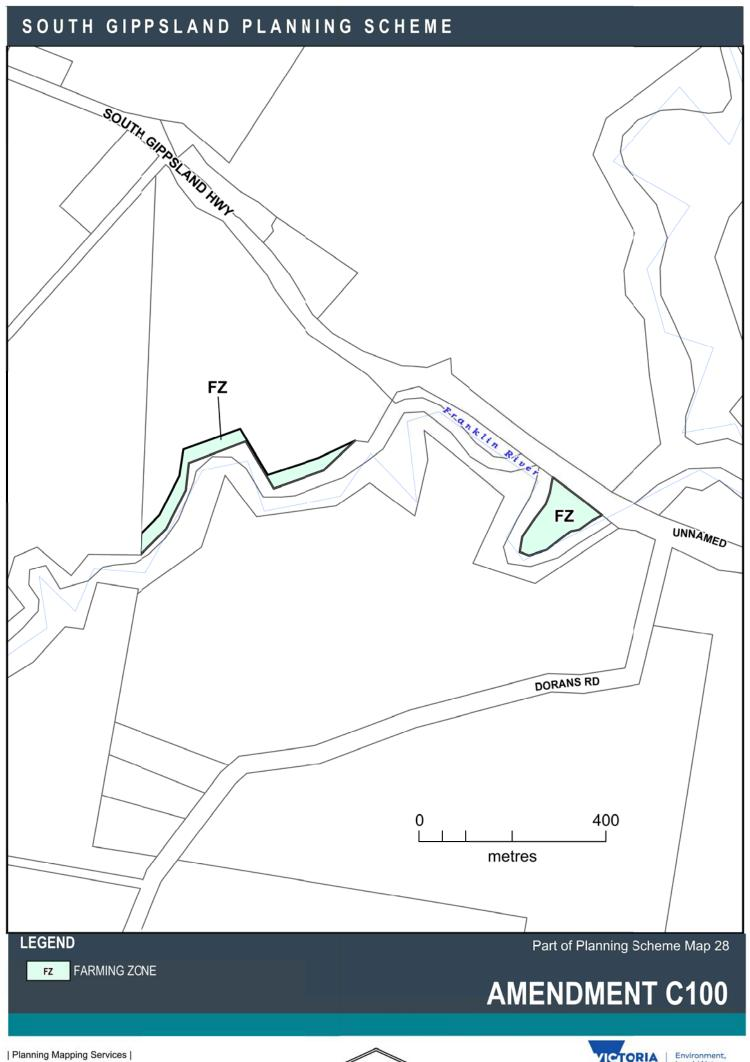




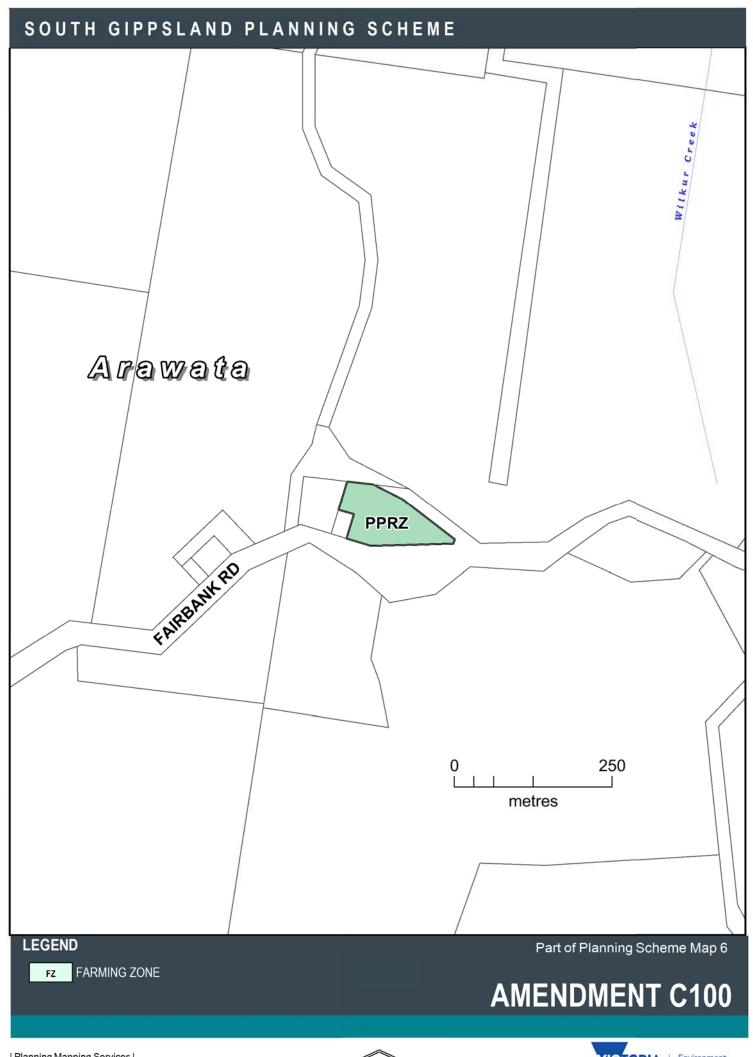


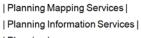


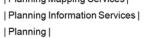


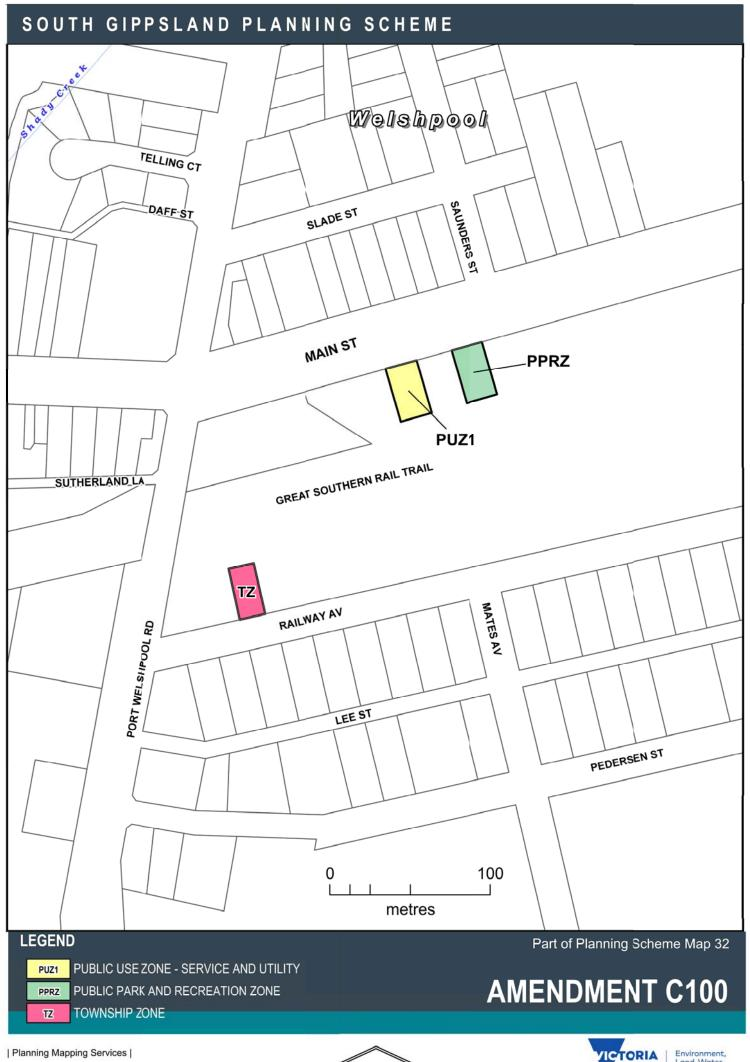




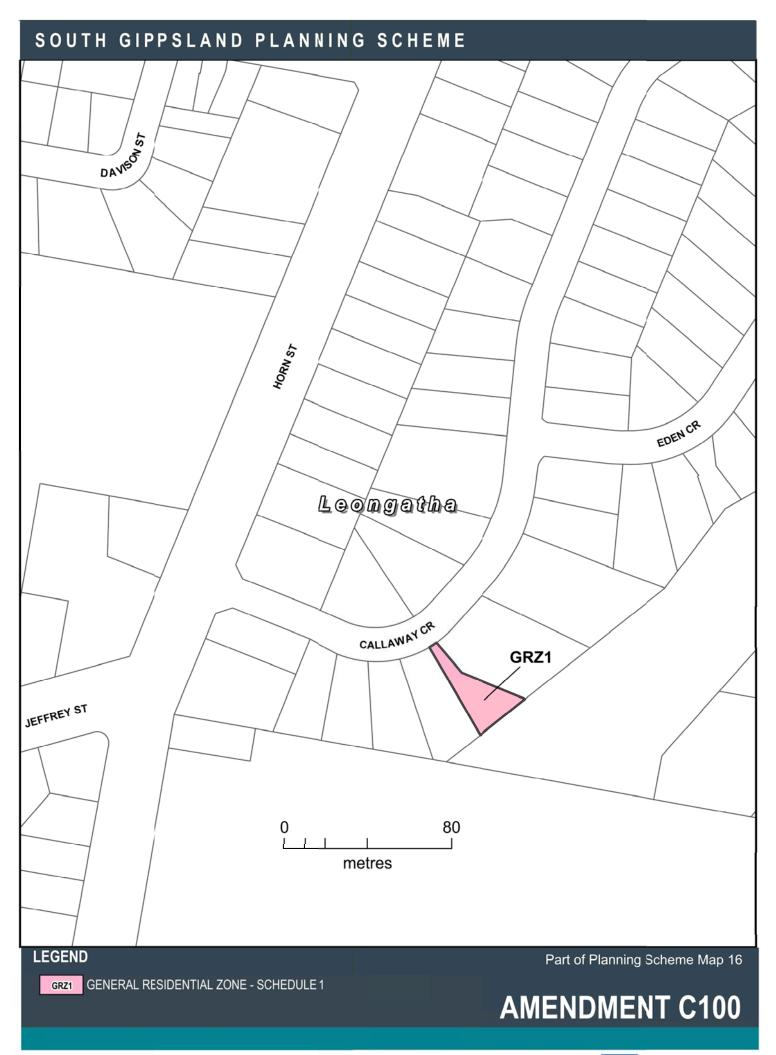




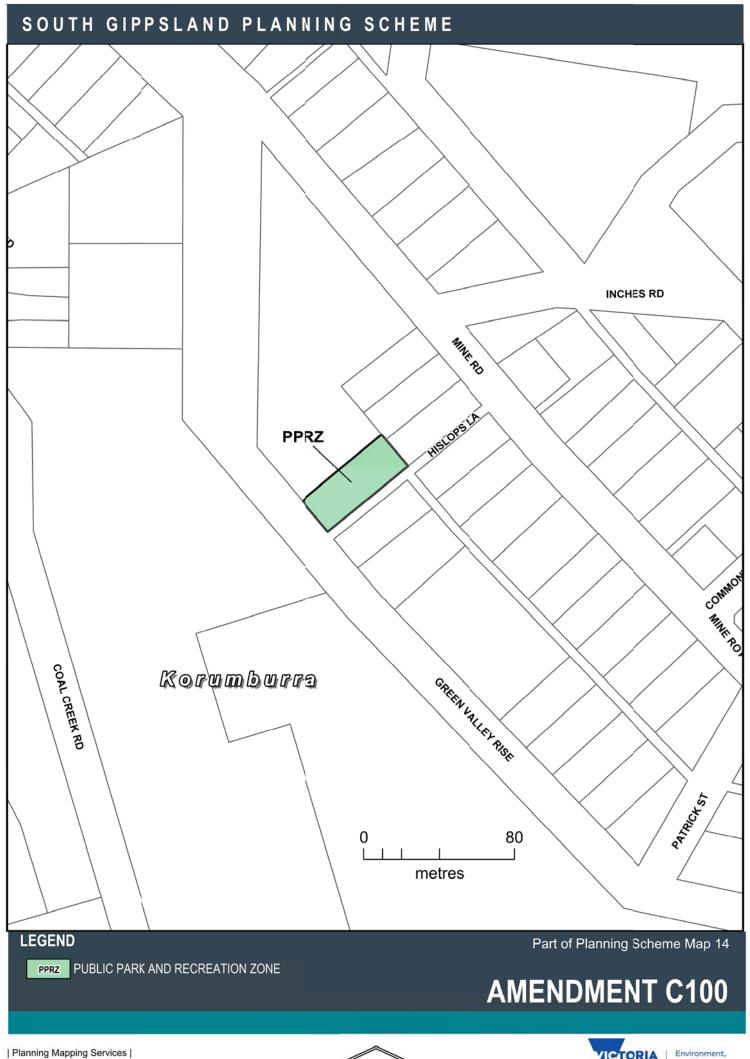






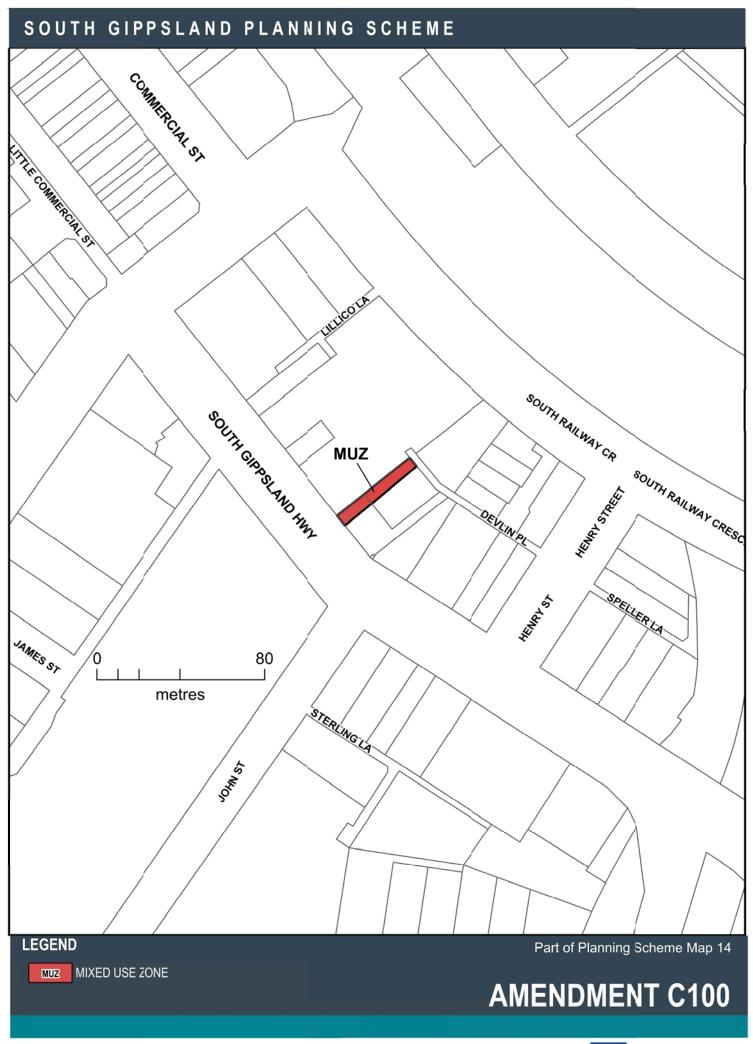




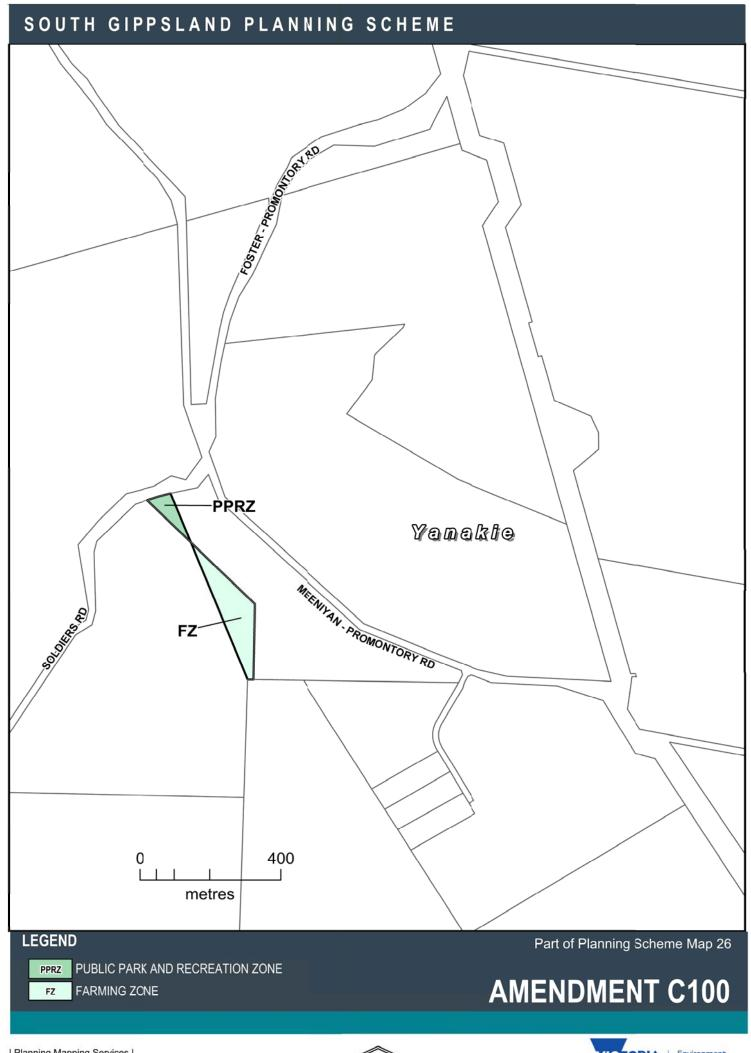


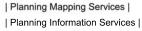














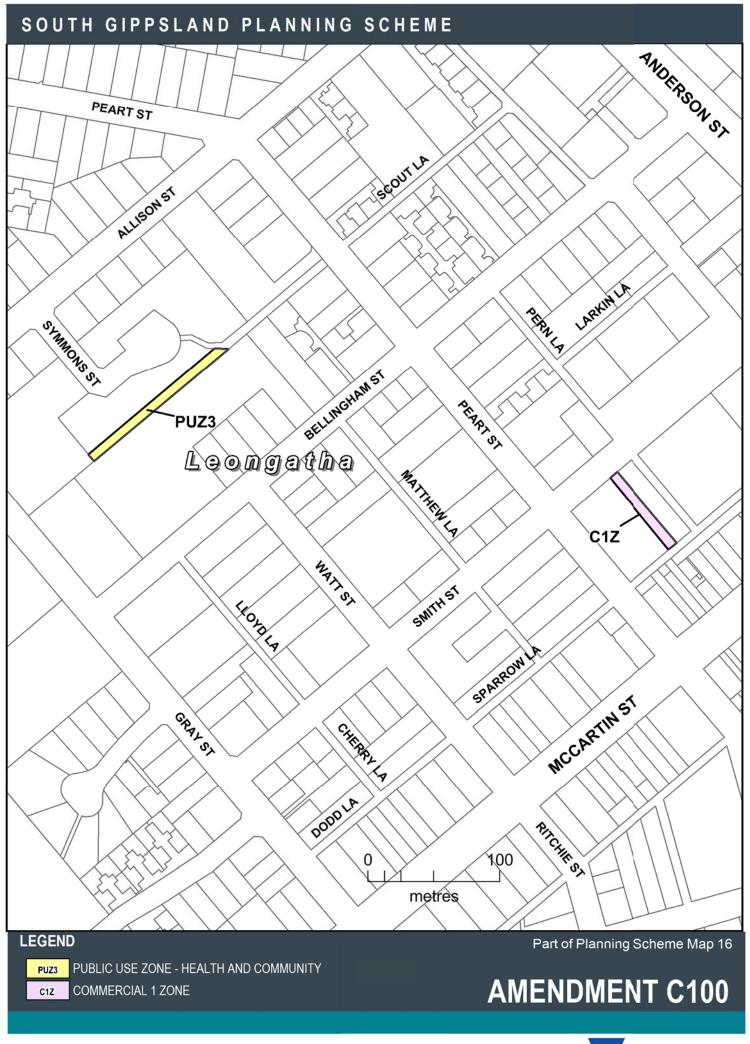








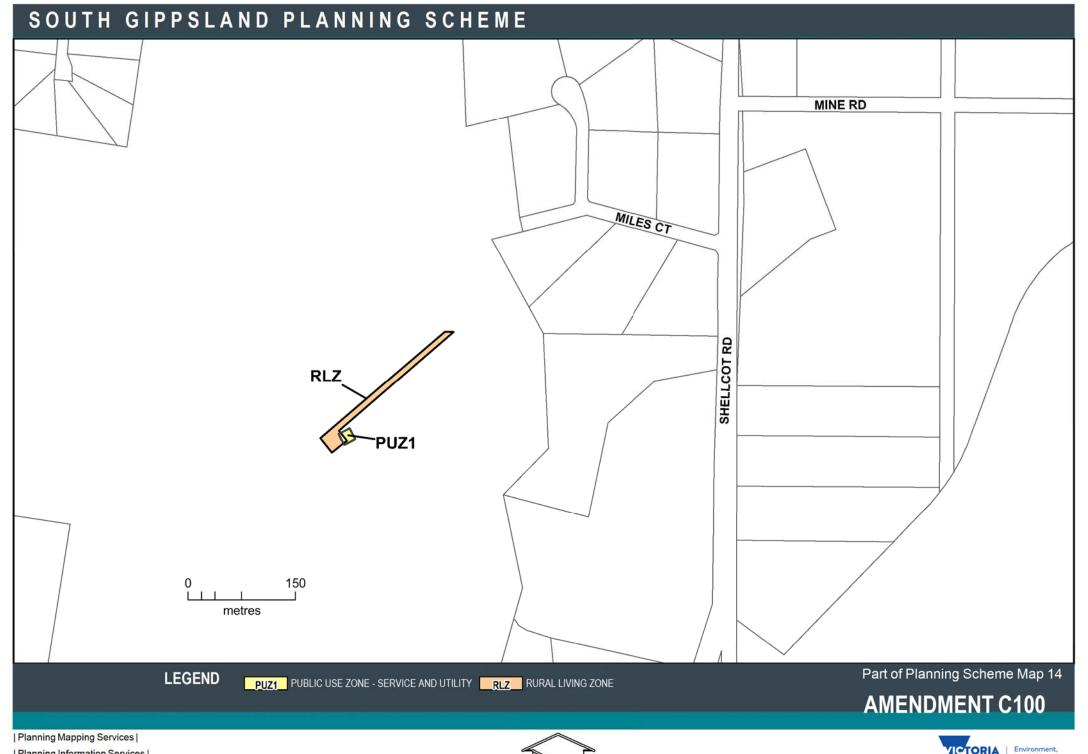




| Planning Mapping Services | | Planning Information Services | | Planning |







Environment, Land, Water and Planning

