

Come for the beauty, Stay for the lifestyle

Restructure Plans for Old and Inappropriate Subdivisions in South Gippsland Shire August 2019

This document is incorporated at Clause 72.04 of the South Gippsland Planning Scheme as **Restructure Plans for Old and Inappropriate Subdivisions in South Gippsland Shire August 2019** to inform Clause 45.05 – Restructure Overlay, Schedules 1 to 21, and the Schedule to Clause 51.01 – Specific Sites and Exclusions.

Restructure Plans for Old and Inappropriate Subdivisions in South Gippsland Shire August 2019

1.0 Preamble

This document is incorporated into the South Gippsland Planning Scheme, pursuant to Clause 72.04 (Documents Incorporated into this Planning Scheme), as *Restructure Plans for Old and Inappropriate Subdivisions in South Gippsland Shire August 2019*. The document applies to land affected by the Restructure Overlay. It is to be used when assessing planning applications on land where a Restructure Overlay applies.

If there are any inconsistencies between the specific controls in this Incorporated Document and any other provision of the South Gippsland Planning Scheme, the specific controls in this Incorporated Document will prevail.

2.0 Background Information

Application of the Restructure Overlays to old and inappropriate subdivisions is a means of managing existing subdivided areas which, if not appropriately managed, would have serious environmental, servicing and social impacts (including environmental risk to the community) as well as the potential for amenity conflict with existing agricultural uses and the proliferation of dwellings in inappropriate areas.

This document relates largely to historically envisaged railway and port settlements, former coal mining townships and State Government land settlement schemes from the late 19th century. For completeness, the document also includes the Venus Bay Restructure Plans which previously existed in the planning scheme.

The document also seeks to identify redundant, disused road reserves to be consolidated so as to form larger lots in an orderly manner. Their existing condition and need for future planning has been taken into account. For example, many of these roads have not been made and are not required for access to a lot or the coast.

3.0 Objectives of this Incorporated Document

To manage the subdivision, use and development of Restructure Overlay areas to:

- Prevent the further fragmentation of landholdings and reduce the number of small and inappropriately located lots in Restructure Overlay areas by encouraging the subdivisional restructuring and consolidation of multiple-lot landholdings.
- Minimise adverse environmental effects and risks, minimise adverse impacts on surrounding agricultural activity, minimise adverse impacts on agricultural, landscape and water catchment values, and reduce community servicing inefficiencies, resulting from dwelling development in old and inappropriate subdivisions.
- Encourage the closure of redundant, disused road reserves and their subsequent consolidation into adjoining agricultural land within the identified Restructure Lots, particularly where these road reserves are centrally located.

4.0 Restructure Plans

The Restructure Plans at Section 7.0 apply to all land affected by the Restructure Overlay (RO). There is a separate Restructure Plan for each of the 21 areas which is listed in the Schedule to the Restructure Overlay. Individual Restructure Lots and their corresponding Restructure Lot numbers are identified in the Restructure Plans. The table attached to each individual Restructure Plan forms part of the Restructure Plan.

5.0 Specific Sites and Exclusions that apply under Schedule to Clause 51.01

The Schedule to Clause 51.01 of the South Gippsland Planning Scheme provides site specific requirements relating to the use and development of land contained within the *Restructure Plans for Old and Inappropriate Subdivisions in South Gippsland Shire August 2019.* These provisions apply to all Restructure Overlay areas identified in this Incorporated Document.

The site specific provisions listed in this document apply in addition to the provisions of any zone, overlay or other planning scheme requirement which affects the specified property. As noted in Section 1.0, to the extent of any inconsistency, the provisions of the site specific controls prevail.

For clarity, it is noted that the Incorporated Document does not:

- Exclude the need for a planning permit where this is required elsewhere in the South Gippsland Planning Scheme;
- Override Clause 63 Existing Use Rights (i.e. consolidation is not required to continue the use or to construct or carry out the buildings and works associated with a replacement dwelling allowed under Clause 63).

Expiry of 'Specific Sites and Exclusions' provisions

The above listed 'Specific Sites and Exclusions' provisions will expire 1 January 2065 unless otherwise extended.

5.1 All Lots

Development of land controls

The requirements of Clause 45.05-2 Dwellings and other buildings in the Restructure Overlay are varied as follows:

- A permit is not required to:
 - Extend an existing habitable building provided the gross floor area of the additions does not exceed 100 square metres.
 - Construct a non-habitable building associated with an existing dwelling provided the gross floor area of the building does not exceed 100 square metres.
 - Construct a non-habitable agricultural building provided that one side is open.
 - Construct a non-habitable building undertaken by or on behalf of a public authority.

It is noted that the Restructure Overlay does not trigger a planning permit for works, only for buildings.

Subdivisions

The requirements of Clause 45.05-1 Subdivision in the Restructure Overlay are varied as follows:

- A permit may be granted to allow land to be consolidated or subdivided in a form which varies from the Restructure Lot boundaries shown on a Restructure Plan, only where the variation from the Restructure Plan:
 - Is generally in accordance with the Restructure Plan;
 - Ensures disused road reserves are incorporated into Restructure Lots to the maximum extent possible; and
 - Will not increase the number of dwelling entitlements or number of lots allowed by the Restructure Plan.

Such a permit may be granted where a disused road reserve that separates one or more Restructure Lots is included in Restructure Lots in a manner different to the Restructure Lot plans at Section 7.0 subject to the agreement of the authority responsible for the disused road reserve and adjoining land owners and consideration of future access needs including access to lots and to the coastline.

Application Requirements

An application for a permit on land where the Restructure Overlay applies must be accompanied by the following information, as appropriate:

- A site analysis that outlines notable features of the Restructure Lot site and surrounding area including topography (one metre contour intervals required on maps), vegetation, proposed and existing buildings and works, roads (made and unmade), utility services, easements, soil type and other relevant features.
- The availability of infrastructure, including legal access and roadways; utility services, including sewerage, water, drainage, electricity, gas and telecommunications.
- Details of agricultural activities occurring on adjoining land and how a new dwelling will not affect, or be affected by these activities.
- Evidence of a Consolidated Plan title or evidence of ownership approval for lots to be consolidated in accordance with the relevant Restructure Plan listed in the Schedule to Clause 45.05 Restructure Overlay.

An application to vary the Restructure Lot boundaries shown on a Restructure Plan must be accompanied by:

- The written views and / or agreement of the authority responsible for the ownership of the road reserve and adjoining landowners as relevant; and
- A written statement explaining the reasons for the proposed changes to the Restructure Lot boundaries and how they respond to the objectives at Section 3.0.

5.2 Type A Lots (Single Dwelling Lots with Section 2 Uses and Accommodation Restricted)

Use of land controls

The requirements of Tables of Uses in the Farming Zone (Clause 35.07-1) and Rural Activity Zone (Clause 35.08-1) are varied as follows:

• Dwelling is a Section 1 use (permit not required) subject to the following conditions:

- The land has been consolidated or subdivided in accordance with the Restructure Plan or otherwise consolidated /or subdivided to the satisfaction of the Responsible Authority, and
- Must be the only dwelling on the approved consolidated or subdivided lot.

If these conditions are not met, the use is prohibited (Section 3 use).

 Any use of land for which a planning permit is required (Section 2 use) must not be approved until the land has been consolidated or subdivided in accordance with the Restructure Plan, or otherwise consolidated or subdivided to the satisfaction of the Responsible Authority.

The requirements of the Tables of Uses in the Township Zone (Clause 32.05-2), Public Park and Recreation Zone (Clause 36.02-1) and Public Conservation and Resource Zone (Clause 36.03-1) are varied as follows:

• Any use of land for which a planning permit is required (Section 2 use) must not be approved until the lot has been consolidated or subdivided in accordance with the Restructure Plan identified at Section 7.0, or otherwise consolidated or subdivided to the satisfaction of the Responsible Authority.

5.3 Type B Lots (Accommodation Prohibited)

Use of land controls

The requirements of Tables of Uses in the Farming Zone (Clause 35.07-1) and Rural Activity Zone (Clause 35.08-1) are varied as follows:

• The use of land for Accommodation is prohibited (Section 3 use).

The requirements of the Tables of Uses in the Township Zone (Clause 32.05-2), Public Park and Recreation Zone (Clause 36.02-1) and Public Conservation and Resource Zone (Clause 36.03-1) are varied as follows:

• The use of land for Accommodation is prohibited (Section 3 use).

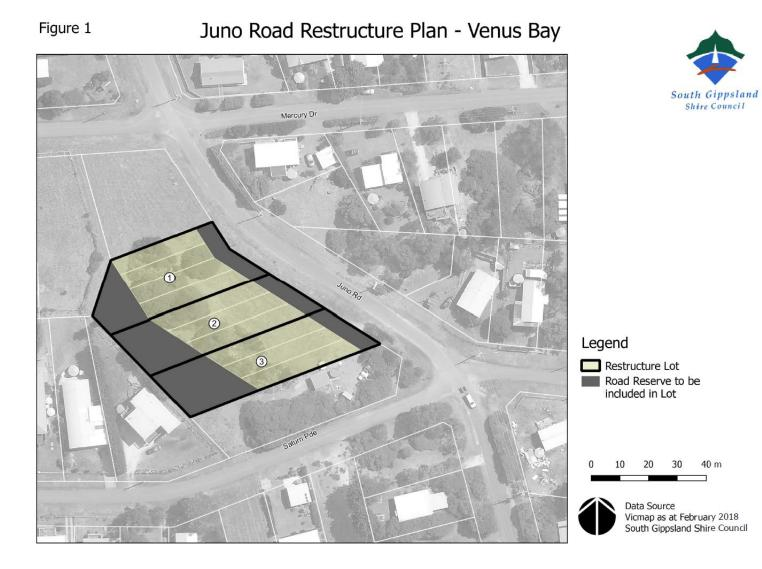
6.0 Restructure Overlay Areas

Table 1

| RO / Figure Number | Location | |
|--------------------|---|--|
| RO1 / Figure 1 | Land located at Venus Bay on Juno Road and Mercury Drive | |
| RO2 / Figure 2 | Land located at Venus Bay on Atkinson Avenue | |
| RO3 / Figure 3 | Land located at Venus Bay on Black Avenue | |
| RO4 / Figure 4 | Land located at Jeetho on Wettenhalls Road | |
| RO5 / Figure 5 | Land located at Outtrim on Beard Street, Cross Street, Hegarty Street, Lomagnos Road, Main Road, Outtrim-Moyarra Road and Rileys Road | |
| RO6 / Figure 6 | Land located at Whitelaw on Korumburra-Bena Road | |
| RO7 / Figure 7 | Land located at Jumbunna on Cruickshank Road, Gooches Road, Herring Lane, Lynn Street, Mcleans Road, Tavener Road, Hazel Road and Rees Road | |
| RO8 / Figure 8 | Land located at Tarwin on Dowds Road, the South Gippsland Highway and Tarwin Lower Road | |
| RO9 / Figure 9 | Land located at Meeniyan West on McIlwaine Street and the South Gippsland Highway | |
| RO10 / Figure 10 | Land located at Newcastle on Scott and Faheys Road and the South Gippsland Highway | |
| RO11 / Figure 11 | Land located at Hoddle on Lowrys Road and Fish Creek-Foster Road | |
| RO12 / Figure 12 | Land located at Bennison on Durston Road and Port Franklin Road | |
| RO13 / Figure 13 | Land located at Port Franklin on Port Franklin Road and Lower Toora Road | |
| RO14 / Figure 14 | Land located at Hedley on Salmon Road and the South Gippsland Highway | |
| RO15 / Figure 15 | Applies to a number of properties located south of Toora in an area known as the Grip Road Estate. The land is generally located between the Great Southern Rail Trail (to the north), the coast (south), the Franklin River (west) and Buckland's Road vicinity (east). | |
| RO16 / Figure 16 | Applies to a number of properties located between McPhee Rd and Hall Rd, Buffalo. | |
| RO17 / Figure 17 | Applies to a number of properties located on the north side of Cornell Rd, Darlimurla. | |
| RO18 / Figure 18 | Applies to six lots and an undeveloped road reserve on the south east side of the intersection of Todds Road and the South Gippsland Highway, Hedley. | |
| RO19 / Figure 19 | Applies to a number of properties located between Telegraph Rd and the coast, and generally east of Port Welshpool Rd at Port Welshpool. | |
| RO20 / Figure 20 | Applies to a number of properties located on the west side of Jacks Road, Stony Creek | |
| RO21 / Figure 21 | Applies to 9 lots on the south west corner of Dollar Hall Rd and Foster- Mirboo Rd, Dollar | |

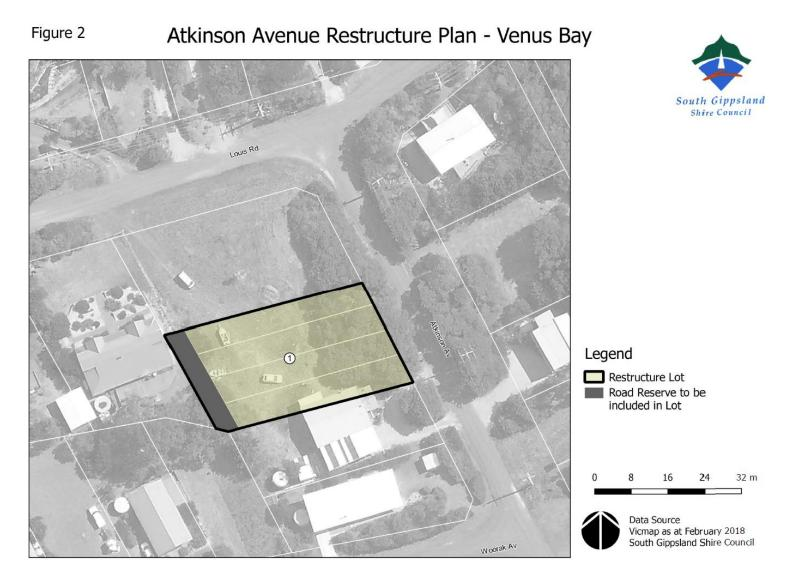
7.0 Restructure Plans Incorporated in the Restructure Overlay

Figure 1 – Juno Road Restructure Plan – Venus Bay



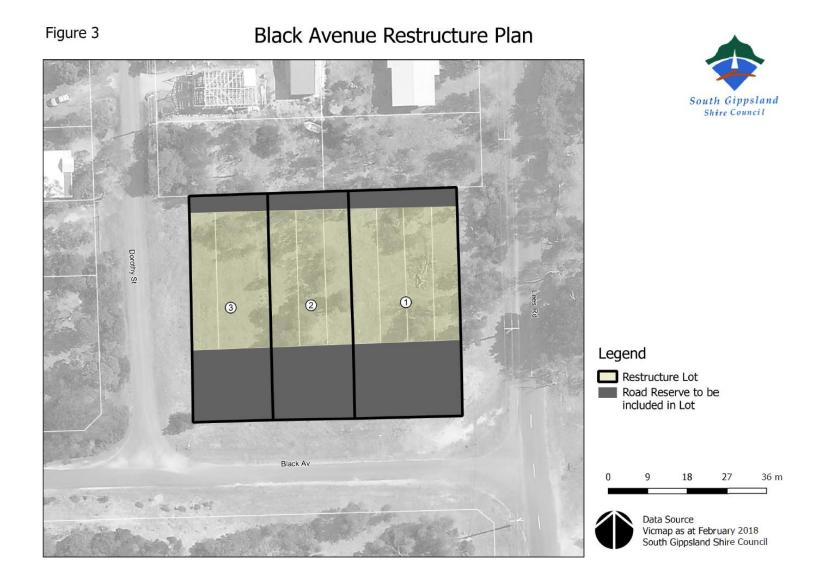
| Restructure Lot No. | Address (Note: Street numbers may change over time, please refer to the map to confirm the location) | Title Details | What is allowed/required? |
|------------------------|--|---|--|
| 1 | Contained within 26-42 Juno Road Part of 26A-42A Juno Road Road reserve | L330-333 LP52661 Parish of Tarwin L4 PS312565 Parish of Tarwin Part RD1 PS312565K Parish of Tarwin | The requirements for the Restructure Lot are found at Sections 5.1 and 5.2 of this document. |
| 2 | Contained within 26-42 Juno Road Part of 26A-42A Juno Road Road reserve | L334-336 LP52661 Parish of Tarwin L5 PS312565K Parish of Tarwin Part RD1 PS312565K Parish of Tarwin | The requirements for the Restructure Lot are found at Sections 5.1 and 5.2 of this document. |
| 3 | Contained within 26-42 Juno Road Part of 26A-42A Juno Road 44 Juno Road Road reserve | L337-339 LP52661 Parish of Tarwin L6 PS312565K Parish of Tarwin Part RD1 PS312565K Parish of Tarwin | The requirements for the Restructure Lot are found at Sections 5.1 and 5.2 of this document. |

Figure 2 – Atkinson Avenue Restructure Plan – Venus Bay



| Restructure Lot No. | Address (Note: Street numbers may change over time) | Title Details | What is allowed/required? |
|------------------------|---|--|--|
| 1 | 15 Atkinson Avenue 19 Atkinson Avenue | L836-839 LP54172 Parish of Tarwin L4 PS318675U Parish of Tarwin | The requirements for the Restructure Lot are found at Sections 5.1 and 5.2 of this document. |

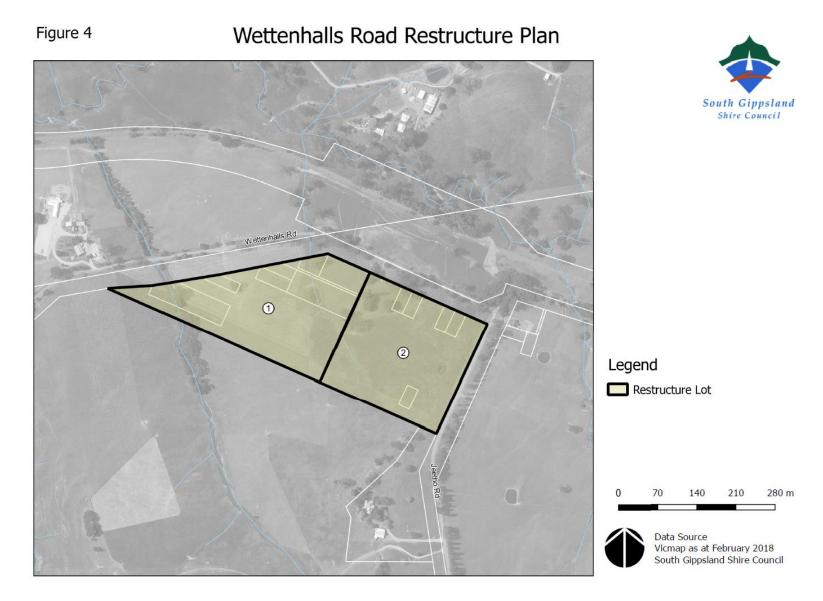
Figure 3 – Black Avenue Restructure Plan – Venus Bay



Restructure Plans for Old and Inappropriate Subdivisions in South Gippsland Shire August 2019

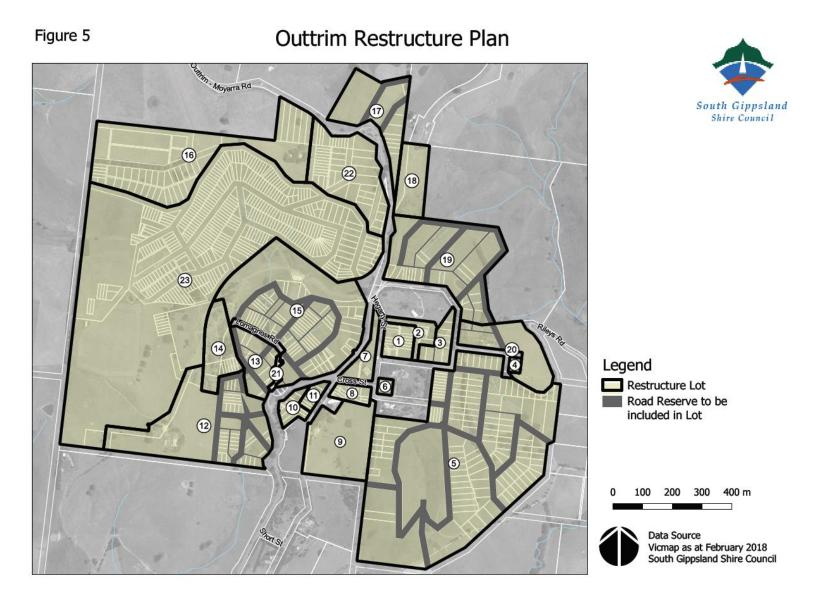
| Restructure Lot No. | Address (Note: Street numbers may change over time) | Title Details | What is allowed/required? |
|------------------------|---|---|--|
| 1 | 2-8 Black Avenue Road reserves | L730-733 LP56450 Parish of Tarwin Section of 2 Road reserves | The requirements for the Restructure Lot are found at Sections 5.1 and 5.2 of this document. |
| 2 | 10-14 Black Avenue Road reserves | L727-729 LP56450 Parish of Tarwin Section of 2 Road reserves | The requirements for the Restructure Lot are found at Sections 5.1 and 5.2 of this document. |
| 3 | 16-20 Black Avenue Road reserves | L724 LP56450 Parish of Tarwin PC356812L Parish of Tarwin Section of 2 Road reserves | The requirements for the Restructure Lot are found at Sections 5.1 and 5.2 of this document. |

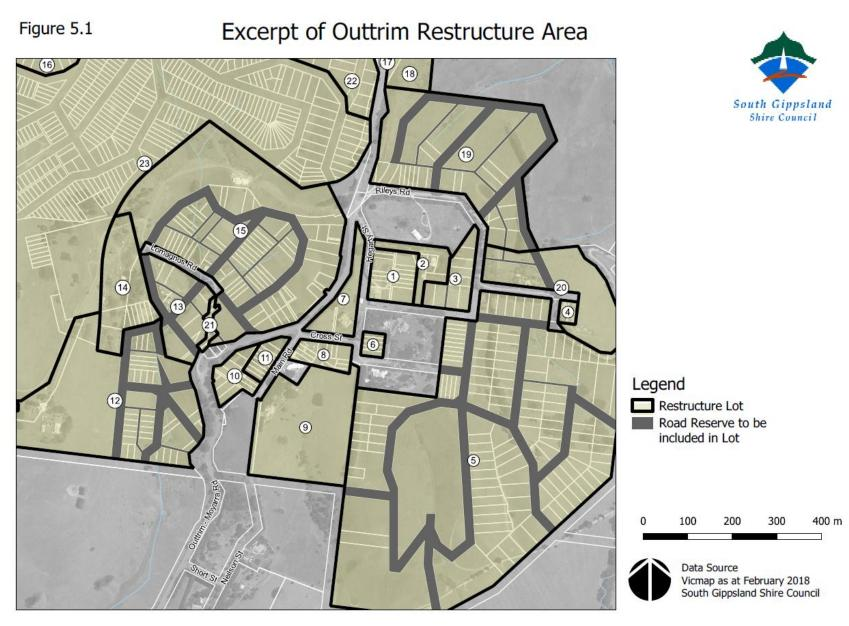
Figure 4 – Wettenhalls Road Restructure Plan – Jeetho



| Restructure Lot No. | Address (Note: Street numbers may change over time) | Title Details | What is allowed/required? |
|------------------------|---|--|--|
| 1 | 19 Wettenhalls Road (part) | Part of L1 TP959130 Parish of Jeetho West | The requirements for the Restructure Lot are found at Sections 5.1 and 5.2 of this document. |
| | | Lo2-4 TP959130 Parish of Jeetho West | |
| | | L1, 32, 33 and 70 LP1928 Parish of Jeetho West | |
| 2 | 19 Wettenhalls Road (part) | Part of L1 TP959130 Parish of Jeetho West | The requirements for the Restructure Lot are found at Sections 5.1 and 5.2 of this document. |
| | | L8-9, 12-13 and 130 LP1928 Parish of Jeetho West | |

Figure 5 – Outtrim Restructure Plan





| Restructure Lot No. | Address (Note: Street numbers may change over time) | Title Details | What is allowed/required? |
|------------------------|---|---|--|
| 1 | 15 Hegarty Street Hegarty Street | Lot 1 TP85290, Parish of Jumbunna East | The requirements for the Restructure Lot are found at Sections 5.1 and 5.2 of this document. |
| | Riley's Road Road reserves | Lots 1-4 TP103839, Parish of Jumbunna East | |
| | Rudu leselves | Lot 1 TP744931, Parish of Jumbunna East | |
| | | Lot 6 LP3830, Parish of Jumbunna East | |
| | | Lot 1 TP103618, Parish of Jumbunna East (this is a road reserve) | |
| | | Lot 1 TP936292, Parish of Jumbunna East | |
| | | Lot 1 TP938416, Parish of Jumbunna East | |
| | | Road Parcel 1 LP3830, Parish of Jumbunna East | |
| 2 | 11 Hegarty Street Road reserve | Lot 1 TP123386, Parish of Jumbunna East | The requirements for the Restructure Lot are found at Sections 5.1 and 5.2 of this document. |
| | | Lots 1-2 TP 341717, Parish of Jumbunna East | |
| | | Lot 2 TP190616, Parish of Jumbunna East | |
| | | Road Parcel 1, LP3830, Parish of Jumbunna East | |
| 3 | Contained within 30 Rileys Road Road reserve | Lots 3-11 TP190616F, Parish of Jumbunna East | The requirements for the Restructure Lot are found at Sections 5.1 and 5.2 of this document. |
| | | Unidentifiable road reserve | |
| 4 | 65 Rileys Road | L1 TP93529R, Parish of Jumbunna East | The requirements for the Restructure Lot are found at Sections 5.1 and 5.2 of this document. |

| | | L1 TP90341C, Parish of Jumbunna East | |
|---|---|--|--|
| С | 50 Rileys Road Contained within 174 Rileys Road Road reserves | Crown Allotment 65A, 65D, 65E, 65F, 65G, 65H TP893225, Parish of Jumbunna East | The requirements for the Restructure Lot are found at Sections 5.1 and 5.2 of this document. |
| | Road reserves | Lots 26 S2, 27 S2, 35 S2, 40 S2, 41 S2 S2 LP3960, Parish of Jumbunna East | |
| | | Lot 4 S3 LP3960, Parish of Jumbunna East | |
| | | Part of road reserve | |
| | | Lot 1-2 TP520244, Parish of Jumbunna East | |
| | | Lots 1-2 TP574724, Parish of Jumbunna East | |
| | | Lot 1-2 TP839035, Parish of Jumbunna East | |
| | | Lots 8-129 TP865790, Parish of Jumbunna East | |
| | | Lot 9 TP825802, Parish of Jumbunna East | |
| | | 2 unidentifiable road reserves | |
| 6 | 1 Beard Street | Lots 6-10 S1 LP3960, Parish of Jumbunna East | The requirements for the Restructure Lot are found at Sections 5.1 and 5.2 of this document. |
| 7 | 9 Cross Street | PC362177B, Parish of Jumbunna East | The requirements for the Restructure Lot are found |
| | Road reserve | Lot 1 TP20968A, Parish of Jumbunna East (road reserve) | at Sections 5.1 and 5.2 of this document. |
| 8 | 1 Main Road Main Road | Lot 1 TP120037, Parish of Jumbunna East | The requirements for the Restructure Lot are found at Sections 5.1 and 5.2 of this document. |
| | 10 Cross Street | Lots 1-5 TP140599, Parish of Jumbunna East | |
| | | Lot 1 TP140598, Parish of Jumbunna East | |

| 9 | 17 Main Road | Lots 1-2 TP142493, Parish of Jumbunna East Lots 1-2 TP142341, Parish of Jumbunna East Lots 1-2 SG LP3898, Parish of Jumbunna East CP168763, Parish of Jumbunna East | The requirements for the Restructure Lot are found |
|----|--------------------------------------|--|---|
| | Outtrim-Moyarra Road Road reserve | Lot 2 TP829106Y, Parish of Jumbunna East (road reseve) | at Sections 5.1 and 5.2 of this document. |
| 10 | 12 Main Road Road reserve | Lot 1 TP521134, Parish of Jumbunna East Lot 1 TP522322, Parish of Jumbunna East Lot 1 TP521000, Parish of Jumbunna East Lots 1-7 TP550407, Parish of Jumbunna East Lot 16 SF LP3898, Parish of Jumbunna East Lot 1 TP4998, Parish of Jumbunna East (road reserve) | The requirements for the Restructure Lot are found at Sections 5.1 and 5.2 of this document. |
| 11 | 10 Main Road | Lots 1-9 TP579223, Parish of Jumbunna East | The requirements for the Restructure Lot are found at Sections 5.1 and 5.2 of this document. |
| 12 | 100 Lomangos Road Road reserves | CP158501, Parish of Jumbunna East (road reserve) L1 TP208528K, Parish of Jumbunna East Lot C LP4027, Parish of Jumbunna East Lots 1- 5 TP956285K, Parish of Jumbunna East | The requirements for the Restructure Lot are found at Sections 5.1 and 5.2 of this document. |

| 13 | 41 Lomangos Road and road reserves | Lots 1-22 TP87893D, Parish of Jumbunna East Lots 8-20 SH LP3936, Parish of Jumbunna East Road reserves (Part) Lot 1 TP821752, Parish of | The requirements for the Restructure Lot are found |
|----|--|--|---|
| | | Jumbunna East Lot 1 TP213026G, Parish of Jumbunna East Road reserves | at Sections 5.1 and 5.2 of this document. |
| 14 | 43 Lomangos Road | Lot 1 TP582184, Parish of Jumbunna East Part of Lot 1 TP449730, Parish of Jumbunna East Lot 1 TP617515, Parish of Jumbunna East Lots 1-8 TP337392, Parish of Jumbunna East | The requirements for the Restructure Lot are found at Sections 5.1 and 5.2 of this document. |
| 15 | 42 Lomagnos Road Lomagnos Road Road reserves | Part of Lot 1 TP449730, Parish of Jumbunna East Lot 1 TP84904, Parish of Jumbunna East Lot 1, 7, 8, 17, 55, 56, TP201126 Part of Lot 1 TP821752, Parish of Jumbunna East Lot 1 TP591554, Parish of Jumbunna East Lots 2-6 10-16 18-54 TP201126, Parish of Jumbunna East Lots 12 Section C and 28 Section D LP3898, Parish of Jumbunna East Part of Lot 1 TP84904S, Parish of Jumbunna East | The requirements for the Restructure Lot are found at Sections 5.1 and 5.2 of this document. |

| | | Road reserve | |
|----|---|--|---|
| 16 | 100 Outtrim-Moyarra Road Road reserves | Lots 17-18, 41-46 TP877627, Parish of Jumbunna East | The requirements for the Restructure Lot are found at Sections 5.1 and 5.2 of this document. |
| | | Lot 1 TP572503, Parish of Jumbunna East | |
| | | Lot 1 TP220069, Parish of Jumbunna East | |
| | | Lots 3-37 TP867153, Parish of Jumbunna East | |
| | | Road reserves | |
| 17 | 135 Outtrim-Moyarra Road Road reserves | Lots 20-27 and 40 TP877627W, Parish of Jumbunna East | The requirements for the Restructure Lot are found at Sections 5.1 and 5.2 of this document. |
| | | Lot 1 TP122969E, Parish of Jumbunna East | Prior to approval of a dwelling on this Restructure Lot, in addition to consolidation or subdivision of |
| | | Lot 1 TP437095L, Parish of Jumbunna East | titles, an easement of way or appropriate alternative must be provided so as to allow for legal access to Lot 1 on Title Plan 164640. |
| | | Road reserves | |
| 18 | 165 Outtrim-Moyarra Road | Lot 2 TP437095L, Parish of Jumbunna East | The requirements for the Restructure Lot are foun at Sections 5.1 and 5.3 of this document. |
| | | Lot 1 TP164642, Parish of Jumbunna East | |
| 19 | 25 Rileys Road and road reserve | Lot 1 TP334262, Parish of Jumbunna East | The requirements for the Restructure Lot are found at Sections 5.1 and 5.2 of this document. |
| | | Part of lot 1 TP593767, Parish of Jumbunna East | |
| | | Lot 2 TP593767, Parish of Jumbunna East | |
| | | Lot 1 TP822774, Parish of Jumbunna East | |
| | | Lot 5 SB LP3981, Parish of Jumbunna East | |

| | | Lots 6 SB, 12 SB and 15 SB LP3830 | |
|----|----------------------------------|---|---|
| | | Lot 1 TP86914, Parish of Jumbunna East | |
| | | Lot 1 TP87338, Parish of Jumbunna East | |
| | | Lot 1 TP87027, Parish of Jumbunna East | |
| | | Part of Lot 2 PS323082, Parish of Jumbunna East | |
| | | Lots 1-8 TP825802, Parish of Jumbunna East | |
| | | Lots 1-2 TP95234, Parish of Jumbunna East | |
| | | Lots 1-2 TP593767, Parish of Jumbunna East | |
| | | Road reserve | |
| 20 | 55 Rileys Road and road reserves | PC352403, Parish of Jumbunna East Road reserve | The requirements for the Restructure Lot are found at Sections 5.1 and 5.2 of this document. |
| 21 | Lomangos Road and road reserves | Lots 1-2 TP938108, Parish of Jumbunna East | The requirements for the Restructure Lot are found at Sections 5.1 and 5.3 of this document. |
| | | Part of Lot 1 TP821752 (2 portions of this lot are included in the area), Parish of Jumbunna East | Prior to approval of the Restructure Lot, further strategic work must be undertaken to investigate the potential of a Public Acquisition Overlay. |
| | | Lot 1 TP429981, Parish of Jumbunna East | |
| | | Lots 1-4 TP943147, Parish of Jumbunna East | |
| | | Lot 1 TP942197, Parish of Jumbunna East | |

| | | Lot 1 TP873183, Parish of Jumbunna East | |
|----|---------------------------------------|---|--|
| | | Road reserve | |
| 22 | Outtrim-Moyarra Road Road reserves | Lot 1 TP903393, Parish of Jumbunna East | The requirements for the Restructure Lot are found at Sections 5.1 and 5.2 of this document. |
| | | Lot 1- 5 TP 562230, Parish of Jumbunna East | |
| | | Lot 17 SA to 23 SA, 25 SA, 26 SA LP3898, Parish of Jumbunna East | |
| | | Lot 1-16, 19, 28-39 TP877627, Parish of Jumbunna East | |
| 23 | 60 Lomangos Road | Lots 42SA, 43SA, 44SA LP3898, Parish of Jumbunna East | The requirements for the Restructure Lot are found at Sections 5.1 and 5.2 of this document. |
| | | Lots 31SK, 32SK, 33SK, 34SK, 35SK, 46SK, 47SK LP3898, Parish of Jumbunna East | |
| | | Lot 63SA LP4008, Parish of Jumbunna East | |
| | | Lot 48SU LP4008, Parish of Jumbunna East | |
| | | Lot 2SR LP4010, Parish of Jumbunna East | |
| | | CP1548499, Parish of Jumbunna East | |
| | | CP158500, Parish of Jumbunna East | |
| | | 51SS to 57SS LP4009, Parish of Jumbunna East | |
| | | Lots 23SN, 24SN and 25SN LP4004, Parish of Jumbunna East | |
| | | Lot 1 TP3500, Parish of Jumbunna East | |
| | | Lot 1 TP97081, Parish of Jumbunna East | |

| ~ T | |
|-----|--|
| | Lot 1 TP97082, Parish of Jumbunna East |
| | Lot 1 TP97083, Parish of Jumbunna East |
| | Lot 1 TP97084, Parish of Jumbunna East |
| | Lot 1 TP98236, Parish of Jumbunna East |
| | Lot 1 TP98237, Parish of Jumbunna East |
| | Lot 1 TP98880, Parish of Jumbunna East |
| | Lot 1 TP98881, Parish of Jumbunna East |
| | Lot 1 TP98882, Parish of Jumbunna East |
| | Lot 1 TP98883, Parish of Jumbunna East |
| | Lot 1 TP98884, Parish of Jumbunna East |
| | Lot 1 TP98885, Parish of Jumbunna East |
| | Lot 1 TP105404, Parish of Jumbunna East |
| | Lot 1 TP105405, Parish of Jumbunna East |
| | Lot 1 TP118020, Parish of Jumbunna East |
| | Lot 1 TP118090, Parish of Jumbunna East |
| | Lot 1 TP135264, Parish of Jumbunna East |
| | Road reserves |

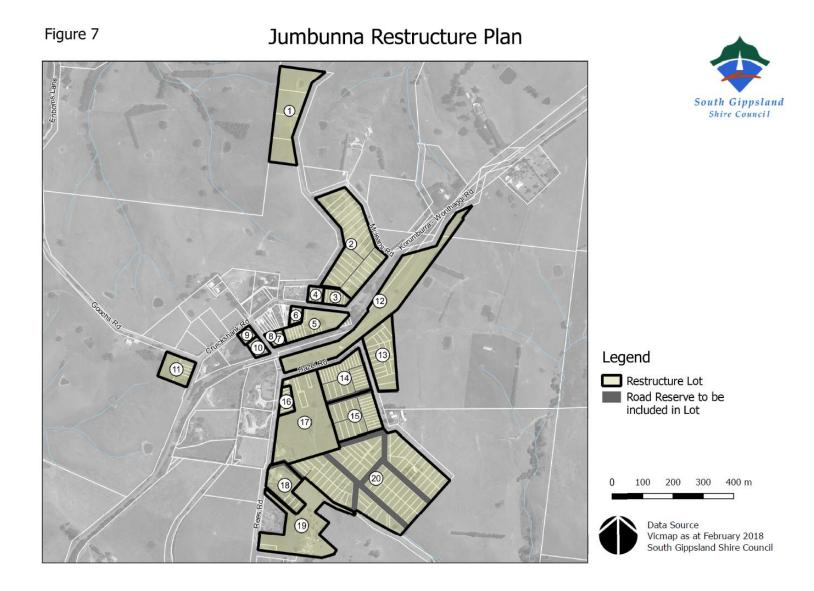
| Lot 1 TP135263, Parish of Jumbunna East | |
|---|--|
| Lot 1 TP150037, Parish of Jumbunna East | |
| Lot 1 TP850244, Parish of Jumbunna East | |
| Lot 1 TP866372, Parish of Jumbunna East | |
| Lot 1 TP866384, Parish of Jumbunna East | |
| Lot 38 TP867153, Parish of Jumbunna East | |
| Lot 1 TP903393, Parish of Jumbunna East | |

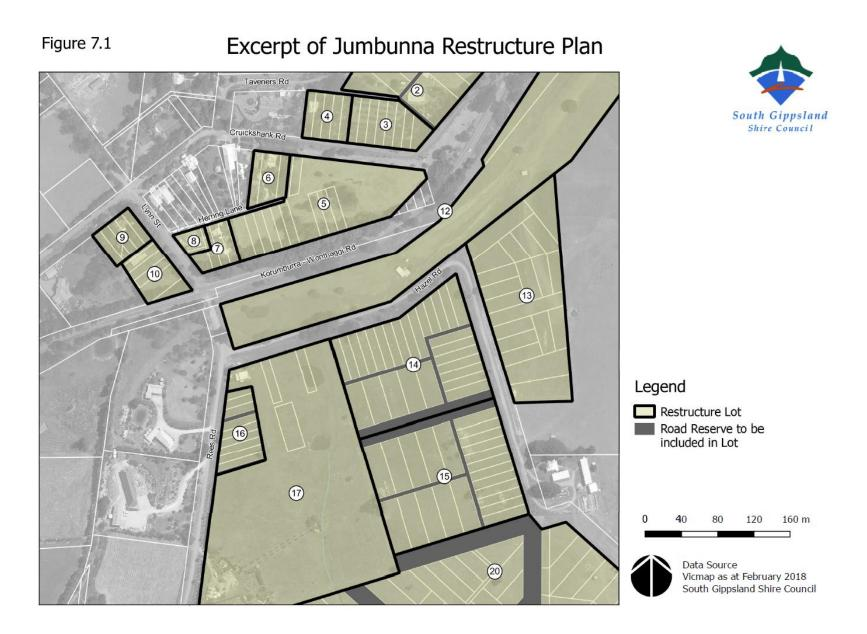
Figure 6 – Korumburra-Bena Road Restructure Plan – Whitelaw



| Restructure Lot No. | Address (Note: Street numbers may change over time) | Title Details | What is allowed/required? |
|------------------------|---|---|--|
| 1 | 105 Korumburra-Bena Road and road reserves | Lots 1SA-16SA LP2630, Parish of Jeetho | The requirements for the Restructure Lot are found at Sections 5.1 and 5.2 of this document. |
| | | Lots 1SB to 5SB and 29SB LP2630, Parish of Jeetho | |
| | | Lots 1-3 TP114932, Parish of Jeetho | |
| | | Road reserves | |
| 2 | 115 Korumburra-Bena Road and road reserve | CP172581, Parish of Jeetho Lots 6SB and 28SB LP2630, Parish of Jeetho | The requirements for the Restructure Lot are found at Sections 5.1 and 5.2 of this document. |
| | | Road reserves | |

Figure 7 – Jumbunna Restructure Plan





| Restructure Lot No. | Address (Note: Street numbers may change over time) | Title Details | What is allowed/required? |
|------------------------|---|--|--|
| 1 | Mcleans Road | Lot 1 TP175904, Parish of Jumbunna East | The requirements for the Restructure Lot are found at Sections 5.1 and 5.2 of this document. |
| | | Lot 1 TP175905, Parish of Jumbunna East | |
| | | Lot 1 TP175906, Parish of Jumbunna East | |
| | | Lot 1 TP175907, Parish of Jumbunna East | |
| 2 | 18 Taveners Road (part) and road reserves | Lot 1 TP175917, Parish of Jumbunna East | The requirements for the Restructure Lot are found at Sections 5.1 and 5.2 of this document. |
| | | Lot 1 TP175918, Parish of Jumbunna East | |
| | | Lot 1 TP175919, Parish of Jumbunna East | |
| | | Lot 1 TP175920, Parish of Jumbunna East | |
| | | Lot 1 TP175921, Parish of Jumbunna East | |
| | | Lot 1 TP175922, Parish of Jumbunna East | |
| | | Lot 1 TP175923, Parish of Jumbunna East | |
| | | Lot 1 TP175924, Parish of Jumbunna East | |
| | | Lot 1 TP175925, Parish of Jumbunna East | |
| | | Lot 1 TP175926, Parish of Jumbunna East | |
| | | Lot 1 TP175927, Parish of Jumbunna East | |

| | | Lot 1 TP175928, Parish of Jumbunna East | |
|---|---|---|--|
| | | Lot 1 TP175929, Parish of Jumbunna East | |
| | | Lot 1 TP175930, Parish of Jumbunna East | |
| | | Lot 1 TP175931, Parish of Jumbunna East | |
| | | Lot 1 TP175932, Parish of Jumbunna East | |
| | | Lot 1 TP674189, Parish of Jumbunna East | |
| | | Lot 1 TP674190, Parish of Jumbunna East | |
| | | Lot 1 TP674191, Parish of Jumbunna East | |
| | | Lot 1 TP674192, Parish of Jumbunna East | |
| | | Lot 1 TP674193, Parish of Jumbunna East | |
| | | Lot 1 TP674194, Parish of Jumbunna East | |
| | | Lot 1 TP674195, Parish of Jumbunna East | |
| | | Lot 1 TP674196, Parish of Jumbunna East | |
| | | Lot 26SB LP3882, Parish of Jumbunna East | |
| | | PC351432Y, Parish of Jumbunna East | |
| | | Road reserves | |
| 3 | 18 Taveners Road (part) and road reserves | Lot 21SB LP3882, Parish of Jumbunna East | The requirements for the Restructure Lot are found at Sections 5.1 and 5.2 of this document. |

| | | Lot 1 TP175910, Parish of Jumbunna East Lot 1 TP175911, Parish of Jumbunna East Lot 1 TP175912, Parish of Jumbunna | |
|---|-------------------------------------|--|--|
| | | East Lot 1 TP175913, Parish of Jumbunna East | |
| | | Lot 1 TP175914, Parish of Jumbunna East | |
| | | Lot 1 TP175915, Parish of Jumbunna East | |
| | | Lot 1 TP175916, Parish of Jumbunna East | |
| 4 | 30 Cruickshank Road | Lots 9-11SB LP3882, Parish of Jumbunna East Lot 1 TP175908, Parish of Jumbunna | The requirements for the Restructure Lot are found at Sections 5.1 and 5.2 of this document. |
| | | East Lot 1 TP178909, Parish of Jumbunna East | |
| 5 | 628 Korumburra-Wonthaggi Road | Lot 1 and 4 TP20904, Parish of Jumbunna East Lots 11-13, 16-20 and 46 SD LP3684, Parish of Jumbunna East | The requirements for the Restructure Lot are found at Sections 5.1 and 5.2 of this document. |
| 6 | 37 Cruickshank Road Road reserve | Lots 42 and 45 SD LP3684, Parish of Jumbunna East PC 364197J, Parish of Jumbunna East | The requirements for the Restructure Lot are found at Sections 5.1 and 5.2 of this document. |
| 7 | 12 Herring Lane | Road reserve Lot 23 LP3684 SD, Parish of Jumbunna East Lots 1-2 TP674242A, Parish of Jumbunna East | The requirements for the Restructure Lot are found at Sections 5.1 and 5.2 of this document. |

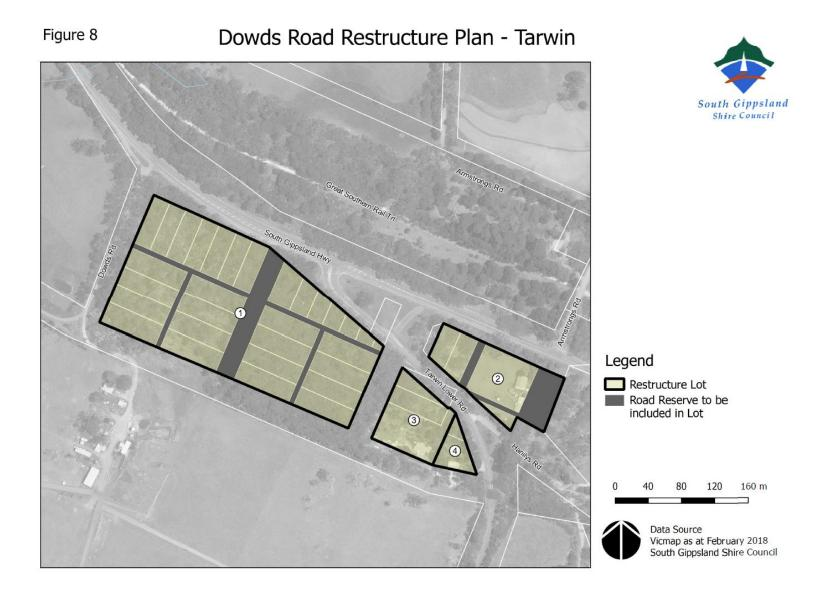
| | | Lot 1 TP674257L, Parish of Jumbunna East Lot 1 TP910278Q, Parish of Jumbunna East | |
|----|----------------------|--|--|
| 8 | 6 Herring Lane | Lots 1-3 TP829539Q, Parish of Jumbunna East | The requirements for the Restructure Lot are found at Sections 5.1 and 5.2 of this document. |
| 9 | 57 Cruickshank Road | L20 LP3683, Parish of Jumbunna East BB | The requirements for the Restructure Lot are found at Sections 5.1 and 5.2 of this document. |
| | | Lot 21 LP3683, Parish of Jumbunna East BB | |
| | | Lot 22 LP3683, Parish of Jumbunna East BB | |
| | | Lot 1-2 TP347176M, Parish of Jumbunna East | |
| | | Lot 18 LP3683, Parish of Jumbunna East BB | |
| 10 | 5 Lynn Street | Lot 1, Lot 4-6 LP3684, Parish of Jumbunna East BC | The requirements for the Restructure Lot are found at Sections 5.1 and 5.2 of this document. |
| | | Lot 5 TP20904D, Parish of Jumbunna East | |
| 11 | 12 Goochs Road | Lot 1 PS300932, Parish of Jumbunna East | The requirements for the Restructure Lot are found at Sections 5.1 and 5.2 of this document. |
| | | Lot 1 TP82139, Parish of Jumbunna East | |
| | | Lot 34-36 LP4404, Parish of Jumbunna East | |
| | | Lot 35 LP4404, Parish of Jumbunna East | |
| | | Lot 1 TP708064, Parish of Jumbunna East | |
| 12 | 19 Hazel Road (part) | Lot 1 TP434892, Parish of Jumbunna East | The requirements for the Restructure Lot are found at Sections 5.1 and 5.2 of this document. |

| | | Lot 10 TP20904, Parish of Jumbunna East Lot 1 TP512724, Parish of Jumbunna East | |
|----|---------------------------------|--|---|
| 13 | 19 Hazel Road (part) | Lots 1-18 LP4502, Parish of Jumbunna East Lots 10-12 TP20904, Parish of Jumbunna East | The requirements for the Restructure Lot are found at Sections 5.1 and 5.2 of this document. |
| 14 | 51 Hazel Road and road reserves | Lot 1 TP923212, Parish of Jumbunna East Lots 1-8, 10 and 13-27 LP3684, Parish of Jumbunna East Road reserves | The requirements for the Restructure Lot are found at Sections 5.1 and 5.2 of this document. |
| 15 | Hazel Road and road reserves | Lots 1—14, 16-18 and 21 SJ LP3684, Parish of Jumbunna East Lot 1 TP923212, Parish of Jumbunna East Road reserves | The requirements for the Restructure Lot are found at Sections 5.1 and 5.2 of this document. |
| 16 | 15 Rees Road | Lot 1 TP850313, Parish of Jumbunna East Lot 1 TP850315, Parish of Jumbunna East Lot 1 TP850319, Parish of Jumbunna East Lot 1-2 TP850322, Parish of Jumbunna East Lot 1 TP850356, Parish of Jumbunna East Lot 1 TP850357, Parish of Jumbunna East Lot 1 TP902616, Parish of Jumbunna East | The requirements for the Restructure Lot are found at Sections 5.1 and 5.2 of this document. |

| | | Lot 1 TP902617, Parish of Jumbunna East Road reserves | |
|----|---------------------------------|--|---|
| 17 | 27 Rees Road and road reserve | Lot 2, 6 and 15 LP3684, Parish of Jumbunna East BF Lot 9 TP20904D, Parish of Jumbunna East Road reserve | The requirements for the Restructure Lot are found at Sections 5.1 and 5.2 of this document. |
| 18 | 41 Rees Road Road reserve | Lot 13 and 14 TP20904D, Parish of Jumbunna East Lot 66-68 LP3893, Parish of Jumbunna East BL Road reserve | The requirements for the Restructure Lot are found at Sections 5.1 and 5.2 of this document. |
| 19 | 43 Rees Road | Lot 1 TP11305D, Parish of Jumbunna East Lot 15 LP3893 SM, Parish of Jumbunna East | The requirements for the Restructure Lot are found at Sections 5.1 and 5.2 of this document. |
| 20 | 44 Hazel Road and road reserves | Lot 3SK – 19SK LP3893, Parish of Jumbunna East Lot 22SK LP3893, Parish of Jumbunna East Lot 22ASK LP3893, Parish of Jumbunna East Lot 22BSK LP3893, Parish of Jumbunna East Lot 23SK LP3893, Parish of Jumbunna East Lot 23ASK LP3893, Parish of Jumbunna East Lot 24SK LP3893, Parish of Jumbunna East | The requirements for the Restructure Lot are found at Sections 5.1 and 5.2 of this document. |

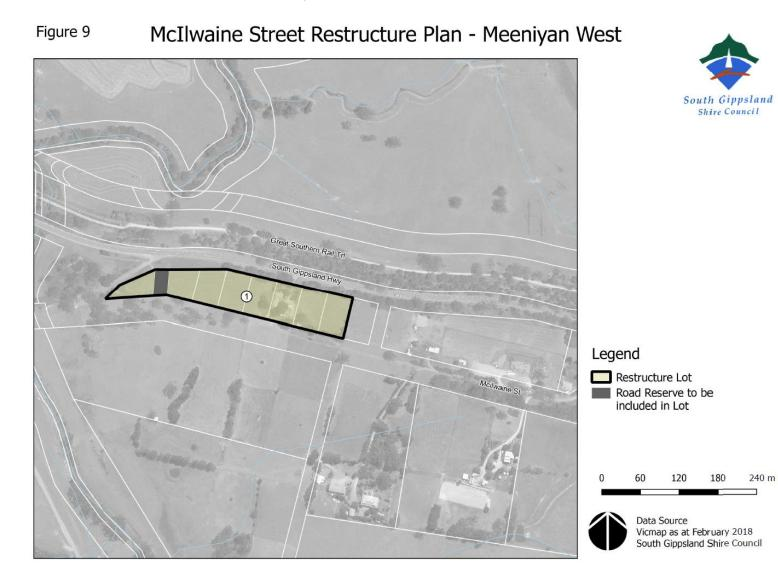
| | | Lot 26SK LP3893, Parish of Jumbunna East | |
|----|--|---|--|
| | | Lot 27SK LP3893, Parish of Jumbunna East | |
| | | Lot 33SK-39SK LP3893, Parish of Jumbunna East | |
| | | Lot 43SK - 50SK LP3893, Parish of Jumbunna East | |
| | | Lot 1ASL LP3893, Parish of Jumbunna East | |
| | | Lot 2SL–27SL LP3893, Parish of Jumbunna East | |
| | | Lot 28SK - 32SK LP4499, Parish of Jumbunna East | |
| | | Lot 30ASK LP4499, Parish of Jumbunna East | |
| | | Lot 40SK LP4499, Parish of Jumbunna East | |
| | | Lot 41SK LP4499, Parish of Jumbunna East | |
| | | Lot 42SK LP4499, Parish of Jumbunna East | |
| | | Lot 41ASK LP4499, Parish of Jumbunna East | |
| | | Lot 3 TP674479, Parish of Jumbunna East | |
| | | Lots 1-5 TP923212, Parish of Jumbunna East | |
| | | Road reserves | |
| 21 | Lot consolidated in accordance with Restruct | ure Plan | |
| 22 | Lot consolidated in accordance with Restruct | ure Plan | |

Figure 8 – Dowds Road Restructure Plan – Tarwin



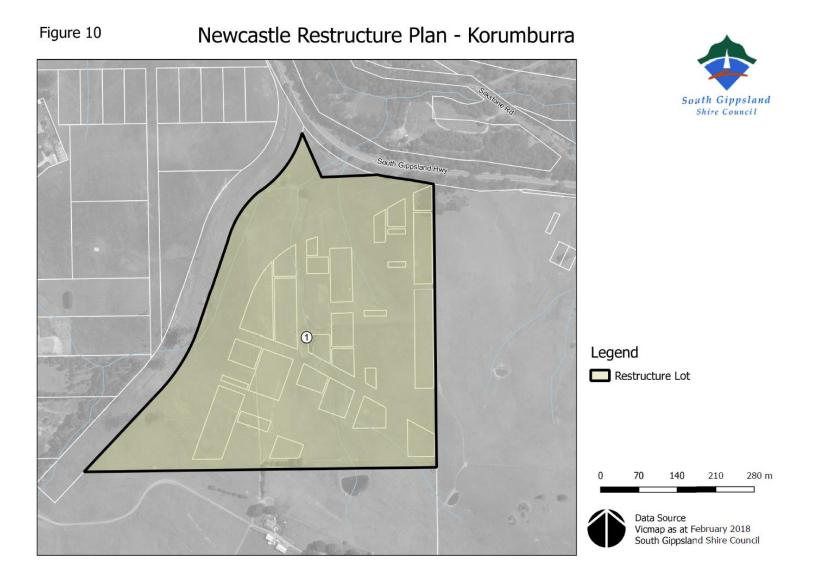
| Restructure Lot No. | Address (Note: Street numbers may change over time) | Title Details | What is allowed/required? |
|------------------------|--|---|---|
| 1 | 10 Tarwin Lower Road and 3 Dowds Road and road reserves | Lot 1 TP131285L, Parish of Nerrena Lot 1 TP131286J, Parish of Nerrena Lot 1 TP131287G, Parish of Nerrena Lots 1S1 – 4S1 PP5769, Township of Tarwin 6S1 - 15S1 PP5769, Township of Tarwin Lots 1S2 – 4S2 PP5769, Township of Tarwin Lota 8S2 – 15S2 PP5769, Township of Tarwin Lot 2002 PP5769, Township of Tarwin Road reserves | The requirements for the Restructure Lot are found at Sections 5.1 and 5.3 of this document. |
| 2 | 5 Hanilys Road Tarwin Lower Road Road reserve | PC362418F, Parish of Nerrena Lots 1 and 2 TP922452, Parish of Nerrena Lot 1 TP131240, Parish of Nerrena Road reserves | The requirements for the Restructure Lot are found at Sections 5.1 and 5.2 of this document. |
| 3 | 20 Tarwin Lower Road | PC107928, Parish of Nerrena CA 9 S3, Parish of Nerrena Lot 1 TP838954B, Parish of Nerrena | The requirements for the Restructure Lot are found at Sections 5.1 and 5.2 of this document. |
| 4 | 32 Tarwin Lower Road | Lot 1 TP162793Q, Parish of Nerrena Lot 1 TP159759J, Parish of Nerrena | The requirements for the Restructure Lot are found at Sections 5.1 and 5.2 of this document. |

Figure 9 – McIlwaine Street Restructure Plan – Meeniyan West



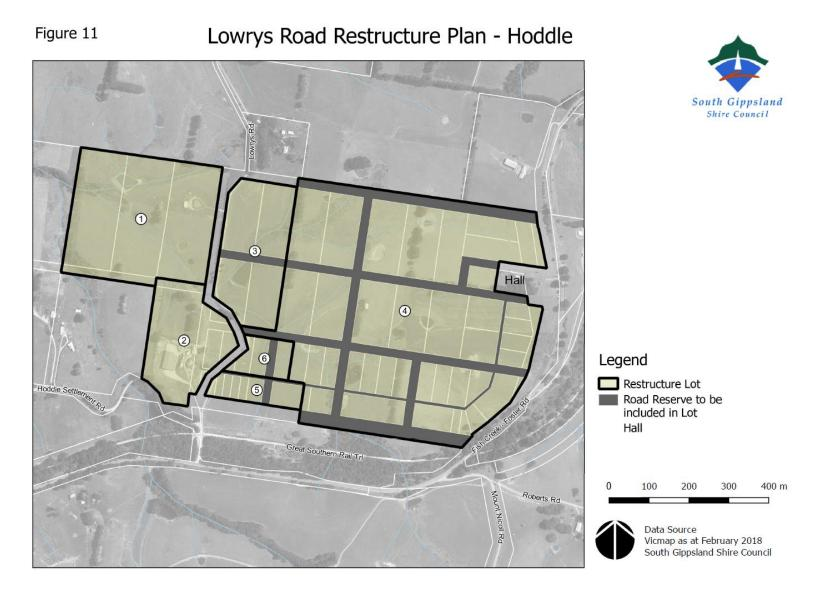
| Restructure Lot No. | Address (Note: Street numbers may change over time) | Title Details | What is allowed/required? |
|------------------------|--|--|--|
| 1 | 1500 South Gippsland Highway and road reserve | Lot 1 TP240902E, Parish of Nerrena CAs 2-8 S9 PP5513, Parish of Nerrena Road reserve | The requirements for the Restructure Lot are found at Sections 5.1 and 5.2 of this document. |
| 2 | Lot consolidated in accordance with Restructure Plan | | |

Figure 10 – Newcastle Restructure Plan – Korumburra



| Restructure Lot No. | Address (Note: Street numbers may change over time) | Title Details | What is allowed/required? |
|------------------------|---|--|---|
| 1 | 8530 South Gippsland Highway | Lot 1 TP841003Q, Parish of Korumburra Lot 1 TP110277D, Parish of Korumburra | The requirements for the Restructure Lot are found at Sections 5.1 and 5.2 of this document. Prior to approval of a dwelling on this Restructure Lot, in addition to consolidation of titles, an easement of way or appropriate alternative must be provided so as to allow for legal access to the lot |

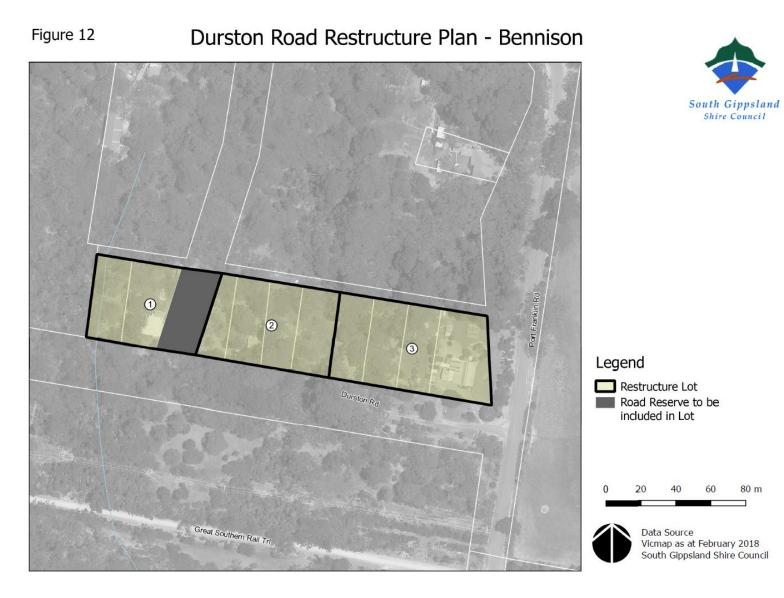
Figure 11 – Lowrys Road Restructure Plan – Hoddle



| Restructure Lot No. | Address (Note: Street numbers may change over time) | Title Details | What is allowed/required? |
|------------------------|---|--|--|
| 1 | 71 Lowrys Road | Lot 1 TP687604, Parish of Doomburrim | The requirements for the Restructure Lot are found at Sections 5.1 and 5.2 of this document. |
| | | Lots 7-9 S1, Township of Hoddle | |
| 2 | 15 Lowrys Road Road reserves | Lots 1-2 TP836058, Parish of Doomburrim (road reserve) | The requirements for the Restructure Lot are found at Sections 5.1 and 5.2 of this document. |
| | | Lot 1 TP836342, Parish of Doomburrim | |
| | | Lots 1-5 TP942832, Parish of Doomburrim | |
| 3 | 70 Lowrys Road | Lot 1 TP321635, Parish of Doomburrim | The requirements for the Restructure Lot are found at Sections 5.1 and 5.2 of this document. |
| | | Lot 1 TP908620, Parish of Doomburrim | |
| | | Lot 2 S3 PP5382, Township of Hoddle | |
| | | Lot 2 S6 PP5382, Township of Hoddle | |
| | | Road reserve | |
| 4 | 10 Lowrys Road Road reserve | Lots 3-4 S3 PP5382, Township of Hoddle | The requirements for the Restructure Lot are found at Sections 5.1 and 5.2 of this document. |
| | | Lots 1-5 S4 PP5382, Township of Hoddle | |
| | | Lot 6A S4 PP5382, Township of Hoddle | |
| | | Lots 3-8 S5 PP5382, Township of Hoddle | |
| | | Lots 3-4 S6 PP5382, Township of Hoddle | |

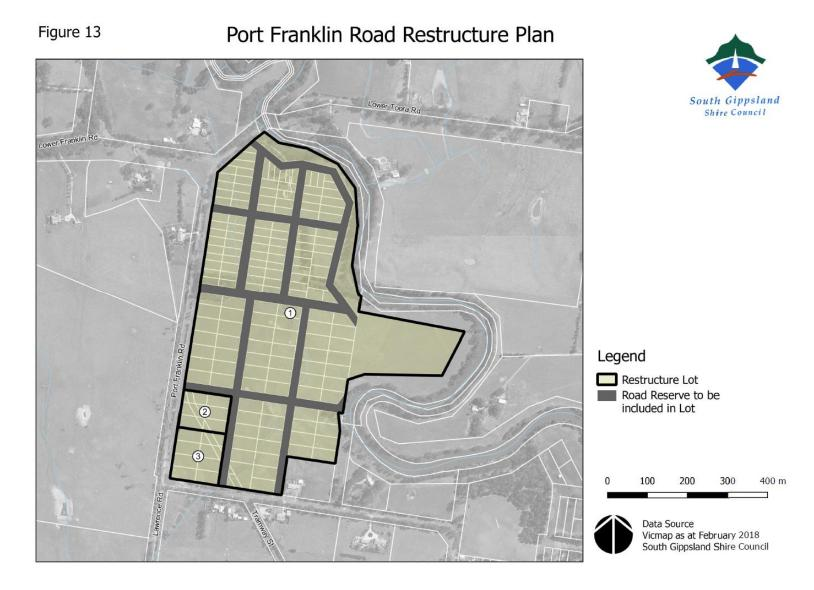
| | | Lots 2-5 S8 PP5382, Township of Hoddle Lot 5 S9 PP5382, Township of Hoddle Lots 1-14 S10 PP5382, Township of Hoddle Lots 1-12 TP942834, Parish of | |
|---|--------------------------------|---|--|
| | | Doomburrim Lot 1 TP861000, Parish of Doomburrim | |
| | | Lot 1 TP672738, Parish of Doomburrim | |
| | | Road reserve | |
| 5 | 20 Lowrys Road Road reserve | Lot 9 S8 PP5382, Township of Hoddle | The requirements for the Restructure Lot are found at Sections 5.1 and 5.2 of this document. |
| | | Lots 5 and 7-9 S7 PP5382, Township of Hoddle | |
| | | Road reserves | |
| | | Lots 4-6 TP942834, Parish of Doomburrim | |
| | | Road reserve | |
| 6 | 24 Lowrys Road | Lots 1-3 TP942834, Parish of | The requirements for the Restructure Lot are found at |
| | Road reserve | Doomburrim | Sections 5.1 and 5.2 of this document. |
| | | Lot 1 S8 PP5382, Township of Hoddle | |
| | | Road reserve | |

Figure 12 – Durston Road Restructure Plan – Bennison



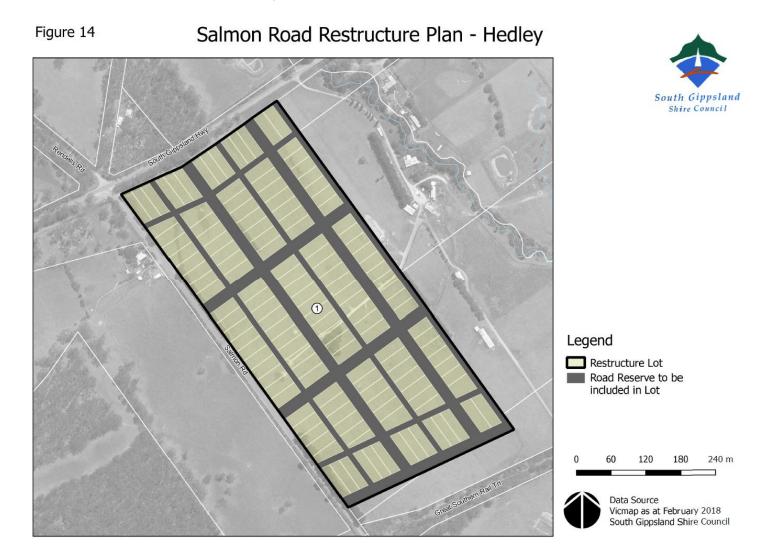
| Restructure Lot No. | Address (Note: Street numbers may change over time) | Title Details | What is allowed/required? |
|------------------------|---|---|--|
| 1 | 18 Durston Road and road reserve | Lots 7-8 PP5072, Township of Bennison Road reserve | The requirements for the Restructure Lot are found at Sections 5.1 and 5.2 of this document. |
| 2 | 16 Durston Road | Lots 9-12 PP5072, Township of Bennison | The requirements for the Restructure Lot are found at Sections 5.1 and 5.2 of this document. |
| 3 | 2 Durston Road | Lots 13-16 PP5072, Township of Bennison | The requirements for the Restructure Lot are found at Sections 5.1 and 5.2 of this document. |

Figure 13 – Port Franklin Road Restructure Plan – Port Franklin



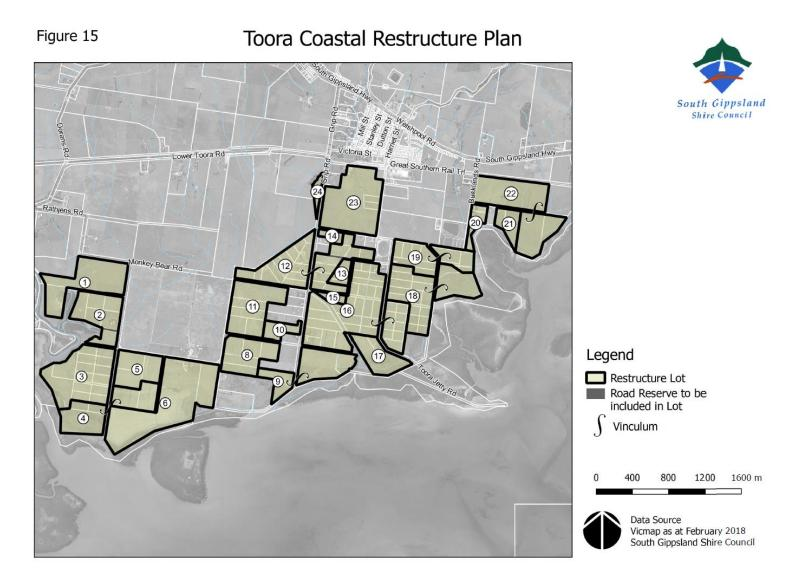
| Restructure Lot No. | Address (Note: Street numbers may change over time) | Title Details | What is allowed/required? |
|------------------------|---|--|--|
| 1 | 465 Lower Toora Road and road reserves | Lots 1-76, 88-107, 122-147, 150-156, 164-170 and LRD LP2186, Parish of Wonga Wonga South | The requirements for the Restructure Lot are found at Sections 5.1 and 5.2 of this document. |
| | | Lot 1ASA PP3863, Parish of Wonga Wonga South | |
| | | Lot 1-11 TP144838, Parish of Wonga Wonga South | |
| | | Lot 1-8 TP211296, Parish of Wonga Wonga South | |
| | | Lot 1 TP896710D, Parish of Wonga Wonga South | |
| | | Lots 1-2 TP896700G, Parish of Wonga Wonga South | |
| | | Lots 1 and 2 TP144483J, Parish of Wonga Wonga South | |
| | | Road reserves | |
| 2 | 465 Port Franklin Road | Lots 1-2, 8 and 12-14 TP144481N, Parish of Wonga Wonga South | The requirements for the Restructure Lot are found at Sections 5.1 and 5.2 of this document. |
| | | Lots 1 and 5-7 TP144482L, Parish of Wonga Wonga South | |
| 3 | 475 Port Franklin Road | Road reserve | The requirements for the Restructure Lot are found at Sections 5.1 and 5.2 of this document. |

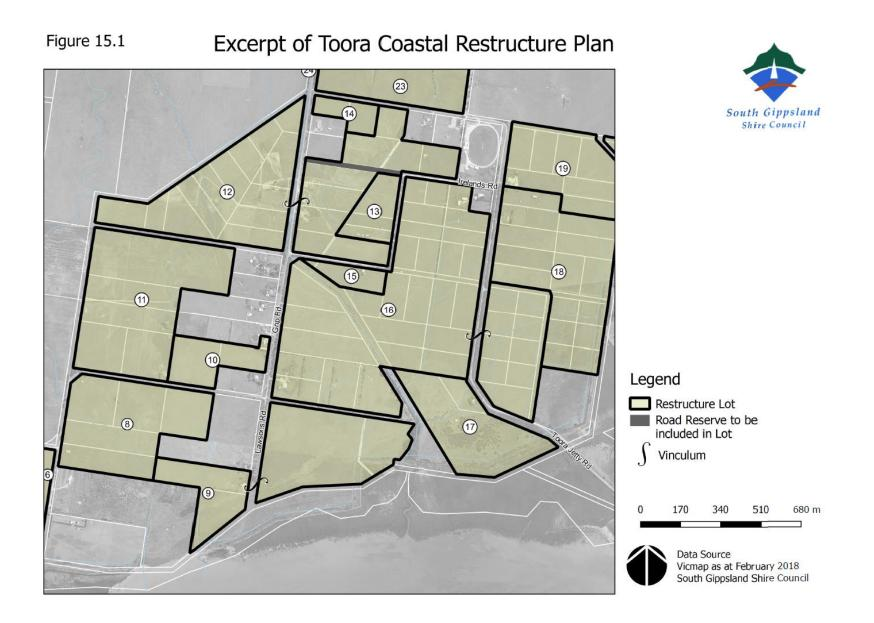
Figure 14 – Salmon Road Restructure Plan – Hedley



| Restructure Lot No. | Address (Note: Street numbers may change over time) | Title Details | What is allowed/required? |
|------------------------|---|---------------|---------------------------|
| 1 | Lot consolidated in accordance with Restructure Plan. | | |

Figure 15 – Toora Coastal Restructure Plan – Toora





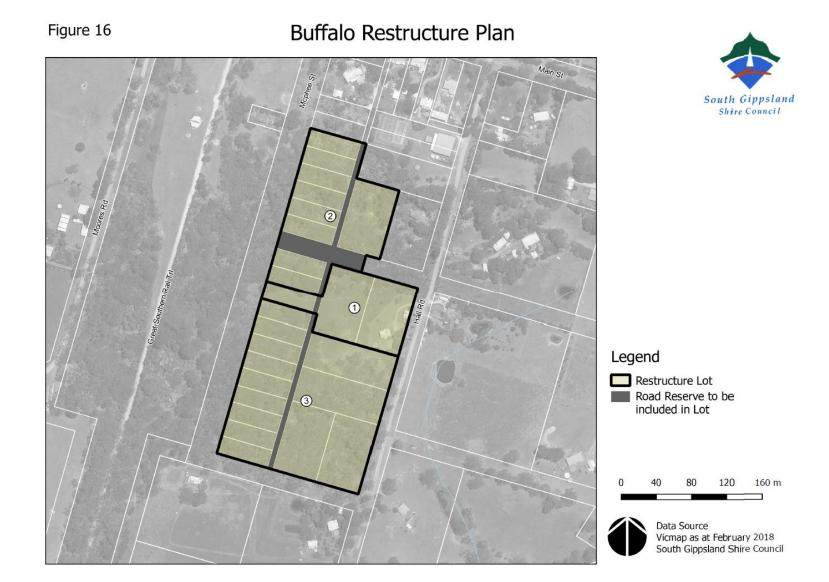
| Restructure Lot No. | Address (Note: Street numbers may change over time) | | What is allowed/required? |
|------------------------|---|---|--|
| 1 | Rathjens Road | CA 3 Section A PP3630, Parish of Toora 3A Section A PP3630, Parish of Toora | The requirements for the Restructure Lot are found at Sections 5.1 and 5.2 of this document. |
| 2 | 206 Rathjens Road 236 Rathjens Road 525 Grip Road Road reserve | CA 1, Parish of Toora CA 2, Parish of Toora CA 3, Parish of Toora CA 4, Parish of Toora CA 5, Parish of Toora CA 6, Parish of Toora | The requirements for the Restructure Lot are found at Sections 5.1 and 5.2 of this document. |
| 3 | 530 Grip Road | Road reserveLot 1-6 TP876203K Parish of TooraCA 1S11, Parish of TooraCA 7-10, Parish of TooraCA 17-20, Parish of TooraLot 1-6 TP876203, Parish of Toora | The requirements for the Restructure Lot are found at Sections 5.1 and 5.2 of this document. |
| 4 | Rathjens Road 330 Rathjens Road | CAs 13-14, Parish of Toora CAs 23-24, Parish of Toora Lot 2 LP63110, Parish of Toora | The requirements for the Restructure Lot are found at Sections 5.1 and 5.2 of this document. |
| 5 | 475 Grip Road Road reserve | CAs 21-22, Parish of Toora CA 25 SA, Parish of Toora Road reserve | The requirements for the Restructure Lot are found at Sections 5.1 and 5.2 of this document. |
| 6 | 435 Grip Road 22 Ackland Road | CA 26 Section A, Parish of Toora CA 28, Parish of Toora | The requirements for the Restructure Lot are found at Sections 5.1 and 5.2 of this document. |
| 7 | Lot consolidated in accordance with Restru- | ucture Plan | 1 |

| 8 | 315 Grip Road | CA 34, Parish of Toora | The requirements for the Restructure Lot are found |
|----|----------------------|---------------------------------------|--|
| | 329 Grip Road | CA 36, Parish of Toora | at Sections 5.1 and 5.2 of this document. |
| | 355 Grip Road | CA 39, Parish of Toora | |
| | 407 Grip Road | Lots 1-2 TP95700X, Parish of Toora | |
| | 409 Grip Road | | |
| 9 | 3 Lawsons Road | CA 32, Parish of Toora | The requirements for the Restructure Lot are found |
| | 42 Lawsons Road | CA 33, Parish of Toora | at Sections 5.1 and 5.2 of this document. |
| | | CA 42, Parish of Toora | |
| | | CA 42A, Parish of Toora | |
| | | CA 46 | |
| | | CA 46A | |
| | | PC377539 | |
| 10 | 268 Grip Road | CA 154, Parish of Toora | The requirements for the Restructure Lot are found |
| | | CA 155, Parish of Toora | at Sections 5.1 and 5.2 of this document. |
| | | Lot1 TP323542X Parish of Toora | |
| 11 | 330 Grip Road | CA 156 Parish of Toora | The requirements for the Restructure Lot are found |
| | 420 Grip Road (part) | CA 157 Parish of Toora | at Sections 5.1 and 5.2 of this document. |
| | | CA 158 Parish of Toora | |
| | | CA 161 Parish of Toora | |
| | | Lot 2 PS329 | |
| | | Road reserves | |
| 12 | 200 Grip Road | CA 110, 111, 116-120, Parish of Toora | |
| | Road reserves | CA 111A (drainage reserve) | at Sections 5.1 and 5.2 of this document. |
| | Drainage reserve | CA 118A (drainage reserve) | |
| | | CA 166-168, Parish of Toora | |
| | | CA 171-179, Parish of Toora | |
| | | PC373069 | |

| | | Road reserve | |
|----|--------------------------------------|------------------------------------|--|
| 13 | Irelands Road | CA 121A, Parish of Toora | The requirements for the Restructure Lot are found |
| | 62 Irelands Road | CA 122, Parish of Toora | at Sections 5.1 and 5.2 of this document. |
| | 68 Irelands Road | CA 122B, Parish of Toora | |
| | Drainage reserve | CA 118A (drainage reserve) | |
| 14 | 153 Grip Road | CA 112-113, Parish of Toora | The requirements for the Restructure Lot are found |
| | Wilkinsons Road | | at Sections 5.1 and 5.2 of this document. |
| 15 | 89 Irelands Rd Toora | Part of CA 144, Parish of Toora | The requirements for the Restructure Lot are found |
| | Contained within 285 Grip Road Toora | CA 144A, Parish of Toora (drainage | at Sections 5.1 and 5.2 of this document. |
| | Drainage reserve | reserve) | |
| 16 | 247 Grip Road | CA 64-66 Parish of Toora | The requirements for the Restructure Lot are found |
| | 285 Grip Road | CA 71-73 Parish of Toora | at Sections 5.1 and 5.2 of this document. |
| | 1 Lawsons Road | CA 79A Parish of Toora | |
| | 182 Toora Jetty Road | CA 79-80 Parish of Toora | |
| | 183 Toora Jetty Road | CA 131A Parish of Toora | |
| | Irelands Road | CA 123-125 Parish of Toora | |
| | | CA 127-138 Parish of Toora | |
| | | CA 140-143 Parish of Toora | |
| | | Part of CA 144, Parish of Toora | |
| | | CA 146 Parish of Toora | |
| | | CA 146A Parish of Toora | |
| | | CA 147- 152 Parish of Toora | |
| 17 | 220 Toora Jetty Road | Lots 1-2 LP207582 Parish of Toora | The requirements for the Restructure Lot are found |
| | 226 Toora Jetty Road | | at Sections 5.1 and 5.2 of this document. |
| 18 | Toora Jetty Road | CA 69-70 Parish of Toora | The requirements for the Restructure Lot are found |
| | Off Toora Jetty Road | CA 75-78 Parish of Toora | at Sections 5.1 and 5.2 of this document. |
| | 145 Toora Jetty Road | CA 92A Parish of Toora | |

| | 151 Toora Jetty Road | CA 92-97 Parish of Toora | |
|----|----------------------|--|--|
| | 161 Toora Jetty Road | CA 99 Parish of Toora | |
| | 171 Toora Jetty Road | CA 183 Parish of Toora | |
| | | Part of CA 2009 P375486, Parish of Toora | |
| | | Lots 1-2 PS 529146 Parish of Toora | |
| | | Lot 5 TP560397 Parish of Toora | |
| 19 | Toora Jetty Road | Lot 1, 2, 5, 6 TP56039, Parish of Toora | The requirements for the Restructure Lot are found |
| | Off Toora Jetty Road | CA 102-105, Parish of Toora | at Sections 5.1 and 5.2 of this document. |
| | Bucklands Road | CA 105A, Parish of Toora | |
| | | CA 180, Parish of Toora | |
| | | CA 361, Parish of Toora | |
| | | CA 2009 P375486, Parish of Toora | |
| | | Road reserve not named | |
| 20 | 45 Bucklands Road | CA 81-84, Parish of Toora | The requirements for the Restructure Lot are found |
| | 61 Bucklands Road | | at Sections 5.1 and 5.2 of this document. |
| 21 | 30 Swan Bay Road | CA 86-87, Parish of Toora | The requirements for the Restructure Lot are found |
| | 40 Swan Bay Road | | at Sections 5.1 and 5.2 of this document. |
| 22 | Swan Bay Road | CA 88-89, Parish of Toora | The requirements for the Restructure Lot are found |
| | Bucklands Road | CA 1SB, Parish of Toora | at Sections 5.1 and 5.2 of this document. |
| 23 | 24 Toora Jetty Road | Lot 2, 3, 5 LP207014, Parish of Toora | The requirements for the Restructure Lot are found at Sections 5.1 and 5.2 of this document. |
| 24 | 100 Grip Road | Lot 1, 2 LP117576, Parish of Toora | The requirements for the Restructure Lot are found |
| | 110 Grip Road | Lot 2 LP83056, Parish of Toora | at Sections 5.1 and 5.2 of this document. |
| | 120 Grip Road | | |

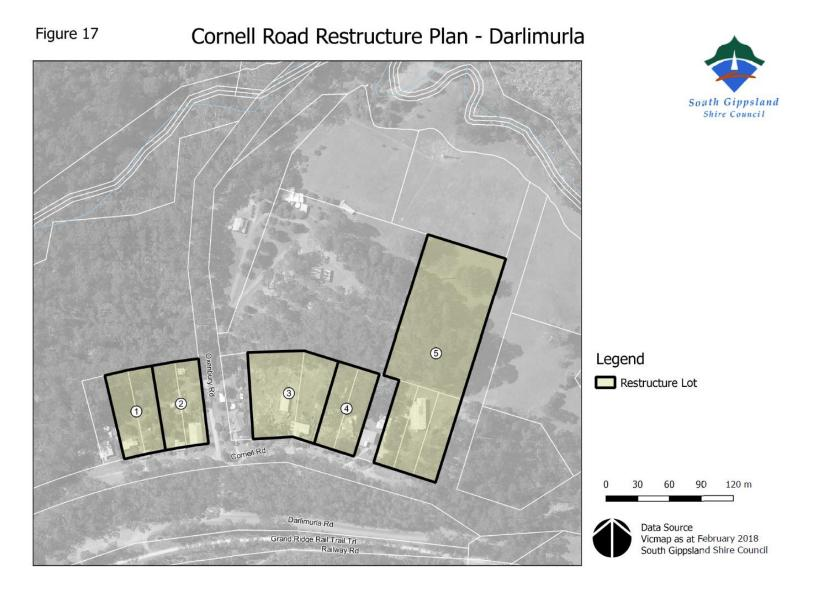
Figure 16 – Buffalo Restructure Plan



Restructure Plans for Old and Inappropriate Subdivisions in South Gippsland Shire August 2019

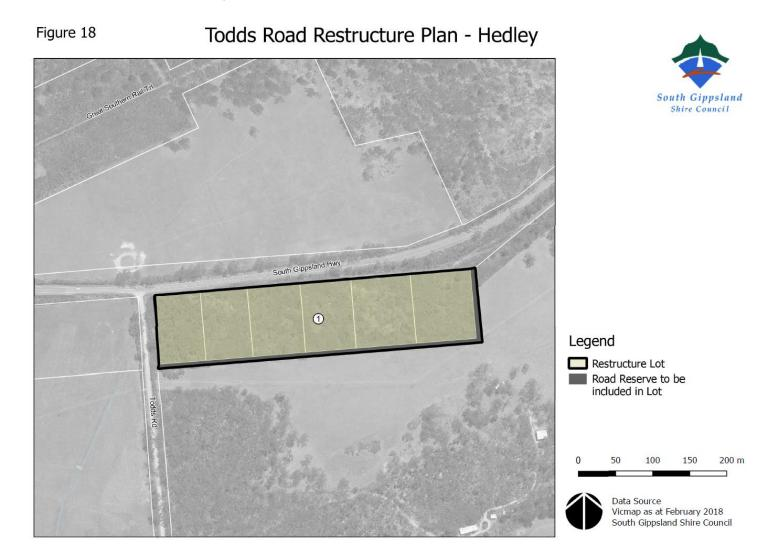
| Restructure Lot No. | Address (Note: Street numbers may change over time) | Title Details | What is allowed/required? |
|------------------------|---|------------------------------------|--|
| 1 | 30 Hall Road | CA17 S5 Parish of Meeniyan | The requirements for the Restructure Lot are found |
| | McPhee Street | CA18 S5 Parish of Meeniyan | at Sections 5.1 and 5.2 of this document. |
| | Road reserve | CA3 S5 Parish of Meeniyan | |
| | | Road reserve | |
| 2 | McPhee Street | CA9 S4 P280049 Parish of Meeniyan | The requirements for the Restructure Lot are found |
| | Hall Road | CA10 S4 P280050 Parish of Meeniyan | at Sections 5.1 and 5.3 of this document. |
| | Road reserve | CA11 S4 P280051 Parish of Meeniyan | |
| | | CA12 S4 P280051 Parish of Meeniyan | |
| | | CA12 S4 P280052 Parish of Meeniyan | |
| | | CA13 S4 P28003 Parish of Meeniyan | |
| | | CA1 S5-2S5 Parish of Meeniyan | |
| | | Road reserves | |
| 3 | McPhee Street | CA4 S5-16 S5 Parish of Meeniyan | The requirements for the Restructure Lot are found |
| | Road reserve | Road reserve | at Sections 5.1 and 5.3 of this document. |





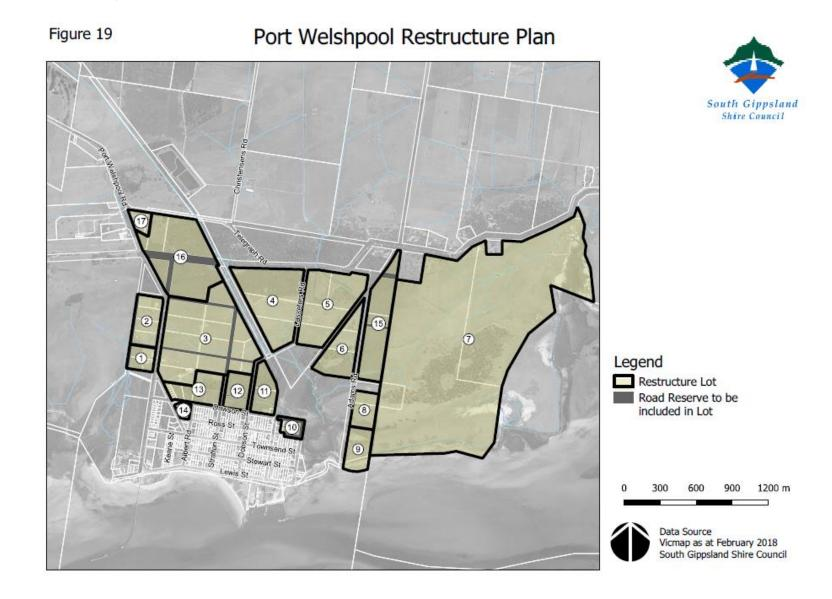
| Restructure Lot No. | Address (Note: Street numbers may change over time) | Title Details | What is allowed/required? |
|------------------------|---|---|--|
| 1 | 26-28 Cornell Road 30 Cornell Road | CA2 S1, Parish of Narracan South CA2 S3, Parish of Narracan South | The requirements for the Restructure Lot are found at Sections 5.1 and 5.2 of this document. |
| 2 | 22-24 Cornell Road | CA4 S1, Parish of Narracan South CA5 S1, Parish of Narracan South | The requirements for the Restructure Lot are found at Sections 5.1 and 5.2 of this document. |
| 3 | 14-18 Cornell Road | CA7A S1, Parish of Darlimurla Township CA9 S1, Parish of Darlimurla Township | The requirements for the Restructure Lot are found at Sections 5.1 and 5.2 of this document. |
| 4 | 10-12 Cornell Road | CA10 S1, CA11 S1 Parish of Mirboo | The requirements for the Restructure Lot are found at Sections 5.1 and 5.2 of this document. |
| 5 | 2-6 Cornell Road | CA13 S1, CA14 S1, CA15 S1, Parish of Mirboo Lot 1 LP220953 | The requirements for the Restructure Lot are found at Sections 5.1 and 5.2 of this document. |

Figure 18 – Todds Restructure Plan – Hedley



| Restructure Lot No. | Address (Note: Street numbers may change over time) | Title Details | What is allowed/required? |
|------------------------|---|---|--|
| 1 | 1 Todds Road Road reserve | CA17 S5-CA22 S5 Parish of Welshpool Road reserve | The requirements for the Restructure Lot are found at Sections 5.1 and 5.3 of this document. |

Figure 19 – Port Welshpool Restructure Plan

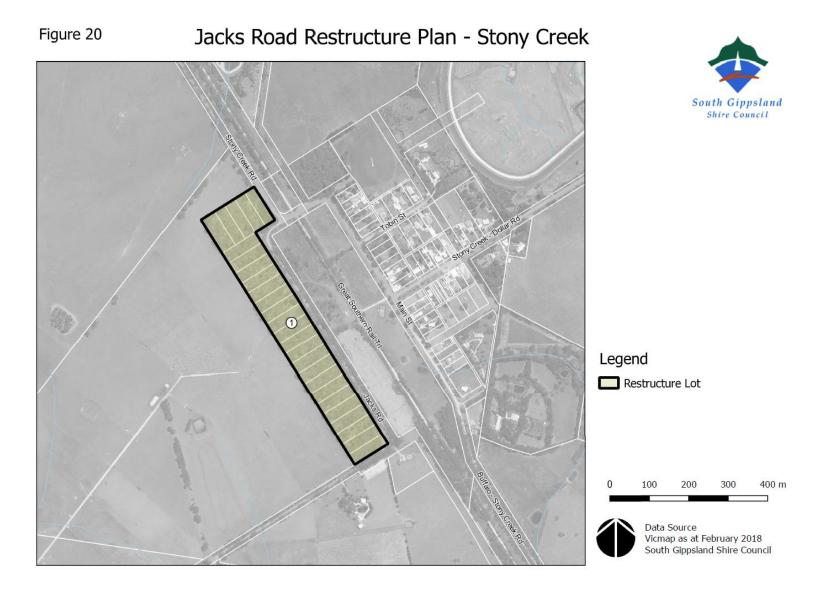


| Restructure Lot No. | Address (Note: Street numbers may change over time) | Title Details | What is allowed/required? |
|------------------------|--|--|--|
| 1 | 356 Port Welshpool Road Road reserve | CA9-10 Parish of Port Welshpool Township Road reserve | The requirements for the Restructure Lot are found at Sections 5.1 and 5.2 of this document. |
| 2 | 312 Port Welshpool Road314 Port Welshpool Road326 Port Welshpool Road340 Port Welshpool RoadRoad reserve | CA11–13 Parish of Welshpool Lot 1 TP866188J Parish of Welshpool Road reserve | The requirements for the Restructure Lot are found at Sections 5.1 and 5.2 of this document. |
| 3 | 355 Port Welshpool Road 35 Smith Street Road reserve | Lot 1 TP743885 Parish of Welshpool CA9 S9, CA10 S9 Parish of Welshpool CA6 S18-CA14 S18 Parish of Welshpool CA10 S19, CA12 S19, CA13 S19 Parish of Welshpool Road reserve | The requirements for the Restructure Lot are found at Sections 5.1 and 5.2 of this document. |
| 4 | 2 Lasseters Road 30 Lasseters Road 48 Lasseters Road | CA2A Section 20 Parish of Welshpool CA2 Section 20 Parish of Welshpool CA1 Section 20 Parish of Welshpool | The requirements for the Restructure Lot are found at Sections 5.1 and 5.2 of this document. |
| 5 | 1 Lasseters Road 31 Lasseters Road 47 Lasseters Road Lasseters Road | CA5 Section 20 Parish of Welshpool CA6 Section 20 Parish of Welshpool CA7 Section 20 Parish of Welshpool CA8 Section 20 Parish of Welshpool | The requirements for the Restructure Lot are found at Sections 5.1 and 5.2 of this document. |
| 6 | 56 Adams Road 90 Adams Road 100 Adams Road | CA9 Section 20 Parish of Welshpool CA10 Section 20 Parish of Welshpool CA11 Section 20 Parish of Welshpool | The requirements for the Restructure Lot are found at Sections 5.1 and 5.2 of this document. |
| 7 | 115 Adams Road Part of 300 Telegraph Road | CA45 Parish of Port Welshpool Township CA1 Section 2 Parish of Welshpool | The requirements for the Restructure Lot are found at Sections 5.1 and 5.2 of this document. |

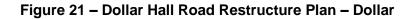
| 8 | 115 Adams Road | CA46 Parish of Port Welshpool Township | The requirements for the Restructure Lot are |
|----|---------------------------------------|--|--|
| | 135 Adams Road | CA47 Parish of Port Welshpool Township | found at Sections 5.1 and 5.2 of this document. |
| 9 | Adams Road | CA 48 Parish of Welshpool | The requirements for the Restructure Lot are |
| | | CA 49 Parish of Welshpool | found at Sections 5.1 and 5.3 of this document. |
| 10 | 61 Ross Street | CA2 S9, CA8 S9 CA9 S9, CA11 S9 Parish | The requirements for the Restructure Lot are found at Sections 5.1 and 5.3 of this document. |
| | 63-71 Ross Street | of Port Welshpool Township Road reserve | |
| | 75 Ross Street | Road reserve | |
| | Road reserve | | |
| 11 | Turnbull Street 20 Turnbull Street | CA10E Section 19 Parish of Port Welshpool Township | The requirements for the Restructure Lot are found at Sections 5.1 and 5.3 of this document. |
| | | CA10D Section 19 Parish of Port Welshpool Township | |
| | | CA10C Section 19 Parish of Port Welshpool Township | |
| 12 | Dawson Street Road reserve | CA10B Section 19 Parish of Welshpool | The requirements for the Restructure Lot are found at Sections 5.1 and 5.3 of this document |
| | | CA10A Section 19 Parish of Welshpool | |
| | | Road reserve | |
| 13 | Dawson Street Smith Street | CA20-23 and 25 Section 18 Parish of Port Welshpool Township | The requirements for the Restructure Lot are found at Sections 5.1 and 5.3 of this document. |
| | | CA18-19 and 24 Section 18 Parish of Port Welshpool Township | |
| | | CA26 Section 18 Parish of Port Welshpool Township | |
| | | CA27 Section 18 Parish of Port Welshpool Township | |
| 14 | 7-15 Smith Street | CA18-24 Section 17 Parish of Port Welshpool Township | The requirements for the Restructure Lot are found at Sections 5.1 and 5.3 of this document. |
| 15 | Telegraph Road | CA29 Parish of Welshpool | The requirements for the Restructure Lot are |
| | 55 Adams Road | CA39 Parish of Port Welshpool Township | found at Sections 5.1 and 5.3 of this document. |

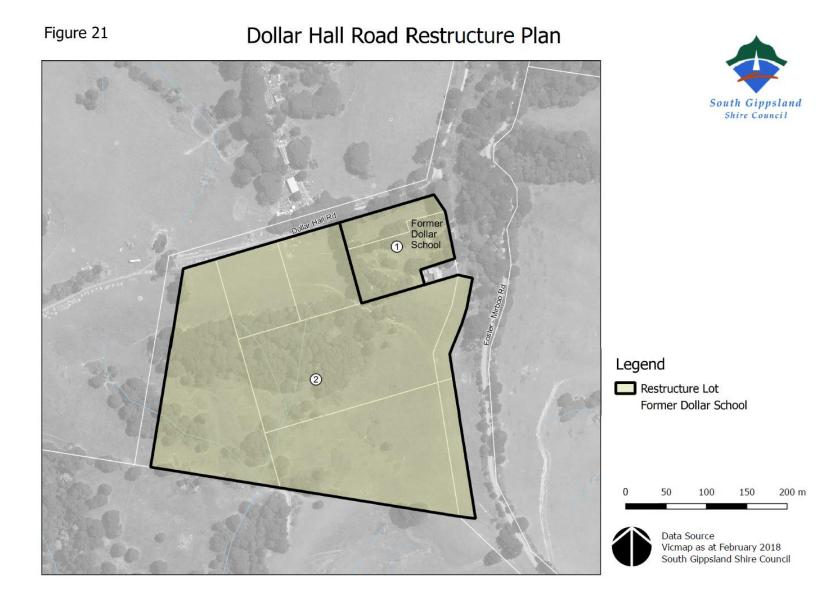
| | 59 Adams Road | CA40 S20 Parish of Welshpool | |
|----|-------------------------|---|---|
| | Road reserve | CA44 Parish of Port Welshpool Township | |
| | | Road reserve | |
| 16 | Telegraph Road | CA 19 Parish of Welshpool | The requirements for the Restructure Lot are |
| | 225 Port Welshpool Road | CA 20 Parish of Welshpool | found at Sections 5.1 and 5.3 of this document. |
| | Port Welshpool Road | CA 23 Parish of Welshpool | |
| | Road reserve | CA 15A Parish of Welshpool | |
| | | CA 15 Section 18 Parish of Welshpool | |
| | | Road reserve | |
| 17 | 225 Port Welshpool Road | Lot 1 TP243586V, Parish of Welshpool | The requirements for the Restructure Lot are |
| | Closed road | Road closed by shire council, approx 7400sqm, no lot number | found at Sections 5.1 and 5.2 of this document. |





| Restructure Lot No. | Address (Note: Street numbers may change over time) | Title Details | What is allowed/required? |
|------------------------|---|---|--|
| 1 | Jacks Road 26 Jacks Road Road reserves | CA1 SH-4SH, Parish of Stony Creek Township CA1 SJ-10SJ, Parish of Stony Creek Township CA1 SI-9SI, Parish of Stony Creek Township Road reserve | The requirements for the Restructure Lot are found at Sections 5.1 and 5.3 of this document. |





| Restructure Lot No. | Address (Note: Street numbers may change over time) | Title Details | What is allowed/required? |
|------------------------|---|--|--|
| 1 | 23 Dollar Hall Road | CA3C S2 Parish of Dumbalk CA3D S2 Parish of Dumbalk | The requirements for the Restructure Lot are found at Sections 5.1 and 5.2 of this document. |
| 2 | 51 Dollar Hall Road | CA1 S2 Parish of Dumbalk CA2 S2 Parish of Dumbalk CA3 S2 Parish of Dumbalk CA5 S2 Parish of Dumbalk CA6 S2 Parish of Dumbalk CA61A S3 Parish of Dumbalk CA61A S4 Parish of Dumbalk | The requirements for the Restructure Lot are found at Sections 5.1 and 5.2 of this document. |