# **Planning Property Report**

from www.planning.vic.gov.au on 17 May 2019 09:19 AM

Address: 85 COMMERCIAL STREET KORUMBURRA 3950 Lot and Plan Number: Lot 1 TP880830 Local Government (Council): SOUTH GIPPSLAND Council Property Number: 183868 Directory Reference: VicRoads 709 P8 This property has 2 parcels. For full parcel details get the free Basic Property report at Property Reports

See next page for planning information

Copyright © - State Government of Victoria Disclaimer: This content is provided for information purposes only. No claim is made as to the accuracy or authenticity of the content. The Victorian Government does not accept any liability to any person for the information provided. Read the full disclaimer at www.land.vic.gov.au/home/copyright-and-disclaimer Ordinary Meeting of Council No. 436 - 24 July 2019


### **Planning Zones**

COMMERCIAL 1 ZONE (C1Z) SCHEDULE TO THE COMMERCIAL 1 ZONE (C1Z) PUBLIC USE ZONE - LOCAL GOVERNMENT (PUZ6) SCHEDULE TO THE PUBLIC USE ZONE - LOCAL GOVERNMENT (PUZ6)



Note: labels for zones may appear outside the actual zone - please compare the labels with the legend.

#### Zones Legend



#### Copyright © - State Government of Victoria

**Disclaimer:** This content is provided for information purposes only. No claim is made as to the accuracy or authenticity of the content. The Victorian Government does not accept any liability to any person for the information provided. Read the full disclaimer at www.land.vic.gov.au/home/copyright-and-disclaimer Ordinary Meeting of Council No. 436 - 24 July 2019

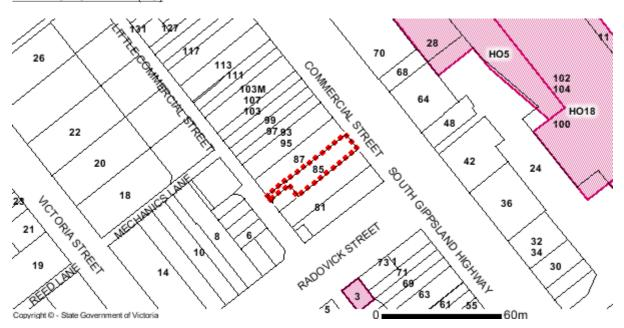
# **Planning Overlay**

PUBLIC ACQUISITION OVERLAY (PAO) PUBLIC ACQUISITION OVERLAY 1 SCHEDULE (PAO1)



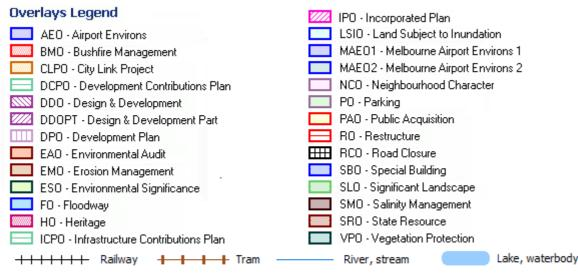
#### OTHER OVERLAYS

Other overlays in the vicinity not directly affecting this land HERITAGE OVERLAY (HO)



**Copyright © - State Government of Victoria Disclaimer:** This content is provided for information purposes only. No claim is made as to the accuracy or authenticity of the content. The Victorian Government does not accept any liability to any person for the information provided. Read the full disclaimer at www.land.vic.gov.au/home/copyright-and-disclaimer Ordinary Meeting of Council No. 436 - 24 July 2019

# **Planning Overlays Legend**



Note: due to overlaps some colours on the maps may not match those in the legend.

## **Further Planning Information**

Planning scheme data last updated on 15 May 2019.

A **planning scheme** sets out policies and requirements for the use, development and protection of land. This report provides information about the zone and overlay provisions that apply to the selected land. Information about the State and local policy, particular, general and operational provisions of the local planning scheme that may affect the use of this land can be obtained by contacting the local council or by visiting <u>Planning Schemes Online</u>

This report is NOT a **Planning Certificate** issued pursuant to Section 199 of the *Planning and Environment Act 1987*. It does not include information about exhibited planning scheme amendments, or zonings that may abut the land. To obtain a Planning Certificate go to <u>Titles and Property Certificates</u>

For details of surrounding properties, use this service to get the Reports for properties of interest

To view planning zones, overlay and heritage information in an interactive format visit Planning Maps Online

For other information about planning in Victoria visit <u>www.planning.vic.gov.au</u>

**Disclaimer:** This content is provided for information purposes only. No claim is made as to the accuracy or authenticity of the content. The Victorian Government does not accept any liability to any person for the information provided. Read the full disclaimer at www.land.vic.gov.au/home/copyright-and-disclaimer Ordinary Meeting of Council No. 436 - 24 July 2019