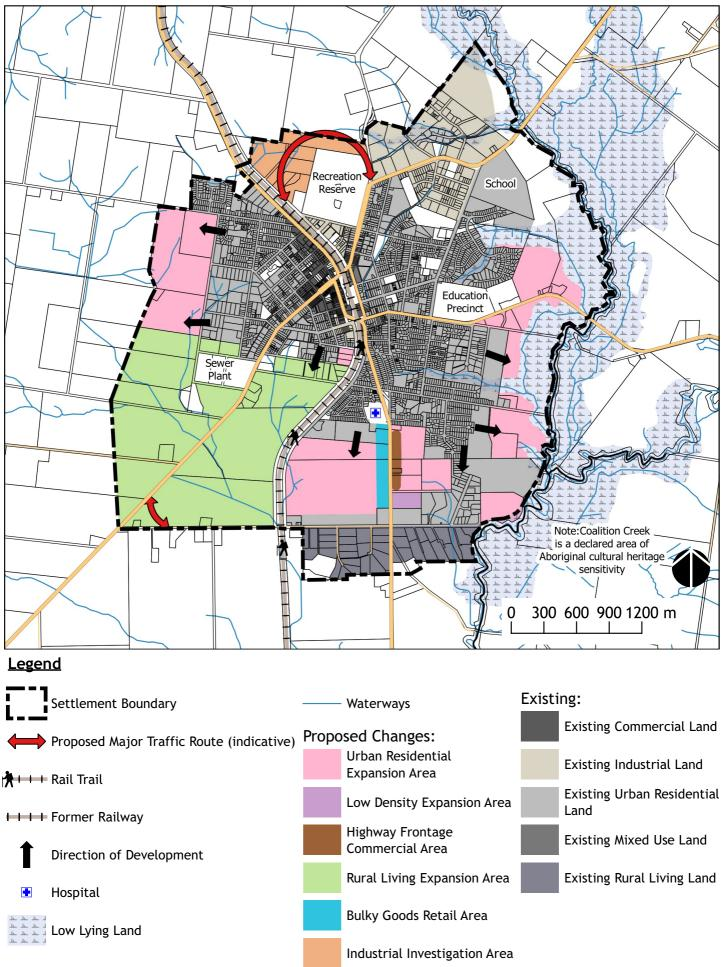
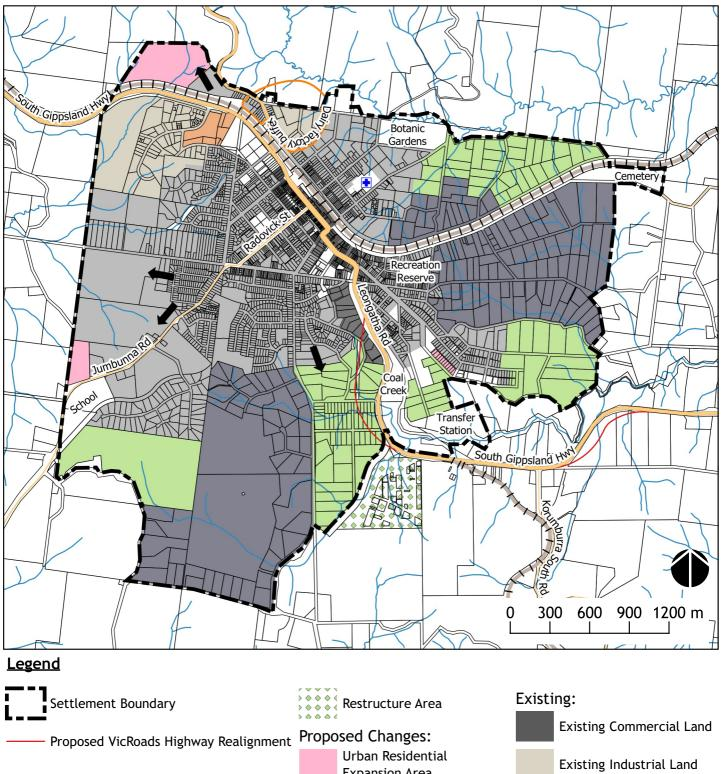


Leongatha Framework Plan



Korumburra Framework Plan



Former Railway

Direction of Development



Waterways

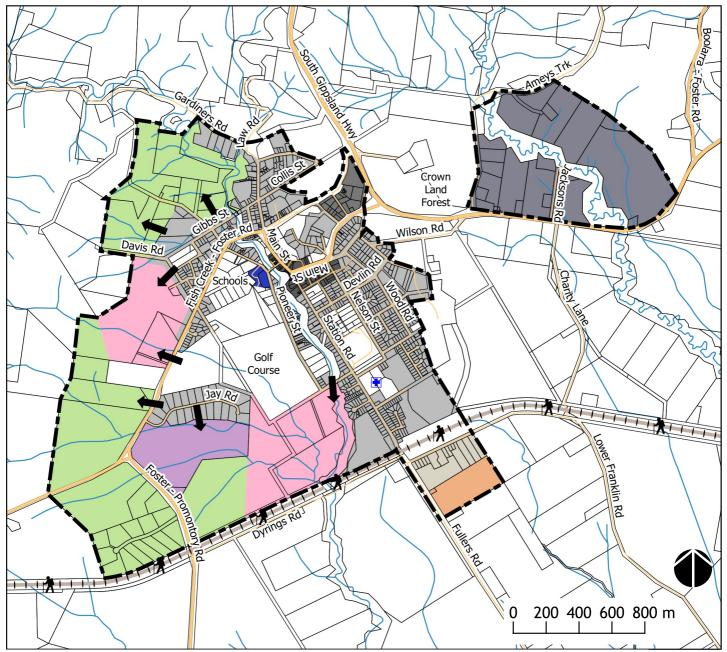
Expansion Area

Rural Living Expansion Area

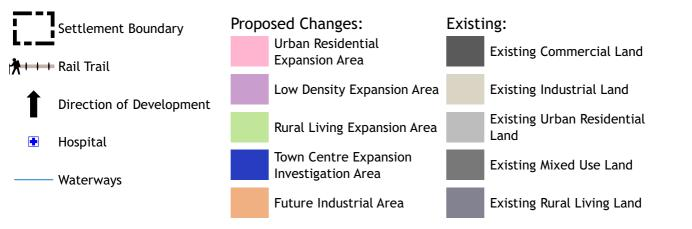
Light Industry and Highway **Business Area**

Existing Urban Residential Land Existing Mixed Use Land Existing Rural Living Land

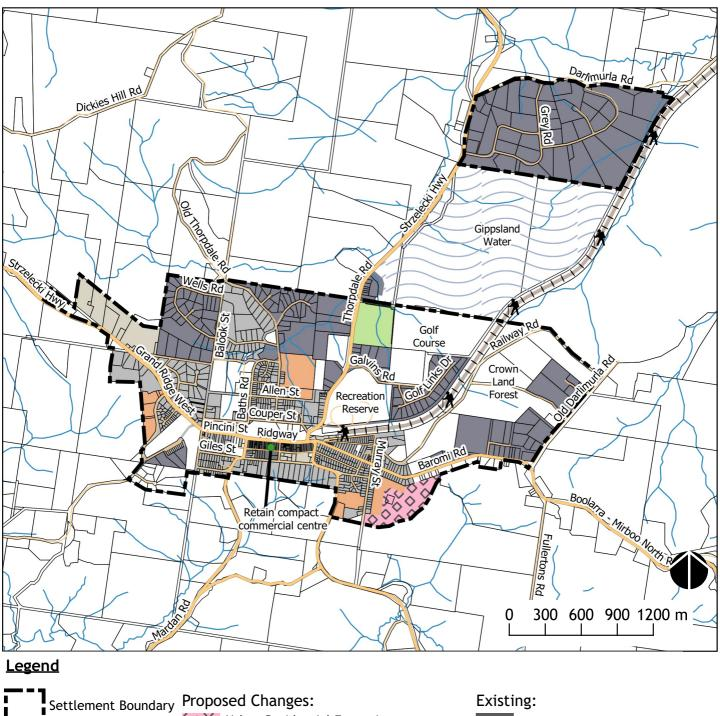
Foster Framework Plan



<u>Legend</u>



Mirboo North Framework Plan



L _ ___ Rail Trail

Waterways

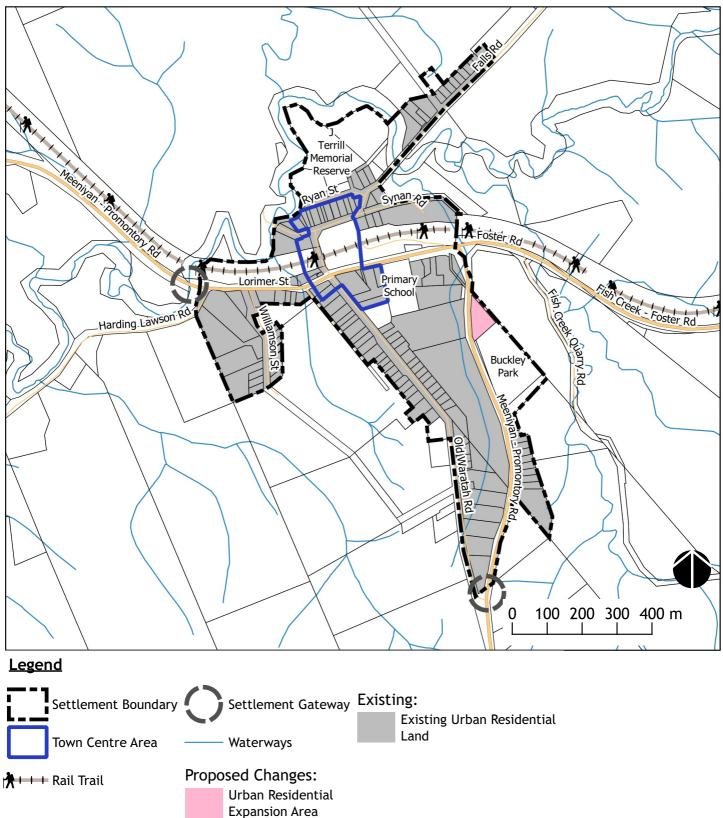
Urban Residential Expansion

Rural Living Expansion Investigation Area

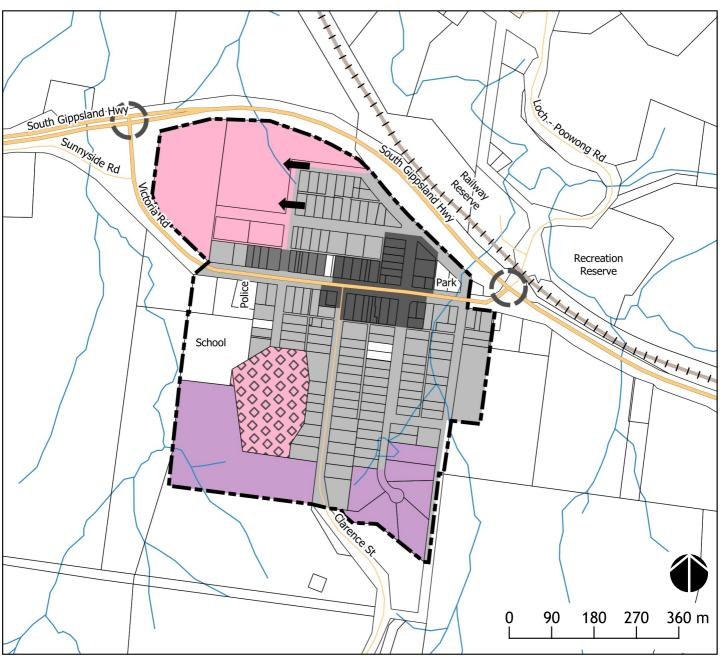
Infill Residential Development Area



Fish Creek Framework Plan



Loch Framework Plan



Legend



🛏 🕂 Former Railway

Settlement Gateway

Direction of Development

— Waterways

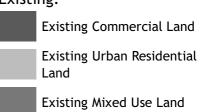
Proposed Changes:

Urban Residential Expansion Area

Long-Term Urban Expansion

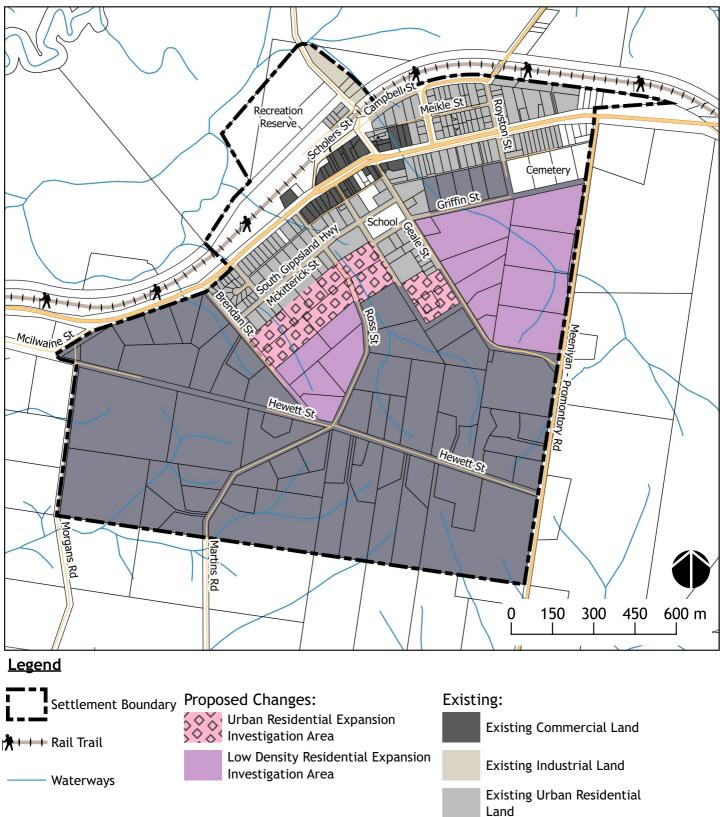
Low Density Residential Expansion Investigation Area

Existing:



1.Loch and its surrounding district are habitat of the Federally protected Giant Gippsland Earthworm.

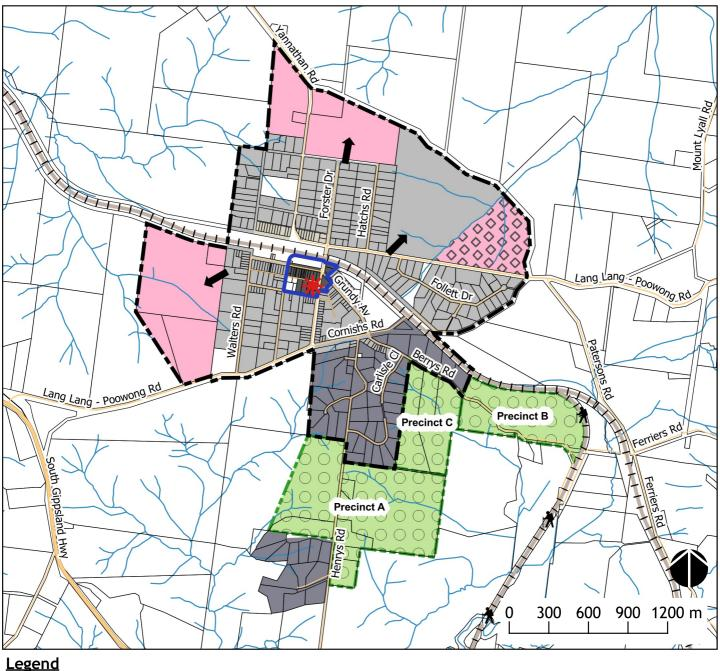
Meeniyan Framework Plan



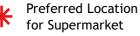
1. Where Settlement Boundary line does not accord with a lot boundary or road, the line is indicative and zone boundaries may vary depending on site specific requirements.

Existing Rural Living Land

Nyora Framework Plan

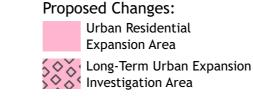


- Settlement Boundary Town Centre Area 💏 🕂 🕂 Rail Trail
- ► Former Railway



for Supermarket

Direction of Development



Waterways

RLZ Investigation Area



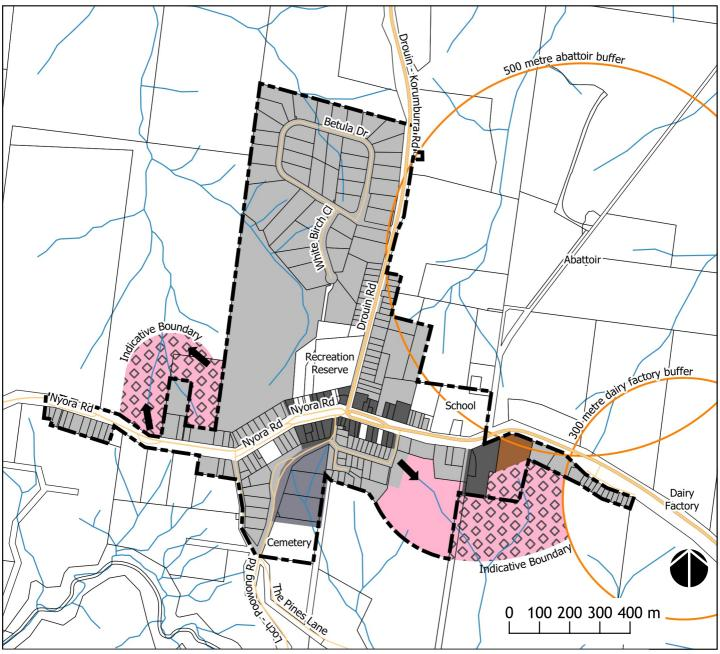
Existing:

Existing Urban Residential Land

Existing Rural Living Land

1. Nyora and its surrounding district are habitat of the Federally protected Giant Gippsland Earthworm. 2. Where Settlement Boundary line does not accord with a lot boundary or road, the line is indicative and zone boundaries may vary depending on site specific requirements.

Poowong Framework Plan



<u>Legend</u>



Proposed Changes: Urban Residential

Expansion Area Long-Term Urban Expansion Investigation Area

Short Term Commercial Rezoning Opportunity

Existing:



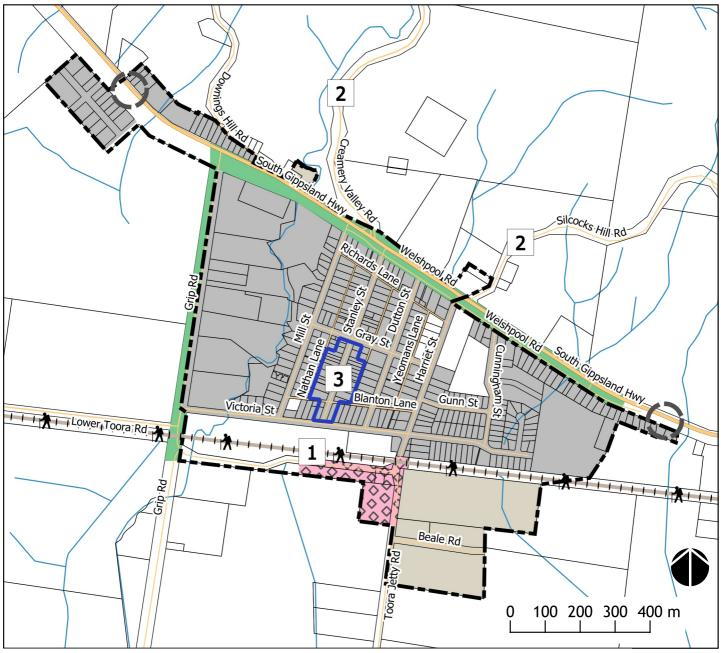
Existing Commercial Land

Existing Urban Residential Land

Existing Rural Living Land

Poowong and its surrounding district are habitat of the Federally protected Giant Gippsland Earthworm.
Where Settlement Boundary line does not accord with a lot boundary or road, the line is indicative and zone boundaries may vary depending on site specific requirements.

Toora Framework Plan



<u>Legend</u>



Proposed Changes: Urban Residential Expansion Investigation Area Existing: Existing Industrial Land Existing Urban Residential

Avenue of Honour

Land

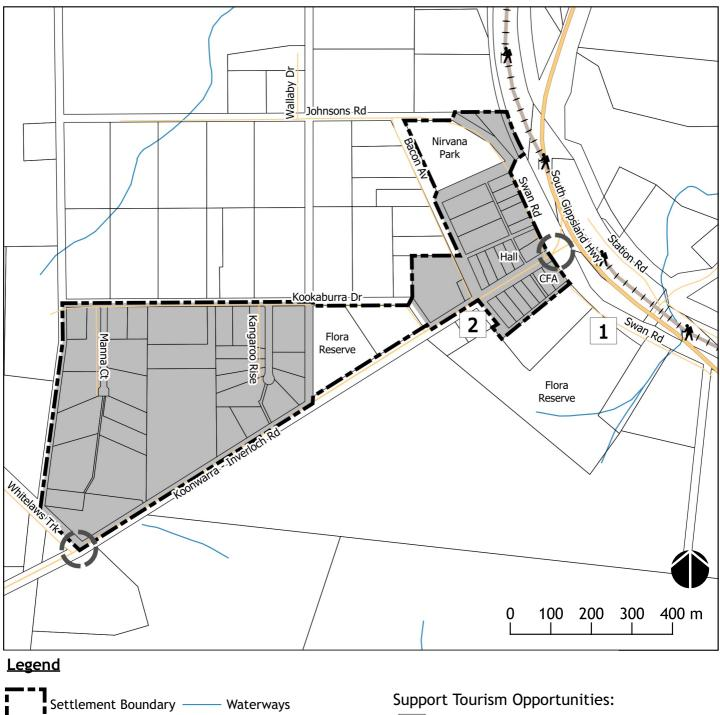
Support Tourism Opportunities:

- Great Southern Rail Trail
- 2 Scenic Tourist Drive

1



Koonwarra Framework Plan



📌 I I I Fail Trail

Settlement Gateway

Existing: Existing Urban Residential

Land

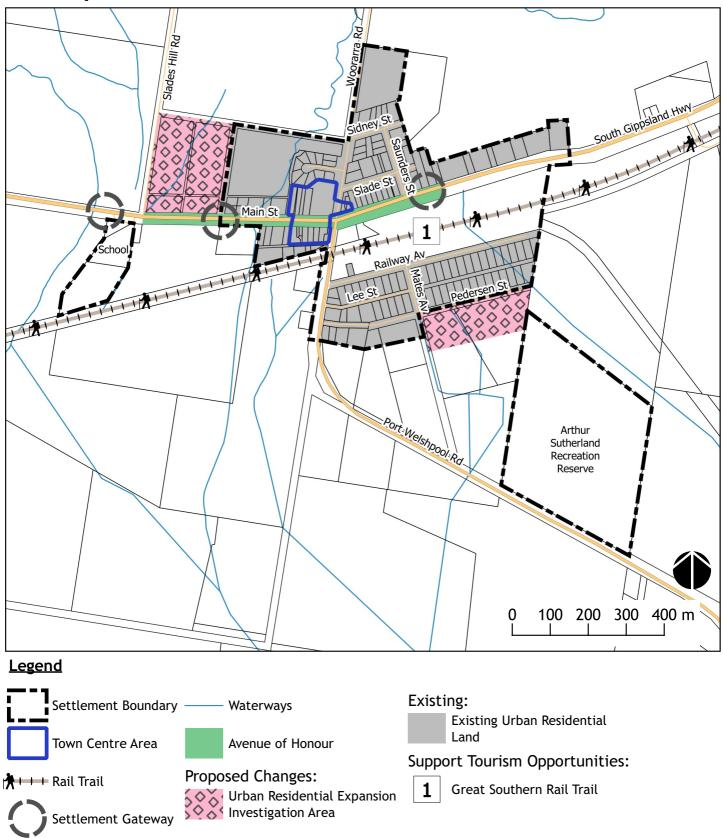
Great Southern Rail Trail

Koonwarra Market

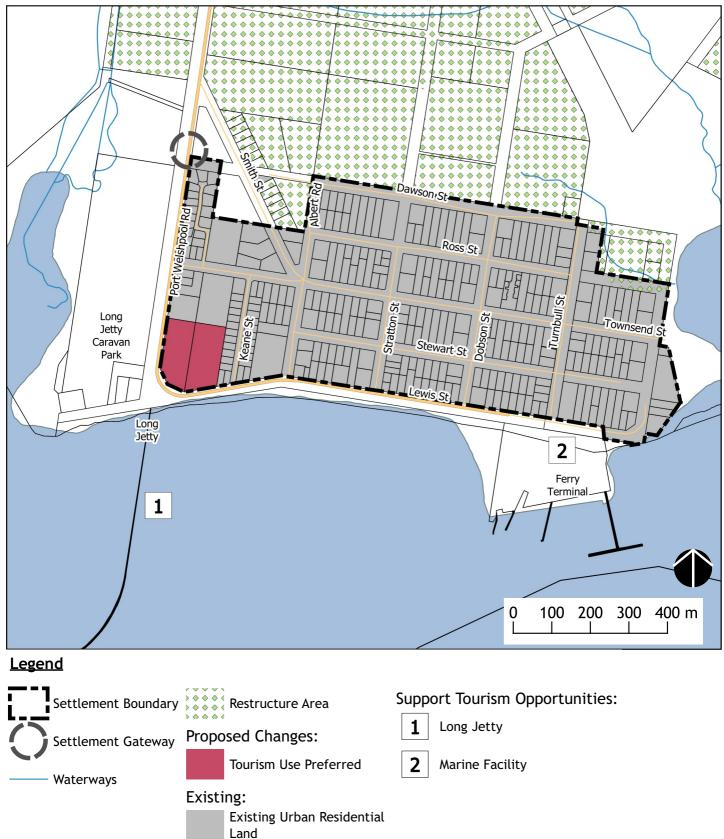
1

2

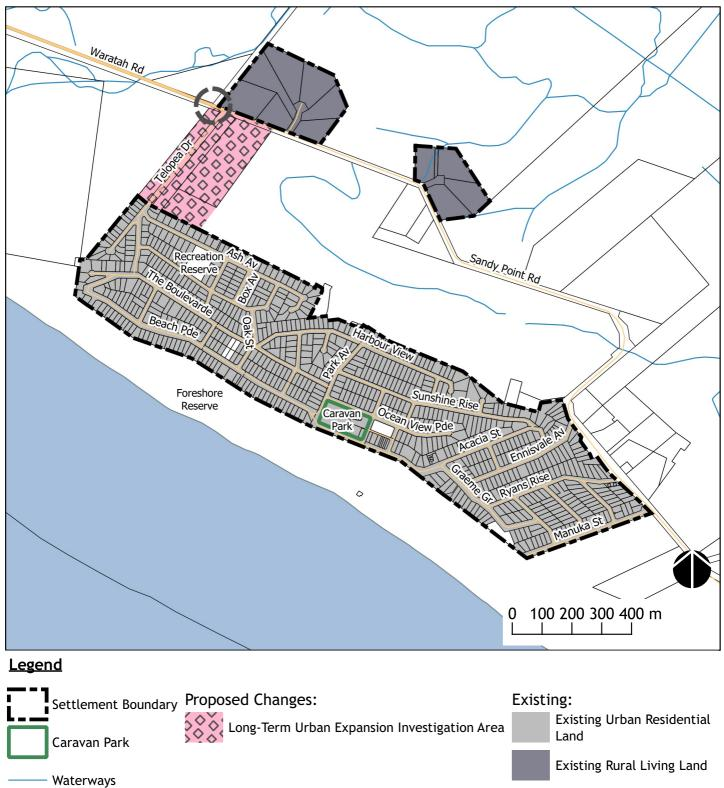
Welshpool Framework Plan



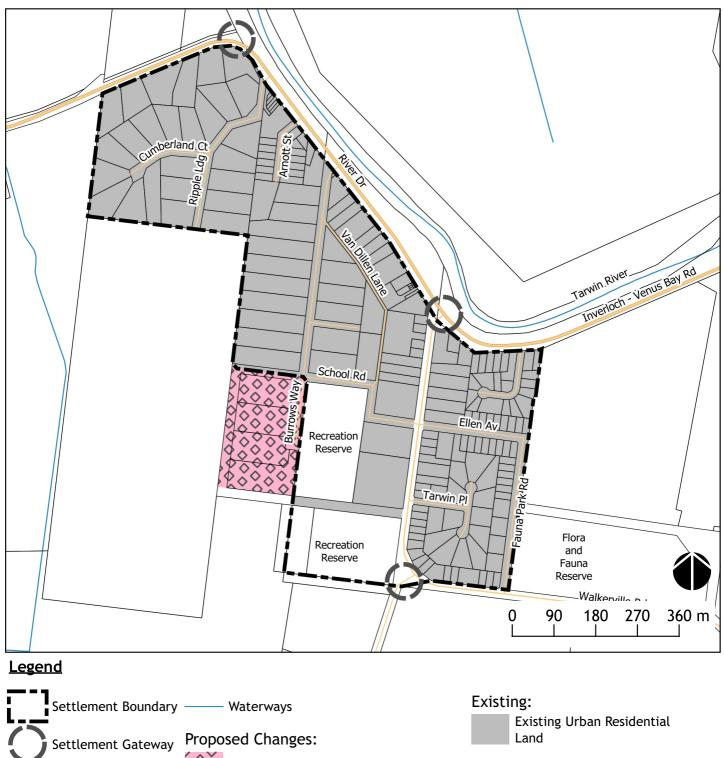
Port Welshpool Framework Plan



Sandy Point Framework Plan



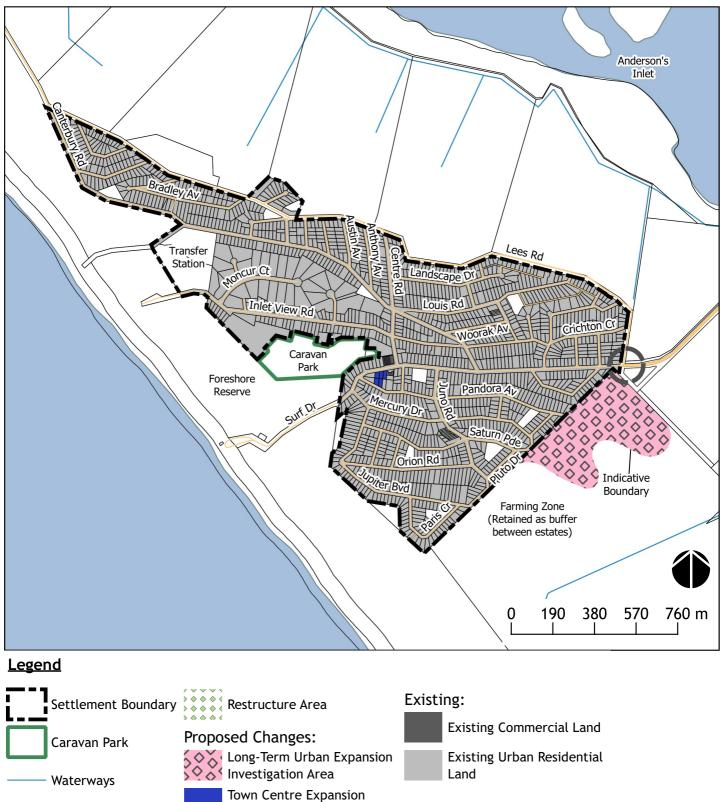
Tarwin Lower Framework Plan



1. Where Settlement Boundary line does not accord with a lot boundary or road, the line is indicative and zone boundaries may vary depending on site specific requirements.

Review Zoning and Planning Framework

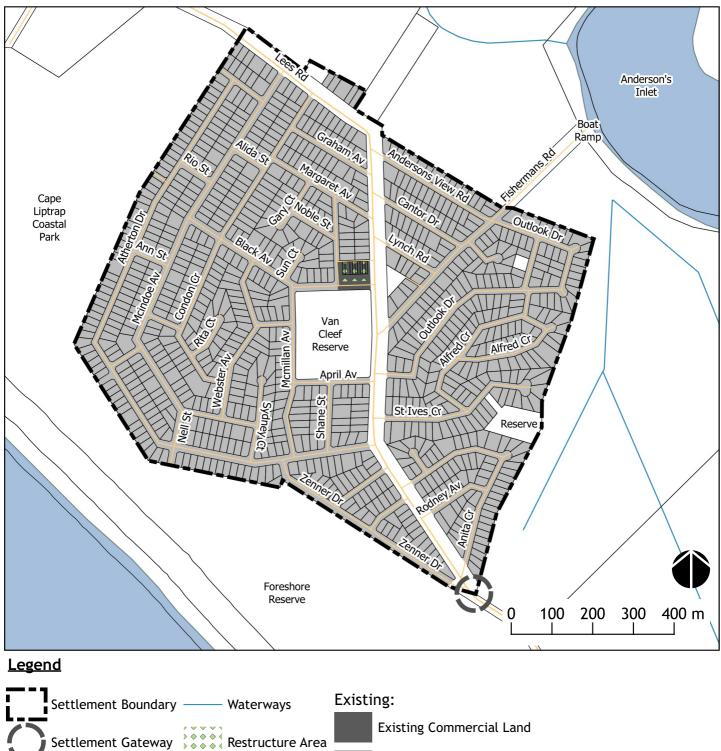
Venus Bay Estate 1 Framework Plan



1. Venus Bay is an area of known significant Aboriginal Cultural Heritage. New Development must have close regard to known and potential Aboriginal Cultural Heritage.

Investigation Area

Venus Bay Estate 2 Framework Plan



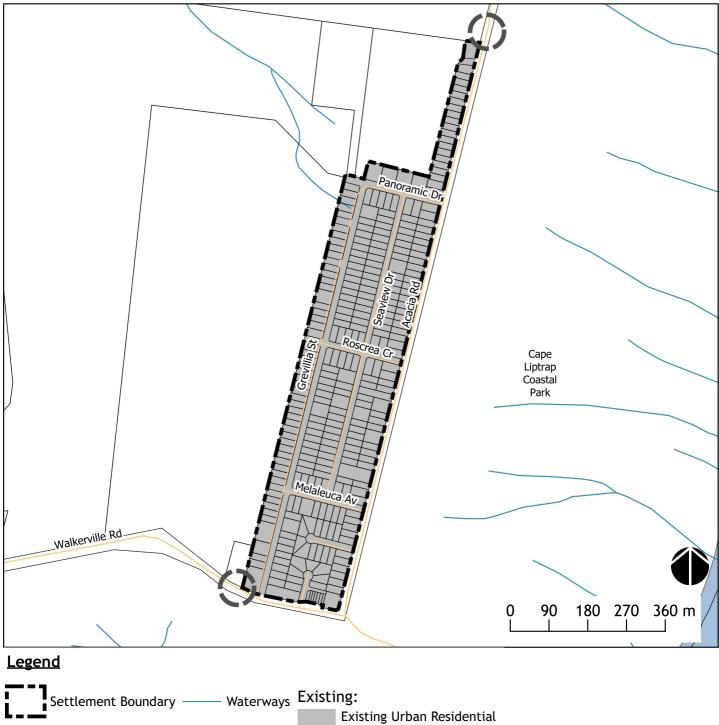
1. Venus Bay is an area of known significant Aboriginal Cultural Heritage. New Development must have close regard to known and potential Aboriginal Cultural Heritage.

2. Where Settlement Boundary line does not accord with a lot boundary or road, the line is indicative and zone boundaries may vary depending on site specific requirements.

Existing Urban Residential

Land

Walkerville Framework Plan



Land

Walkerville North Framework Plan

