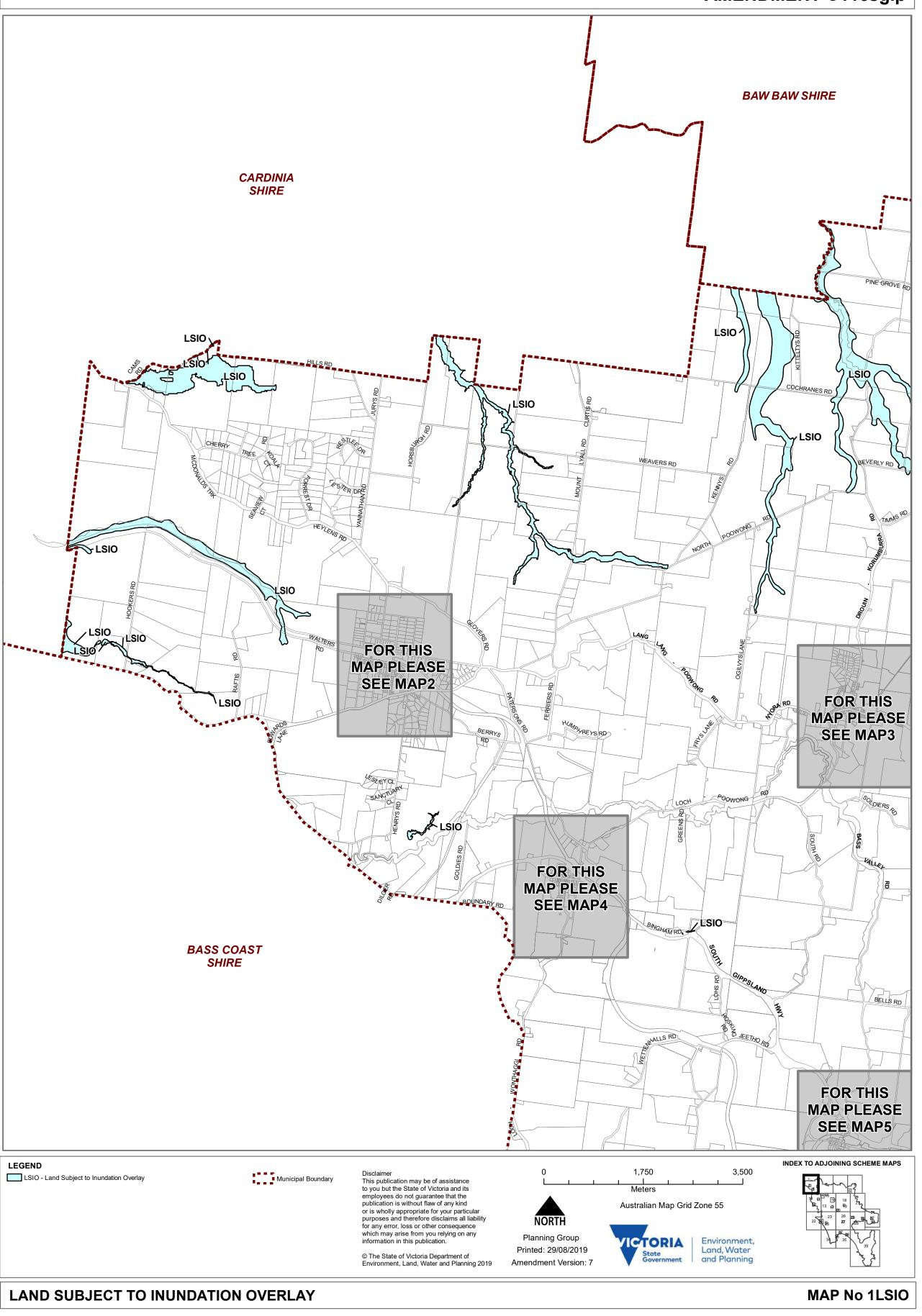
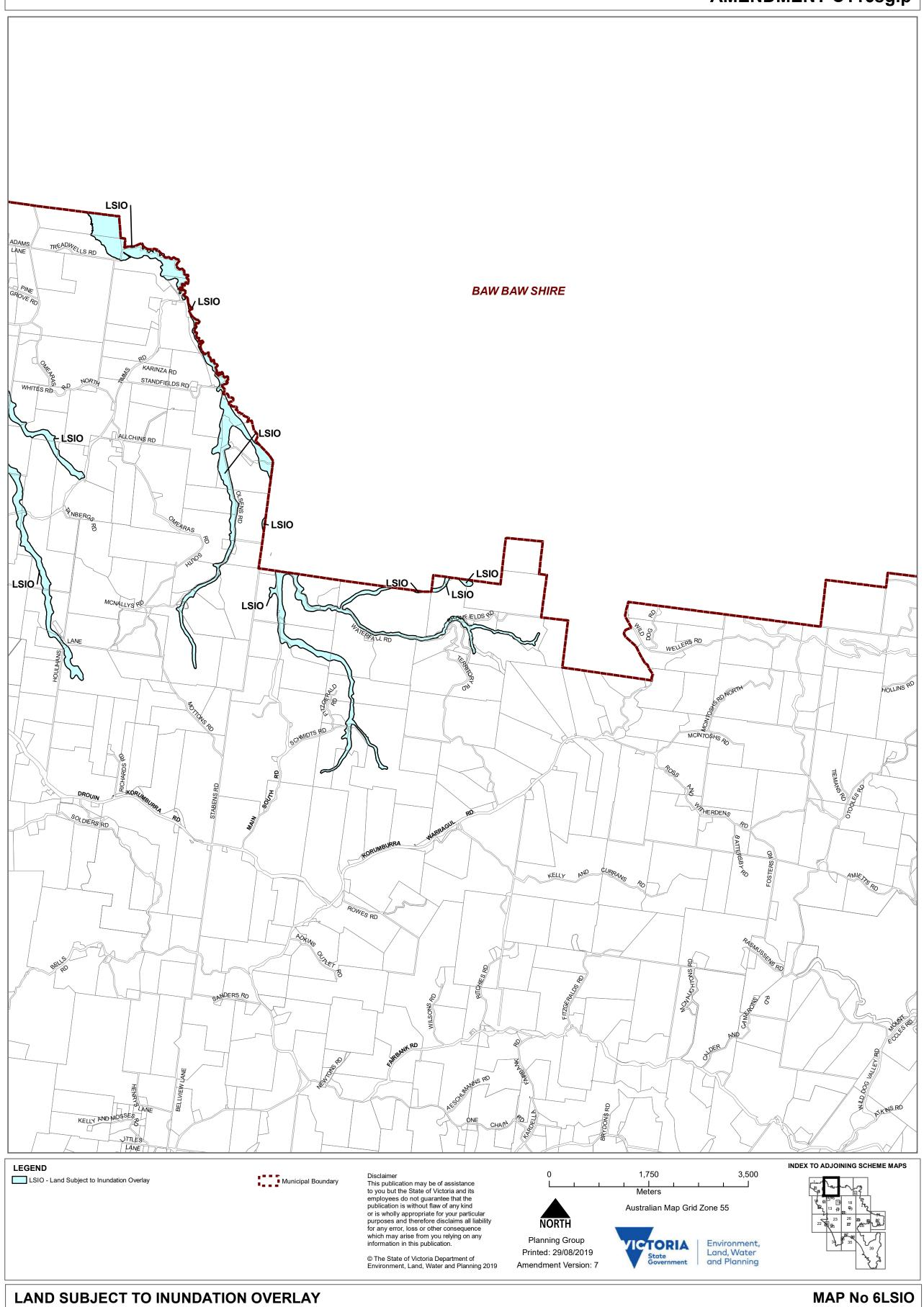
Attachment 2.2.1 Agenda - 26 February 2020

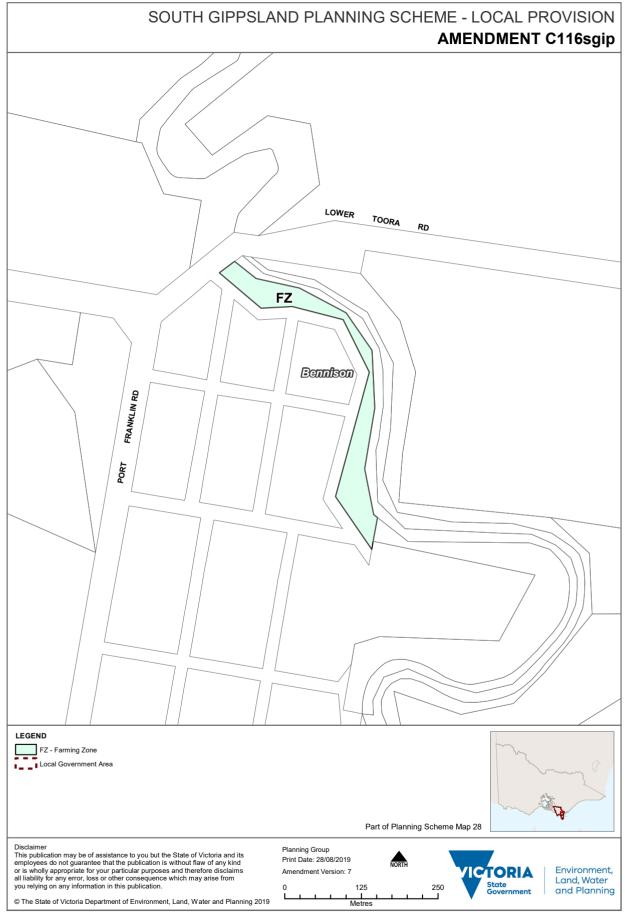
SOUTH GIPPSLAND PLANNING SCHEME - LOCAL PROVISION AMENDMENT C116sgip

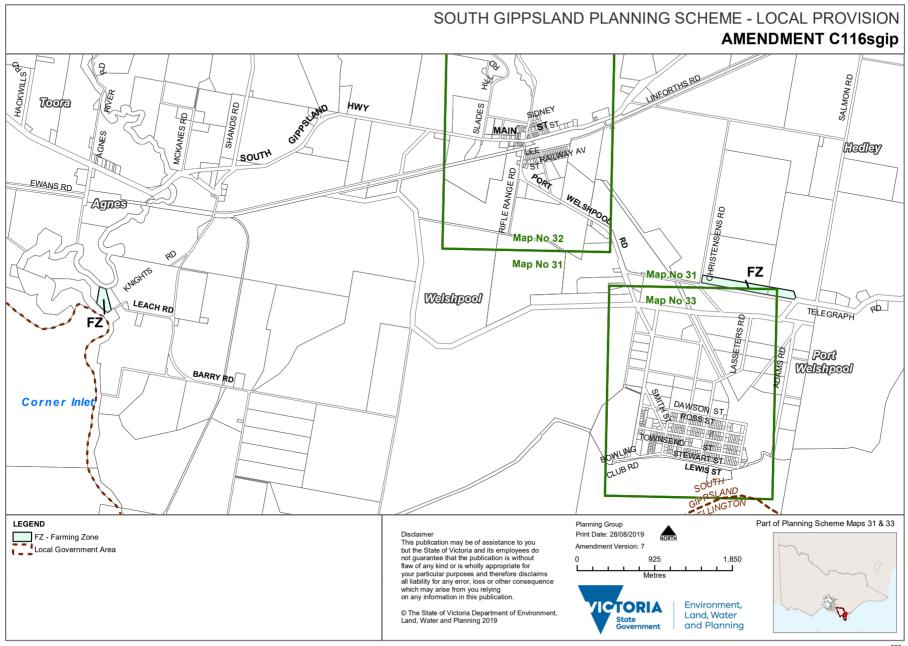


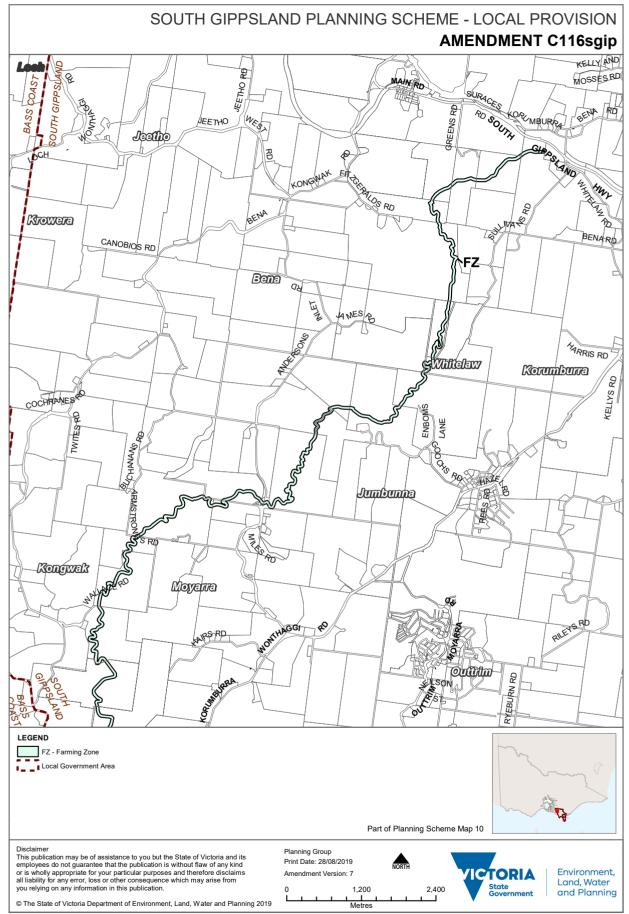
Attachment 2.2.1 Agenda - 26 February 2020

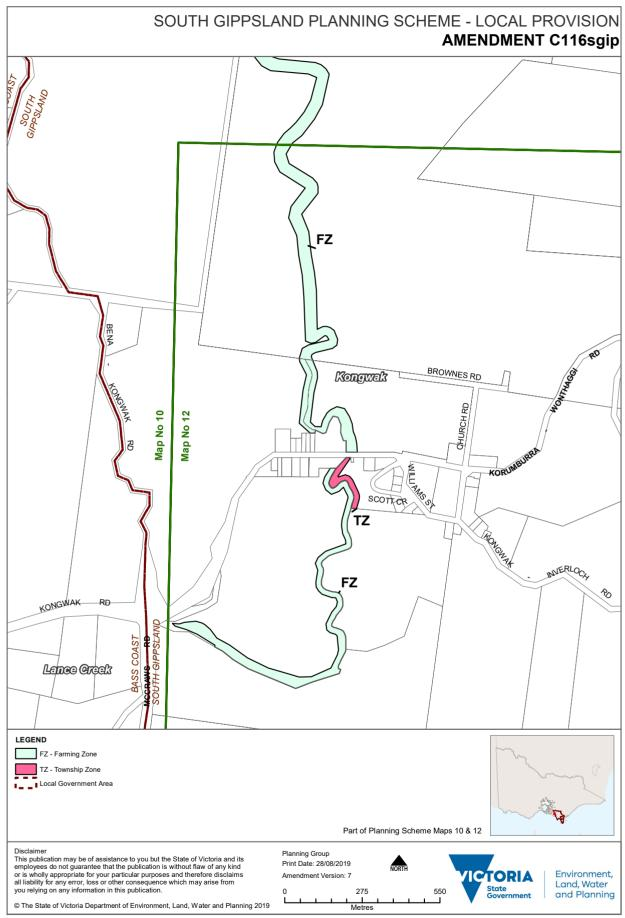
SOUTH GIPPSLAND PLANNING SCHEME - LOCAL PROVISION AMENDMENT C116sgip

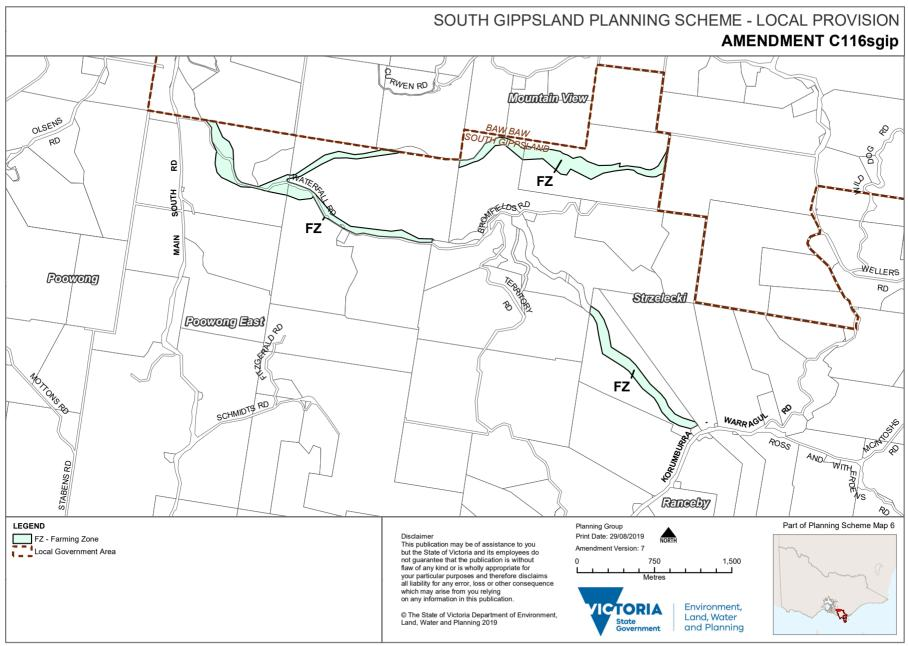


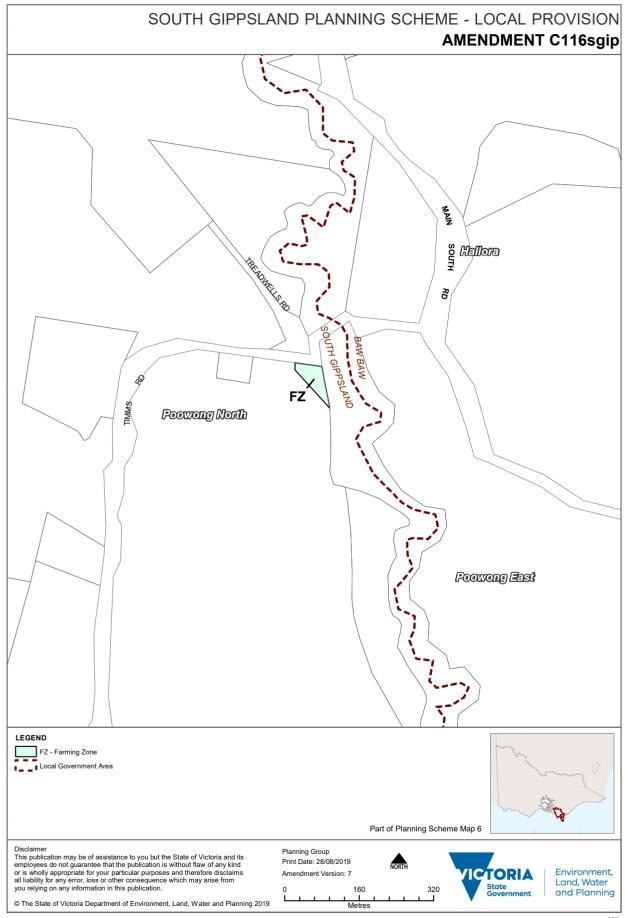


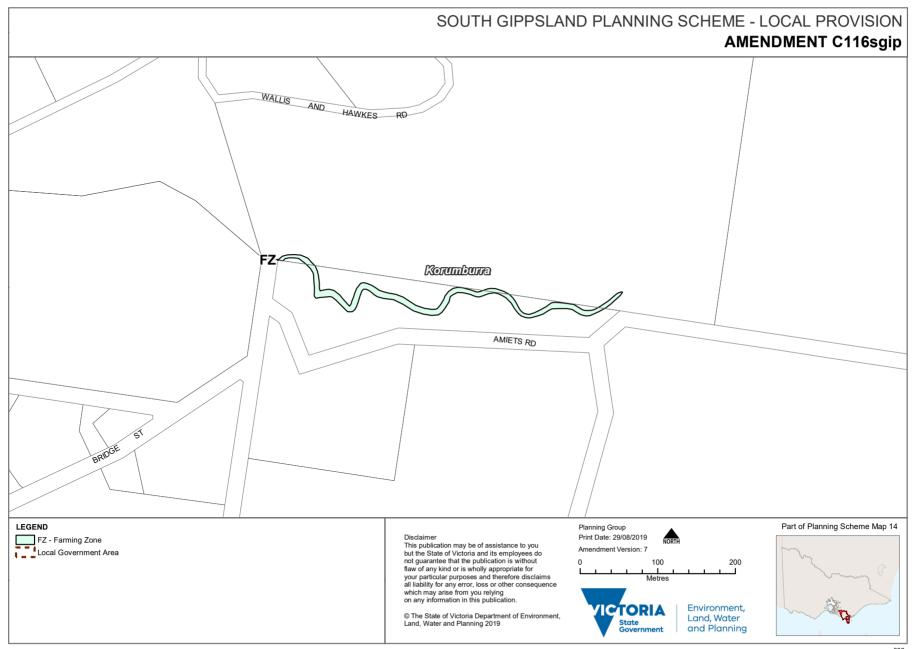


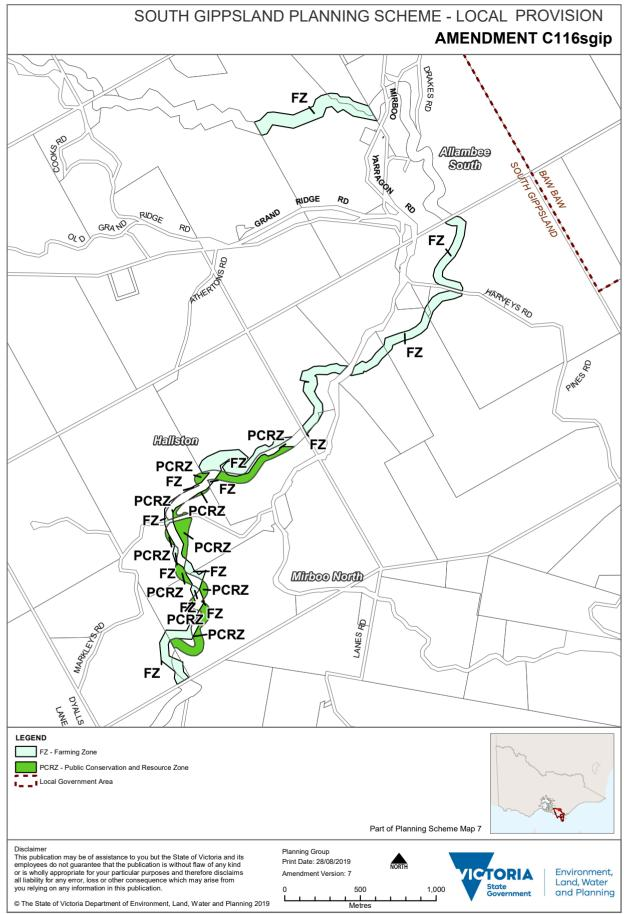


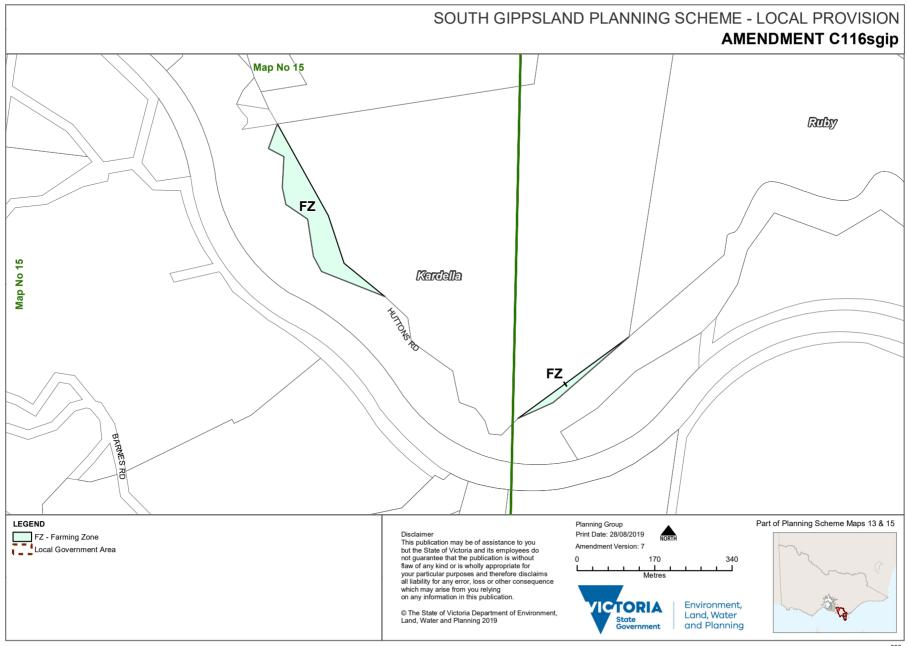


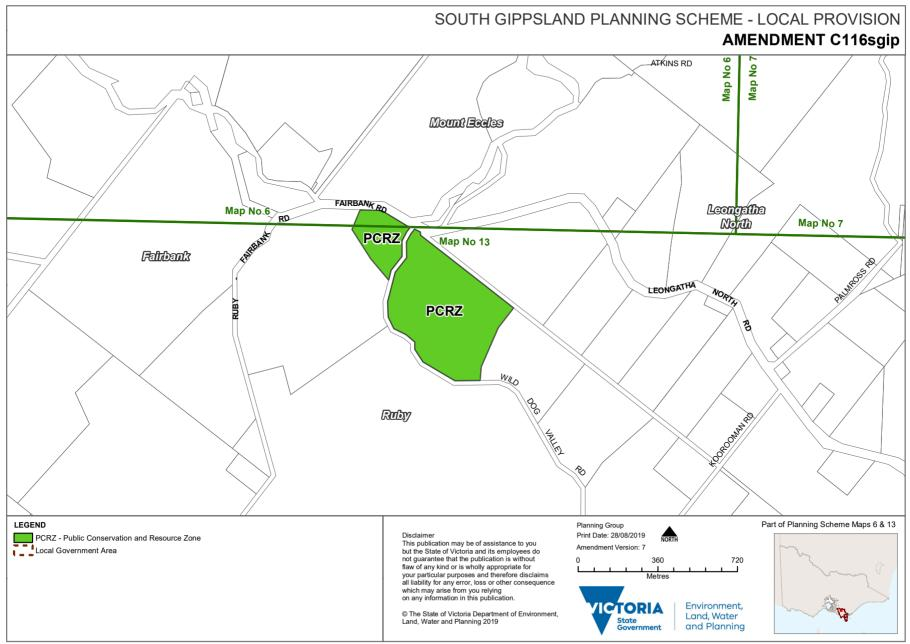


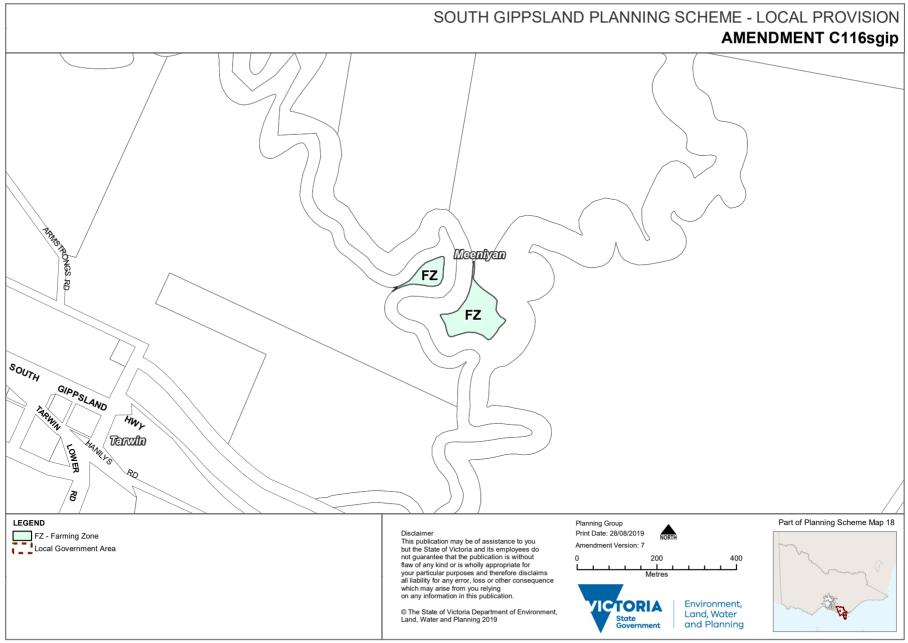


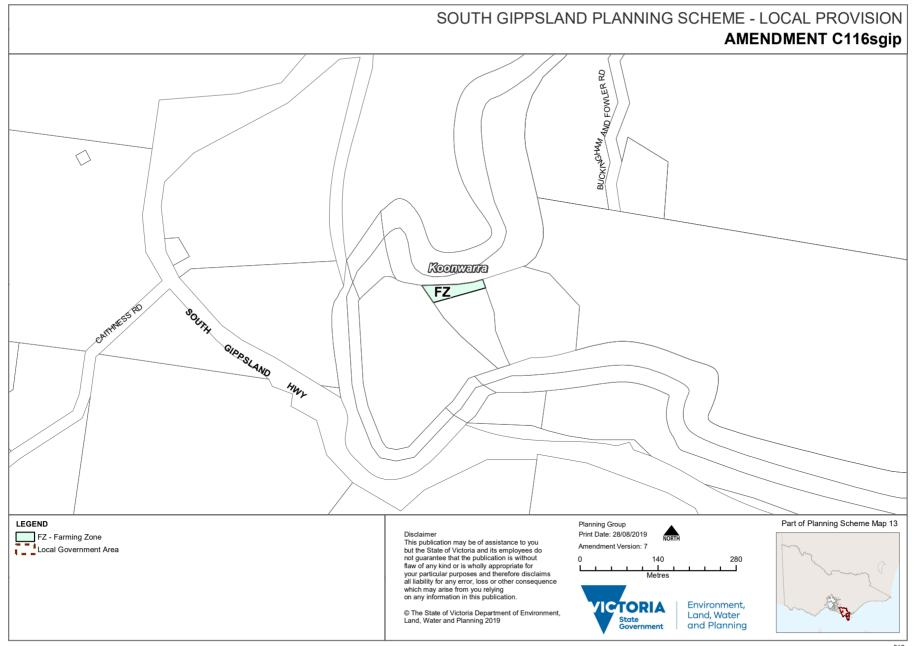


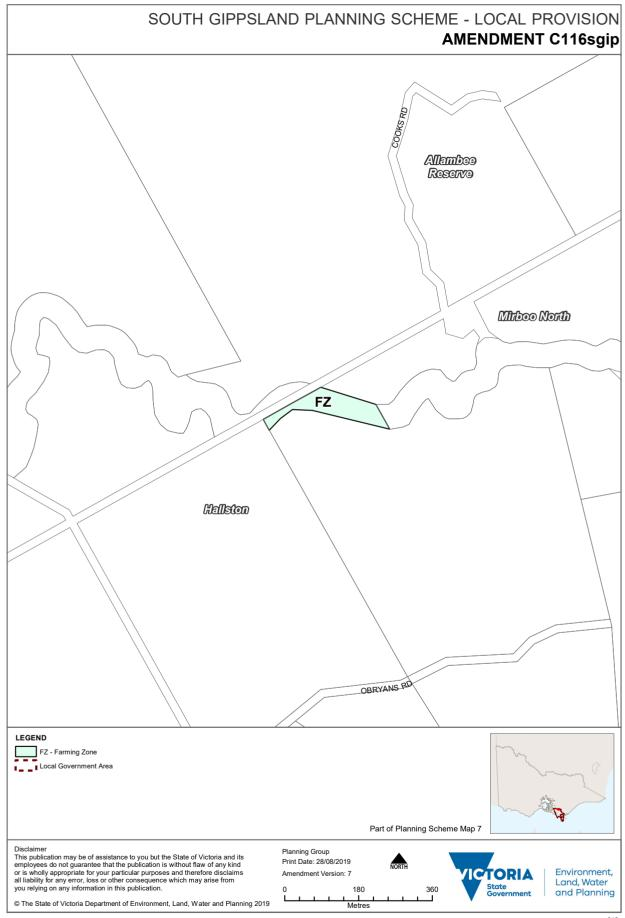


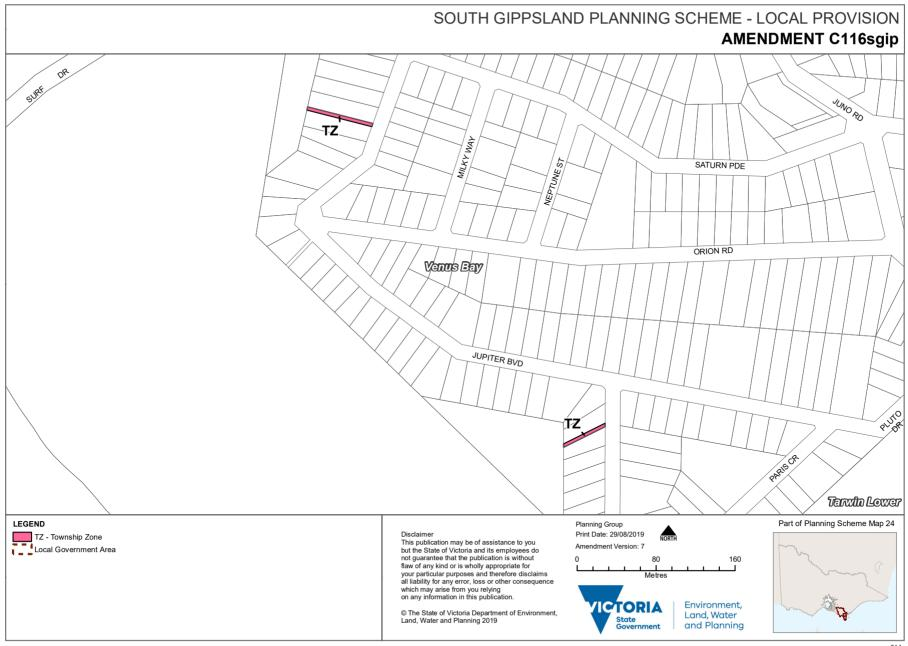


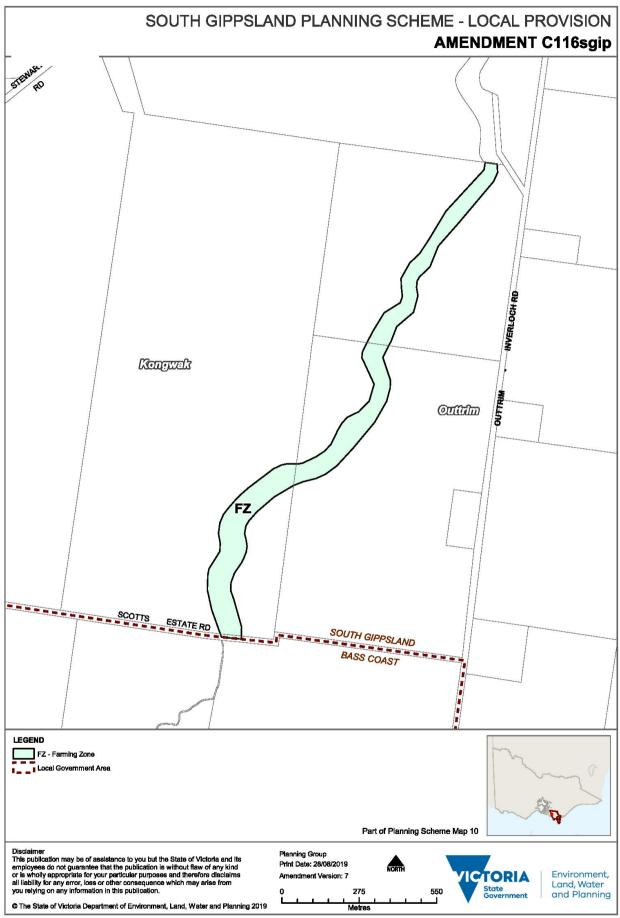


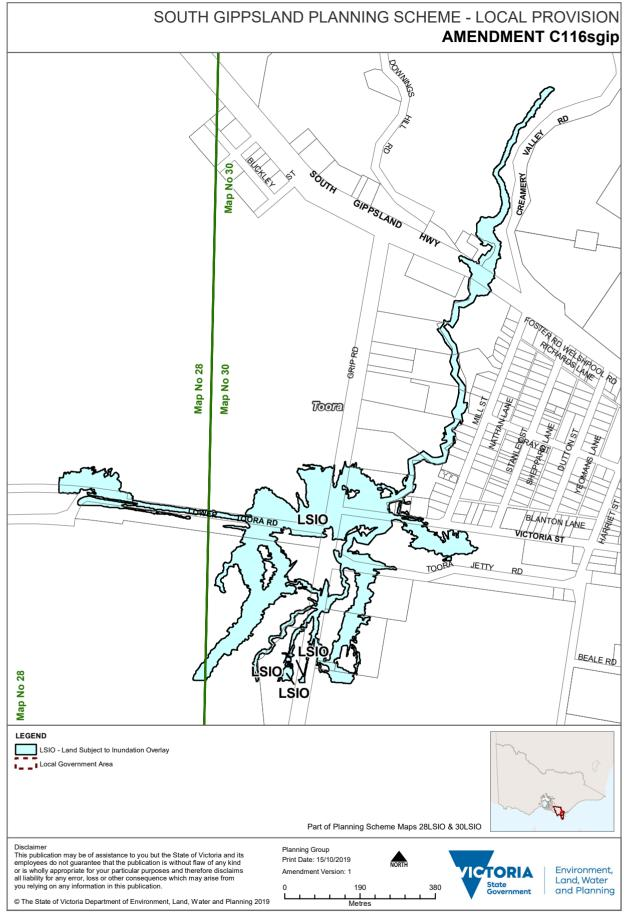












Planning and Environment Act 1987

SOUTH GIPPSLAND PLANNING SCHEME

AMENDMENT C116

INSTRUCTION SHEET

The planning authority for this amendment is the South Gippsland Shire Council.

The South Gippsland Planning Scheme is amended as follows:

Planning Scheme Maps

The Planning Scheme Maps are amended by a total of 18 attached map sheets.

Zoning Maps

 Amend Planning Scheme Map Nos. 6, 7, 10, 12, 13, 14, 15, 18, 24, 28, 31 & 33 in the manner shown on the 15 attached maps marked "South Gippsland Planning Scheme, Amendment C116sgip".

Overlay Maps

2. Amend Planning Scheme Map Nos. 1LSIO, 6LSIO, 28LSIO & 30LSIO in the manner shown on the 3 attached maps marked "South Gippsland Planning Scheme, Amendment C116".

End of document