
KORUMBURRA COMMUNITY HUB - LANDSCAPE WORKS



01 LOCATION PLAN

NTS

DRAWING SCHEDULE

19258 L000	COVER PAGE
19258 L001	OVERALL LANDSCAPE PLAN
19258 L101	EXISTING CONDITIONS PLAN 1
19258 L102	EXISTING CONDITIONS PLAN 2
19258 L201	MATERIALS, SURFACES & FINISHES PLAN 1
19258 L202	MATERIALS, SURFACES & FINISHES PLAN 2
19258 L301	GRADING, DRAINAGE & SURFACES PLAN 1
19258 L302	GRADING, DRAINAGE & SURFACES PLAN 2
19258 L501	SETOUT PLAN 1
19258 L502	SETOUT PLAN 2
19258 L601	PLANTING PLAN 1
19258 L602	PLANTING PLAN 2
19258 L801	LANDSCAPE DETAILS 1
19258 L802	LANDSCAPE DETAILS 2
19258 L803	LANDSCAPE DETAILS 3

SCHEDULE OF LANDSCAPE WORKS

EXTENT AND SITE CONTEXT



SE

ST1

W1

W2

Extent of Works Extent of area to be demolished or cleared. To be co-ordinated with project manager.

PAVEMENTS AND SURFACES

PAV1		Paving Type 1 Coloured Concrete - Exposed Aggregate Finish
PAV2		Paving Type 2 Standard Grey Concrete - Broom Finish
PAV3		Paving Type 3 20mm Granite Screenings
PAV3		Paving Type 4 - Asphalt Pavement to match Little Commercial Street treatment
GB1	+ + + + + + + + + + + + + + + + + + +	Garden Bed Type 1 Preparation, Imported Topsoil, Mulch & Plants
L1		Lawn Type 1 - 100mm depth Imported Topsoil & Turf
L2	¥ ¥ ¥ 4 4 4 4 4 4 4 4 4 4 4 4	Lawn Type 2 - Existing grass to be retained and protected.
TREE	PLANTING	
	2 +	Proposed Advanced Tree as detailed and specified.
		Existing tree to be retained and protected

Existing tree to be retained and protected Tree protection zone shown (TPZ) WALLS AND EDGES Steel Edging

> Concrete Steps 300mm treads, 150mm risers

Insitu Concrete Retaining Wall _____

Insitu Concrete Kick Kerb

DO NOT SCALE - USE WRITTEN DIMENSIONS ONLY

Agenda - 26 August 2020

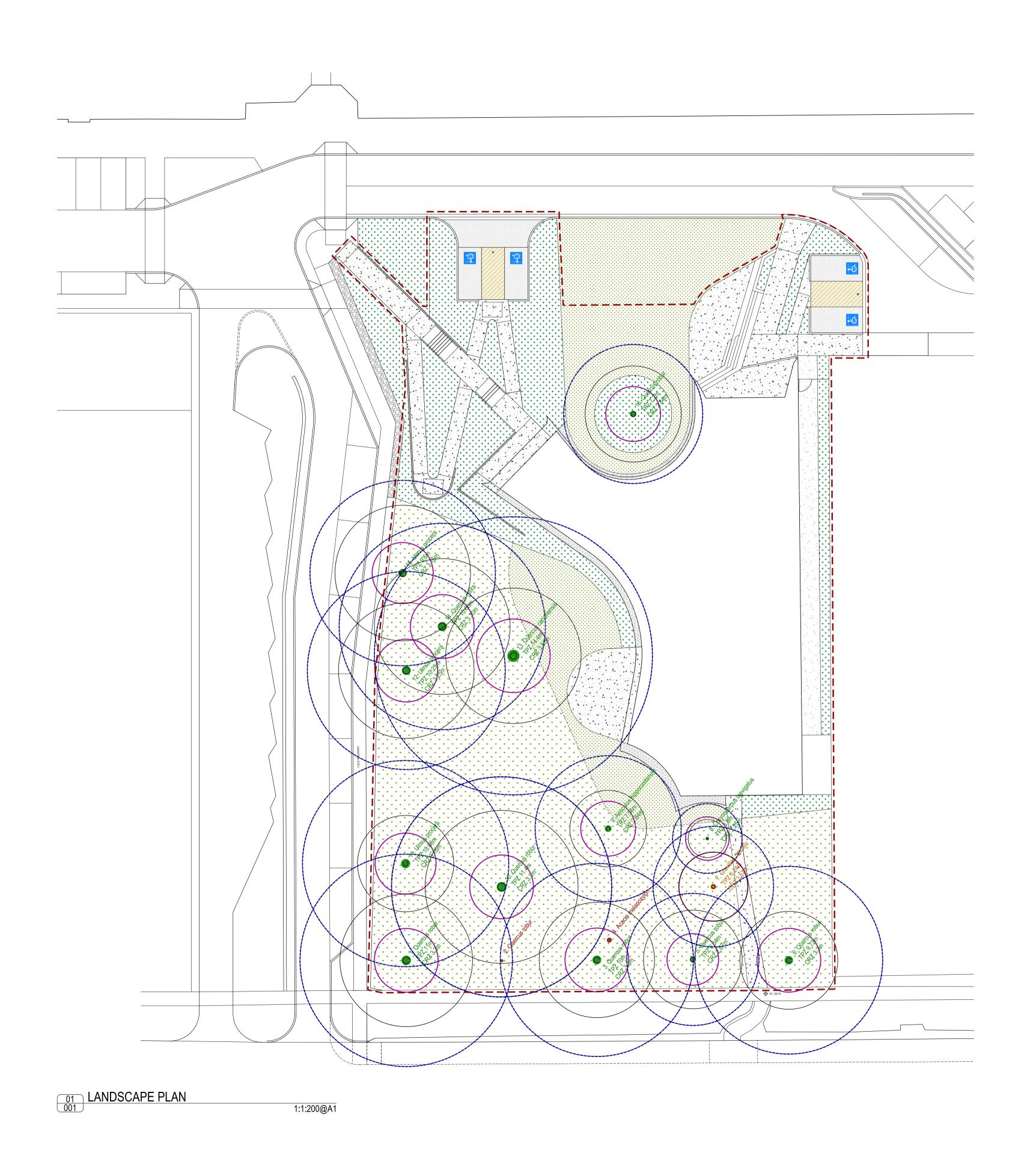
WARNING: Beware of underground services. The location of underground services are approximate only, and the exact location of all services should be proven on-site.

NOTES:

1. All setouts shall be checked and approved on site by the superintendent prior to construction. Any discrepancies shall be immediately reported to the superintendent, who shall issue further instructions. Service locations shown are indicative only. Locate all services on site prior to any excavation or planting, and protect same during constructions. 4. Relocate trees to minimum 0.5m from service locations.

A 26.03.20 DESIGN [DEVELOPMENT DEVELOPMENT		PW PW			
No DATE AMENDME	NTS		AUT.			
3 Acres	00000111000100011	1	e			
CLIENT SOUTH GIPPSLAND) SHIRE COUN	CIL				
PROJECT KORUMBURRA COM	MMUNITY HUB					
DRAWING COVER SHEET						
STATUS DESIGN DEVELOPN	IENT					
PASSED / REVIEWED	APPROVED / A	NUTH. FOF	RUSE			
NORTH POINT	design PW		rawn O			
A1 NTS NTS						
	DATE P 2/04/	PLOTTED 2020				
PROJ. NO.	DWG NO.		REV.			
19258	L000		В			
© COPYRIGHT 2	019 THREE ACRES	LA				

Attachment 3.3.4

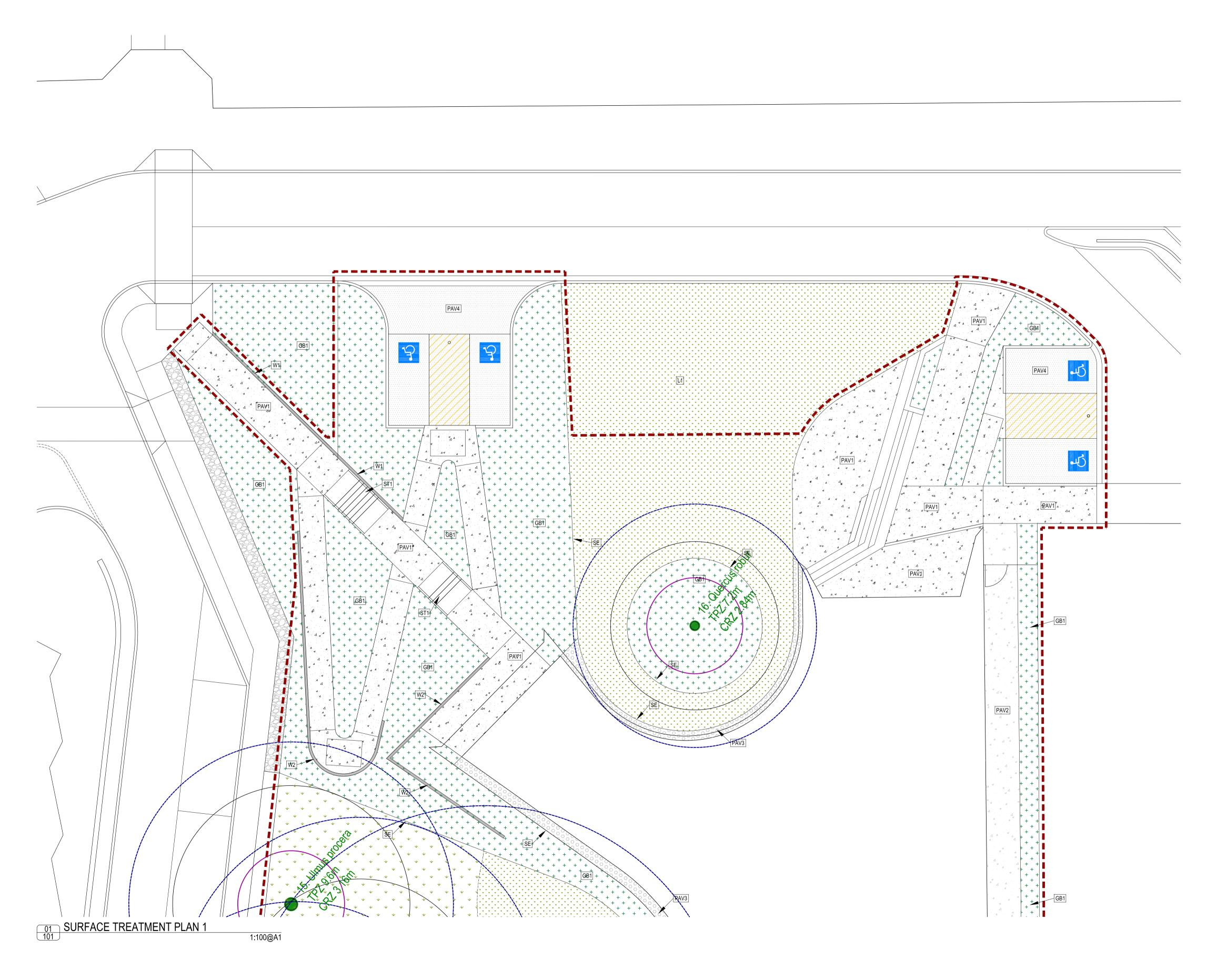


	N DEVELOPMENT N DEVELOPMENT MENTS		PW PW AUT.				
3 Acre		et D11	9				
CLIENT SOUTH GIPPSLA	ND SHIRE COU	NCIL					
PROJECT KORUMBURRA C	ommunity hu	В					
DRAWING OVERALL LANDS	CAPE PLAN						
STATUS DESIGN DEVELO	PMENT						
PASSED / REVIEWED	APPROVED	/ AUTH. FOF	RUSE				
NORTH POINT	design PW		rawn T O				
A1 1:200 A3 1:400							
	DATE PLOTTED 2/04/2020						
PROJ. NO. DWG NO. REV 19258 L001 B							
© COPYRIGHT 2019 THREE ACRES LA							

NOTES:
All setouts shall be checked and approved on site by the superintendent prior to construction.
Any discrepancies shall be immediately reported to the superintendent, who shall issue further instructions.
Service locations shown are indicative only. Locate all services on site prior to any excavation or planting, and protect same during constructions.
Relocate trees to minimum 0.5m from service locations.

WARNING: Beware of underground services. The location of underground services are approximate only, and the exact location of all services should be proven on-site.

DO NOT SCALE - USE WRITTEN DIMENSIONS ONLY



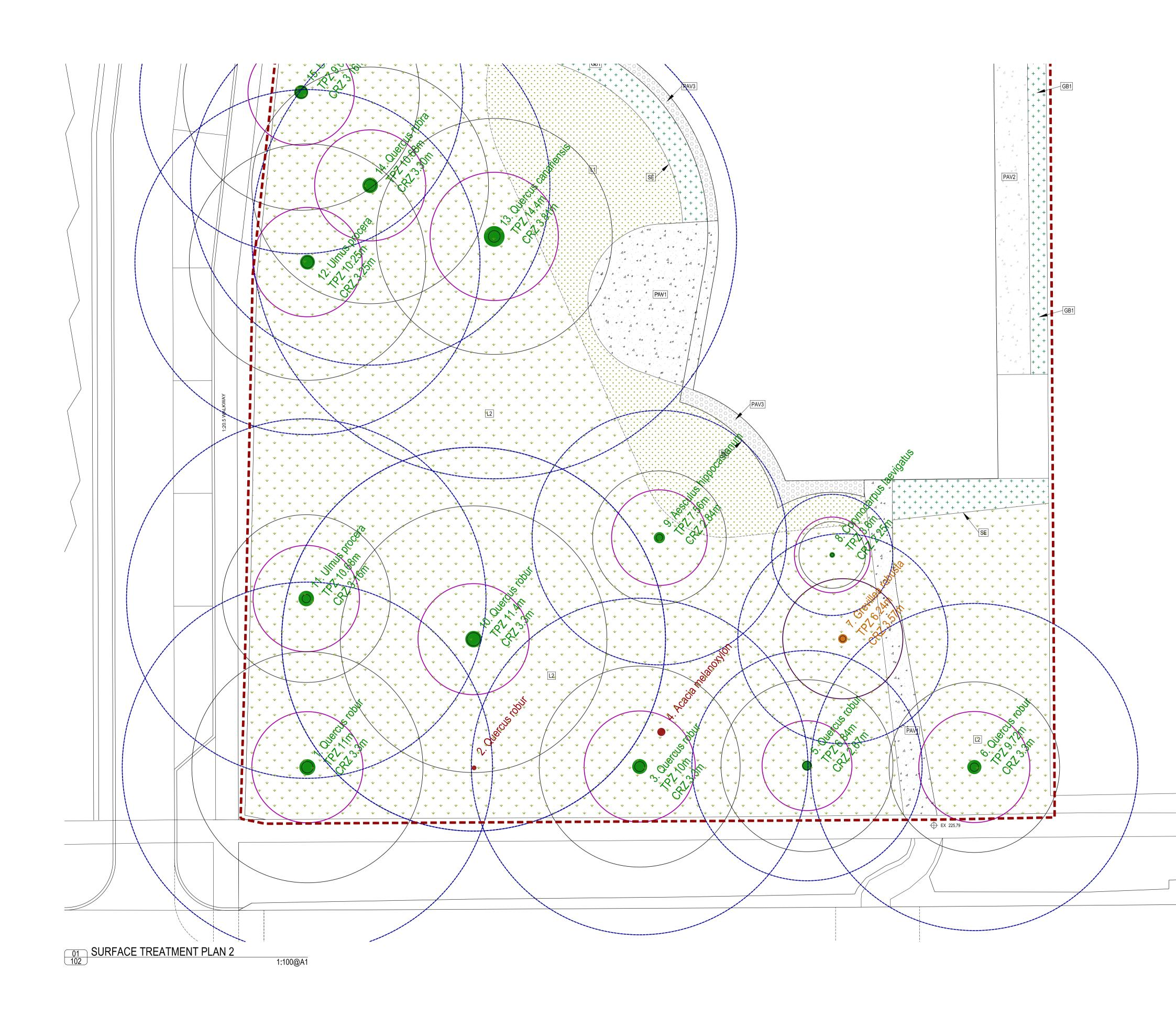
DO NOT SCALE - USE WRITTEN DIMENSIONS ONLY

WARNING: Beware of underground services. The location of underground services are approximate only, and the exact location of all services should be proven on-site.

NOTES:

 All setouts shall be checked and approved on site by the superintendent prior to construction.
Any discrepancies shall be immediately reported to the superintendent, who shall issue further instructions.
Service locations shown are indicative only. Locate all services on site prior to any excavation or planting, and protect same during constructions.
Relocate trees to minimum 0.5m from service locations.

B 01.04.20 A 26.03.20	DESIGN D	DEVELOPMEN DEVELOPMEN		PW PW				
No DATE	AMENDMEN	ITS		AUT.				
	3 Acres Landscape Architecture and Scape Architecture bio							
CLIENT SOUTH GIF	PSLAND	SHIRE COU	JNCIL					
PROJECT								
KORUMBU	RRA CON	MUN I TY HU	JB					
DRAWING SURFACE	FREATME	ENT PLAN 1						
STATUS DESIGN DE	VELOPN	IENT						
PASSED / REV	IEWED	APPROVE	D / AUTH. FC	DR USE				
NORTH PO	NORTH POINT DESIGN DRAWN PW TO							
A1 1:100 1:200								
	DATE PLOTTED 2/04/2020							
PROJ. NC		DWG N		REV.				
1925	8	L20	1	B				
© COPYRIGHT 2019 THREE ACRES LA								

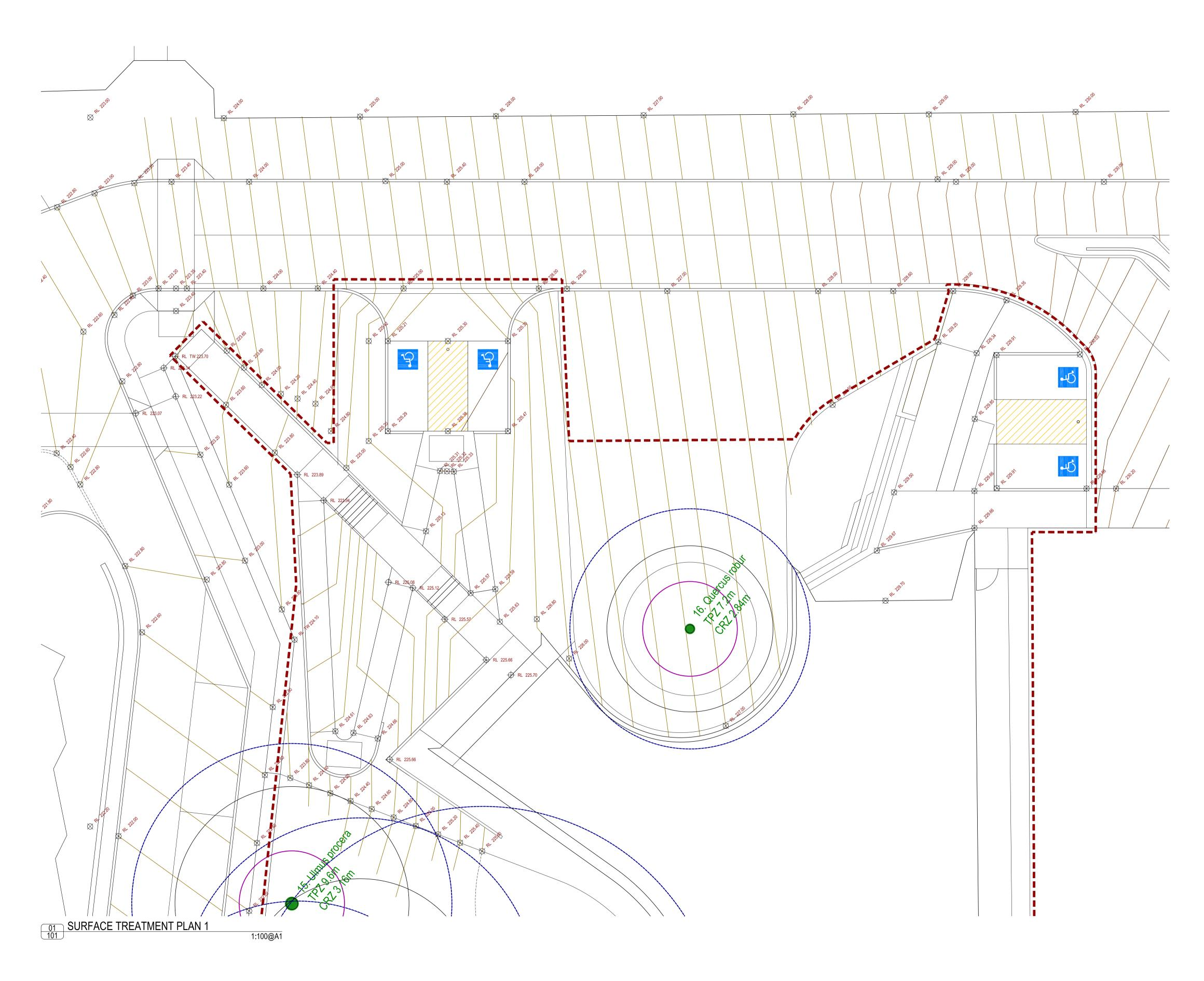


B A	01.04.20 26.03.20		N DEVELOPMENT PW					
No	DATE	AMENDME	NTS			AUT.		
3 Acres Indexape architecture Landscape Architecture								
	ient OUTH G I F	PSLAND	SH	IRE COUN	CIL			
PF	ROJECT							
K	ORUMBU	RRA CON	/ML	JNITY HUB				
		TREATM	ENT	PLAN 2				
	atus ESIGN DE	EVELOPN	1EN	Т				
	PASSED / REV	IEWED		APPROVED / A	UTH. FOR	USE		
	NORTH PO	INT		design PW	DR/ T	awn O		
	A1 1:100 1:200							
	DATE PLOTTED 2/04/2020							
	PROJ. NO).		DWG NO.		REV.		
	1925	8		L202		В		
© COPYRIGHT 2019 THREE ACRES LA								

NOTES:
All setouts shall be checked and approved on site by the superintendent prior to construction.
Any discrepancies shall be immediately reported to the superintendent, who shall issue further instructions.
Service locations shown are indicative only. Locate all services on site prior to any excavation or planting, and protect same during constructions.
Relocate trees to minimum 0.5m from service locations.

WARNING: Beware of underground services. The location of underground services are approximate only, and the exact location of all services should be proven on-site.

DO NOT SCALE - USE WRITTEN DIMENSIONS ONLY



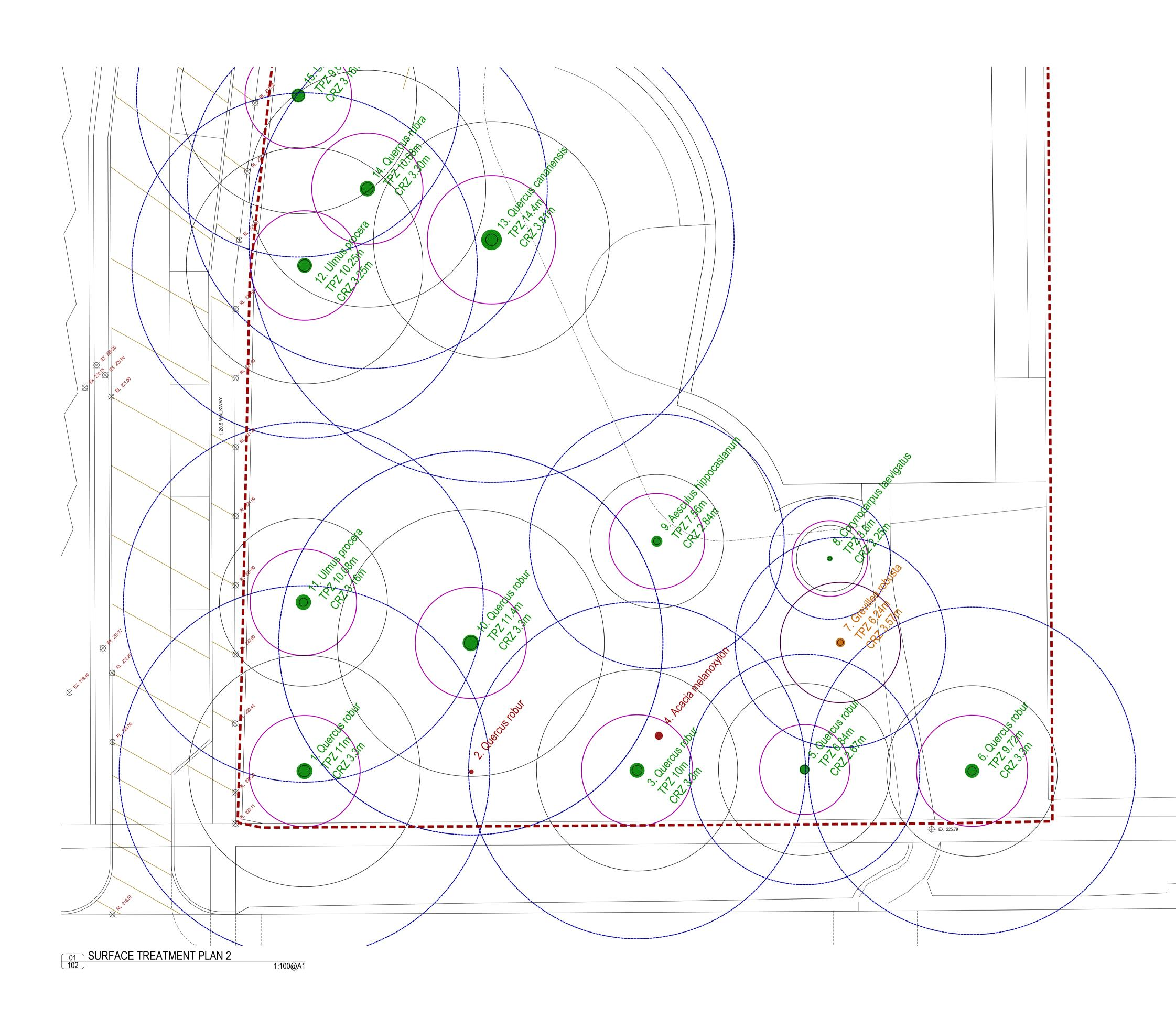
DO NOT SCALE - USE WRITTEN DIMENSIONS ONLY

WARNING: Beware of underground services. The location of underground services are approximate only, and the exact location of all services should be proven on-site.

NOTES:

 All setouts shall be checked and approved on site by the superintendent prior to construction.
Any discrepancies shall be immediately reported to the superintendent, who shall issue further instructions.
Service locations shown are indicative only. Locate all services on site prior to any excavation or planting, and protect same during constructions.
Relocate trees to minimum 0.5m from service locations.

B A	01.04.20 26.03.20			ELOPMENT ELOPMENT		PW PW	
No	DATE	AMENDME	NTS			AUT.	
	3 Acres Landscape Architecture three acres landscape architecture g19 pikgim street seddon vidoria 3011 m0437 072 038 e info@threeacres.com.au						
	IENT OUTH G I F	PSLAND) SH	IRE COUN	CIL		
PF	ROJECT						
K	ORUMBU	RRA CON	MM	JNITY HUB			
	RAWING EVELS & (GRADING	g pl	AN 1			
	TATUS ESIGN DE	EVELOPN	/IEN	Т			
	PASSED / REV	IEWED		APPROVED / A	AUTH. FOR	USE	
	NORTH PO	NT		design PW		awn O	
	A1 1:100 1:200						
	DATE PLOTTED 2/04/2020						
	PROJ. NC).		DWG NO.		REV.	
	1925	8		L301		В	
	© COPYRIGHT 2019 THREE ACRES LA						



B A	01.04.20 26.03.20			ELOPMENT ELOPMENT		PW PW	
No	DATE	AMENDMEN	ITS			AUT.	
three acres landscape architecture 3 Acres Landscape Architecture Landscape Architecture three acres landscape architecture sodon victoria 3011 m 0437 072 038 e info@threeacres.com.au							
	ient OUTH G I F	PSLAND	SF	IRE COUN	ICIL		
PR	OJECT						
K	ORUMBUI	RRA COM	ΛMU	JNITY HUE	}		
	RAWING EVELS & (GRADING	6 PL	AN 2			
-	atus ESIGN DE	EVELOPM	1EN	Т			
F	PASSED / REV	IEWED		APPROVED / /	AUTH. FOR	USE	
	NORTH POINT DESIGN DRAWN PW TO						
	A1 A3 1:100 1:200						
DATE PLOTTED 2/04/2020							
	PROJ. NO. DWG NO. REV					REV.	
	1925	8		L302		В	
C COPYRIGHT 2019 THREE ACRES LA							

NOTES:
All setouts shall be checked and approved on site by the superintendent prior to construction.
Any discrepancies shall be immediately reported to the superintendent, who shall issue further instructions.
Service locations shown are indicative only. Locate all services on site prior to any excavation or planting, and protect same during constructions.
Relocate trees to minimum 0.5m from service locations.

WARNING: Beware of underground services. The location of underground services are approximate only, and the exact location of all services should be proven on-site.

DO NOT SCALE - USE WRITTEN DIMENSIONS ONLY

Agenda - 26 August 2020

SURFACE MATERIALS



Paving Type 1 Shot-blasted Exposed Aggregate Concrete Colour to match Anston Granite Range 'Atlas' with basalt aggregate (also concrete type for steps and retaining walls)

Paving Type 2 Standard Grey Concrete Light Broom Finish



Paving Type 3 14mm Gravel Screenings Dromana Hillside Granite (Brown)



Garden Bed Type 1 Preparation, 200mm depth imported topsoil and organic mulch. Mulch: Aquamax Water Saving Mulch by Soilworx (Composted green waster and timber) or similar approved.

Lawn Type 1 - Turf Preparation, 100mm depth imported topsoil and turf. Turf: Kikuyu Eureka - Premium Village Green

PLANT SCHEDULE

Salvia 'Amistad'

Code	Scientific Name	Common Name	Installed Size	Qty
TREES				
	Quercus robur	English Oak	100L, 3.0m	
	Quercus rubra	Red Oak	100L, 3.0m	
	Quercus canariensis	Algerian Oak	100L, 3.0m	
	Quercus petraea	Sessile Oak	100L, 3.0m	
	NOUS SHRUBS & GROUNDCOVEI	DC .		
	Acacia melanoxylon	Blackwood	140mm	
	Pomaderris aspera	Hazel Pomaderris	140mm	
	Olearia argophylla	Musk Daisy-bush	140mm	
	Coprosma quadrifida	Prickly Currant-bush	140mm	
	Olearia lirata	Snowy Daisy-bush	140mm	
	Goodenia ovata	Hop Goodenia	140mm	
	Cassinia aculeata	Common Cassinia	140mm	
	Viola hederacea		140mm	
		Ivy-leaf Violet	140mm	
	Tetrarrhena juncea Lanidosporma latoralo	Forest Wire-grass		
	Lepidosperma laterale Belustichum proliforum	Variable Sword-sedge Mother Shield-fern	140mm	
	Polystichum proliferum		140mm	
	Calochlaena dubia	Common Ground-fern	140mm	
	Cyathea australis	Rough Tree-fern	140mm	
	Clematis aristata	Mountain Clematis	140mm	
	Pandorea pandorana	Wonga Vine	140mm	
BULBS				
	Hyacinthoides hispanica	Bluebell	Bulb	
SHRUB	S & GROUNDCOVERS			
	Achillea 'Terracotta'	Achillea	140mm	
	Agapanthus 'Purple Cloud'	Agapanthus	140mm	
	Agastache 'Blue Fortune'	Giant Hyssop	140mm	
	Agastache 'Sweet Lili'	Giant Hyssop	140mm	
	Echinops 'Platinum Blue'	Globe Flower	140mm	
	Euphorbia robbiae	Mrs Robb's Bonnet	140mm	
	Francoa ramosa	Bridle Wreath	140mm	
	Lavender 'Grosso'	Lavender	140mm	
	Rosemary 'Tuscan Blue'	Rosemary	140mm	
	, Perovskia atriplicifolia	, Russian Sage	140mm	
	Sedum 'Matrona'	Sedum	140mm	
	Stipa gigantea	Giant Feather Grass	140mm	
	Verbena bonariensis	Verbena	140mm	
	Nepeta 'Dropmore'	Catmint	140mm	
	Nepeta 'Walkers Low'	Catmint	140mm	
	Echinops 'Veitch's Blue'	Globe Flower	140mm	
	Salvia sylvestris 'Blauhugel'	Sage	140mm	
	Salvia 'Anthony Parker'	Sage	140mm	
	Salvia 'Amistad'	Sage	140mm	

Sage

140mm

PLANT PALETTE

Proposed Trees



Oak Forest Understorey Plants



North-facing Entry Plants





Sheltered Area Indigenous Forest Plants









Francoa ramosa

Hyacinthoides sp.



Euphorbia robbiae



Agastache Sweet Lili Stipa gigantea



Sedum Matrona





learia argophylla





WARNING: Beware of underground services. The location of underground services are approximate only, and the exact location of all services should be proven on-site.

NOTES:

1. All setouts shall be checked and approved on site by the superintendent prior to construction. Any discrepancies shall be immediately reported to the superintendent, who shall issue further instructions. Service locations shown are indicative only. Locate all services on site prior to any excavation or planting, and protect same during constructions. 4. Relocate trees to minimum 0.5m from service locations.

B A	01.04.20 26.03.20			elopmen ⁻ Elopmen ⁻			PW PW
No	DATE	AMENDME	NTS				AUT.
	3 A C Landscape	CI'ES Architectu		three acres land g1 96 pilgrim str seddon victoria m 0437 072 038 e info@threeaci	eet 3011 3		9
-	LIENT OUTH GI	PSLAND) SF	IRE COL	JN	CIL	
PI	ROJECT						
K	ORUMBU	RRA CON	MM	JNITY HL	JB		
	RAWING ANDSCAF	PE DETAI	LS	1			
	TATUS DESIGN DI	EVELOPM	ΛEN	IT			
	PASSED / RE\	/IEWED		APPROVED) / A	UTH. FOF	R USE
	NORTH PC	INT		design PW		_	awn O
	A1 A3 N/A N/A						
						lotted 2020	
	PROJ. NO	Э.		DWG N	0.		REV.
	1925	58		L80	1		В
	© 0	OPYRIGHT 2	2019 -	THREE ACRE	ΞS	LA	

DO NOT SCALE - USE WRITTEN DIMENSIONS ONLY