



# Contents

1	EXECUTIVE SUMMARY				
2	BACI	KGROUND	8		
	2.1	OUTCOMES OF THE AUDIT ESTABLISHED THAT:	9		
	2.2	IDENTIFIED BLUEPRINT WEAKNESSES	11		
3	INTR	ODUCTION	13		
	3.1	CAPITAL EXPENDITURE ACCOUNTING DEFINITIONS:	13		
	3.2	Blueprint review outcomes	14		
	3.2.1	What the Blueprint seeks to manage	15		
	3.3	Addressing the shortfalls	16		
	3.4	Blueprint Overview	17		
	3.4.1	Objective	17		
	3.5	KEY FINDINGS	17		
	3.6	BLUEPRINT OUTPUTS	18		
4	GUIE	DING PRINCIPLES	19		
	4.1	Principles	19		
	4.2	PROPOSAL EVALUATION PHASES:	23		
	4.2.1	Response options	24		
	4.3	ASSESSMENT & PRIORITISATION PROCESS WITH TIMELINE	25		
	4.4	ASSET MANAGEMENT	27		
5	CURI	RENT & FORECAST COMMUNITY PROFILE	28		
6	GRO	WTH AREAS	30		
	6.1	POPULATION FORECAST BY GROWTH AREA	31		
7	AUD	IT OF COMMUNITY FACILITIES	32		
	7.1	What are community facilities?	32		
	7.2	COMMUNITY FACILITY CLASSIFICATION (OR HOW THEY ARE MANAGED)	32		
	7.2.1	Live, Govern, Thrive	32		

	7.3	SERVICE CLASSIFICATION	32
	7.3.1	Administrative/Operational Services	32
	7.3.2	Human/Social Services	32
	7.3.3	Community and Cultural Services	32
	7.3.4	Passive and Active Recreation/Open Space Services	33
	7.3.5	Commercial Services	33
	7.4	TOWNS AND THEIR POPULATION CATCHMENTS	35
8	IDEN	TIFIED COMMUNITY FACILITY NEEDS	36
	8.1	Overview	36
	8.2	MULTIPURPOSE DISTRICT COMMUNITY HUB	37
	8.3	EARLY YEARS	38
	8.4	COMMUNITY HALLS AND MEETING SPACES	39
	8.5	HEALTH FACILITIES	39
	8.6	EDUCATION	40
	8.7	PERFORMING ARTS VENUES	40
	8.8	AGED AND DISABILITY	40
	8.9	LIBRARIES	41
	8.10	PARKS AND OPEN SPACE	41
	8.11	PLAYGROUNDS	42
	8.12	OUTDOOR POOLS	42
	8.13	Indoor Leisure Centre	43
	8.14	CARAVAN PARKS	43
	8.15	PATH AND TRAILS	44
	8.16	YOUTH SPACES	45
	8.17	Public Toilets	46
	8.18	RECREATION RESERVES.	46
Н	ow wili	THE BLUEPRINT BE RESOURCED?	50
	8.19	LINKAGES TO STRATEGIC PLANNING DOCUMENTS.	50
	8.20	FUNDING MODELS FOR COMMUNITY AND ECONOMIC INFRASTRUCTURE	51
9	REVI	EWED SGSC/COMMUNITY STRATEGIES AND PLANS	52
	9.1	Summary;	52
1(	) BEST	PRACTICE TRENDS	54
	10.1	WHY ESTABLISH SOCIAL INFRASTRUCTURE STANDARDS?	54
1:	L TRIG	GERS FOR INFRASTRUCTURE DEVELOPMENT	57
	11 1	Types of standards	57

	11.1.1	Facility Triggers	58
12	THE Q	JANTITY ASSESSMENT	59
	12.1 P	OPULATION AND CATCHMENTS	59
	12.1.1	The Population Standards	60
	12.2 T	HE TRAVEL ACCESSIBILITY ASSESSMENT	63
	12.2.1	The Travel Accessibility Standards	63
	12.3 T	HE SUITABILITY ASSESSMENT	64
	12.3.1	Building Condition Standards	64
	12.3.2	Fitness for Purpose Standards	65
	12.3.3	The Utilisation Standards	66
	12.3.4	Identifying gaps in provision (gap analysis)	66
	12.3.5	Service-based Needs Prioritisation	67
	12.3.6	Strategic Project Prioritisation	67
	12.3.7	Delivering infrastructure improvements	68
13	COMIV	IUNICATION PLAN	69
	13.1 C	ONTEXT	69
	13.1.1	Project Statement	69
	13.1.2	Stakeholders and Community	70
	13.2 P	URPOSE AND GOALS	70
	13.2.1	Purpose	70
	13.2.2	Goal	71
	13.2.3	Influence Analysis	71
	13.2.4	Principles and Approach	71
	13.2.5	Resources	71
ΑP	PENDIX 1	. LIST OF STRATEGIES AND PLANS REVIEWED	72
ΑP	PENDIX 2	. PROPOSAL APPLICATION GUIDELINES	78
ΑP	PENDIX 3	PROPOSAL APPLICATION FORM	85
ΑP	PENDIX 4	. TRIAGE 1 ASSESSMENT MATRIX NOTE:	94
ΑP	PENDIX 5	. RISK ASSESSMENT MATRIX	96
ΑP	PENDIX 6	. PROJECT SIZING AND COMPLEXITY MATRIX	97
۸ D	DENIDIV 7	OUTCOMES OF THE 2014 TO 2020 BUILDING	0.0

## 1 EXECUTIVE SUMMARY

The Blueprint for Community and Econ2omic Infrastructure (*Blueprint*) considers the utilisation of Council and community managed and owned facilities in the municipality with the aim of providing planning support for socially, economically and environmentally sustainable infrastructure for the community into the future.

The Blueprint revolves around six (6) Guiding Principles which help guide and assess all proposals. Each proposal should aim to:

### 1. Community benefit is maximised

Maximise **community benefit** by promoting access, inclusion, economic contribution and by building social connection.

#### 2. Alignment with strategic direction

Undergo strategic **community planning** to ensure the proposal aligns with Council's service and strategic direction.

#### 3. Whole of Life Costs are clear

Demonstrate **whole of life costs** and adherence to **asset management principles** to ensure community facilities are multi-functional (where possible), well maintained, well managed, fit for purpose and in the best position for the municipality.

### 4. Service and use are appropriate

Ensure the proposal meets the **level of service** and appropriate **use** of the facility so that it will meet the community's needs now and into the future, accounting for contemporary regulations and standards.

#### 5. Risk is managed

Demonstrate risk mitigation within a proposal to safeguard the future project for all concerned.

#### 6. Financial commitment is understood

Justify all **financial** aspects of a proposal with consideration of Council's whole of life responsibilities by thorough planning and business case/feasibility studies where the need is identified.

#### **Management Tools**

Four mechanisms have been developed to assist in community infrastructure planning process:

- 1. Proposal Form for community submissions
- 2. Matrix 1 Assessment and/or the detailed assessment checklist using the six principles to determine score
- 3. Project Checklist: a list of complex considerations for complex projects or those over \$100,000
- 4. Infrastructure Trigger methodology: for determining needs vs wants.

#### **General Trends**

It is clear that unmet demand from years of consultation, requests, Councillor and Officer identified needs and Strategic document outcomes has created an unresolved list of projects.

It is important to recognise that available funds for these projects, after implementing Council policy of funding renewal first via Asset Management Plans, is extremely limited and this message has not been accepted and communicated to community.

Our population is ageing and there is a gap between their needs, our renewal obligations and the unmet demand.

The well managed and funded portfolio of Council owned/operated buildings contrasts starkly with many community owned/managed facilities where volunteer labour, limited funds for renewal, evidence of building deterioration and indicators such as community grants applications for maintenance add weight to the view that there is looming predicament for many communities.

The small number of ratepayers in the municipality, relative to surrounding municipalities, and with the size of the portfolio. means that Council may be faced with some shortfall in capacity to fulfil community expectation. This may be explored in upcoming asset management plans. The outcomes of this Blueprint review support the Council Plan 2020-2024 infrastructure objectives by providing a transparent process that will assist Council "To provide the community with services and infrastructure that enhance liveability and environmental sustainability for current and future generations and to establish a long-term program for capital works, in conversation with the community"<sup>1</sup>

The Blueprint sets out a series of guiding principles, together with a proposal form, assessment, prioritisation matrix 1, assessment criteria and facility triggers, tools that will assist in guiding Council's and the Community's infrastructure decision making for the next ten years. The planning detail required for new proposals can be justified by the need to address point 9. P20 of the Council plan in that "Any new, upgrade and expansion capital work proposals in the first four years of the Long-Term Financial Plan must include a lifecycle cost evaluation that identifies the asset's construction, maintenance and operating cash flow requirements as well as the depreciation impact".

<sup>&</sup>lt;sup>1</sup> SGSC Council Plan 2020-2024 Vision P10

## 2 BACKGROUND

The Blueprint is a key action of Council's 2020-2024 Council Plan and will guide the delivery of a sustainable and equitable network of multipurpose and quality community sites located in strategic and accessible positions across the Shire. The Council plan refers "To establish a long-term program for capital works, in conversation with the community"<sup>2</sup>.

The Blueprint sets out a series of guiding principles together with a proposal form, assessment and prioritisation matrix 1 and facility triggers; tools that will assist in guiding Council and community infrastructure decision making for the next fifteen years. The planning detail required for new proposals can be justified by the need to address point 9, P20 of the Council Plan in that "Any new, upgrade and expansion capital work proposals in the first four years of the Long-Term Financial Plan must include a lifecycle cost evaluation that identifies the asset's construction, maintenance and operating cash flow requirements as well as the depreciation impact". This lifecycle cost evaluation would be in line with the proposal's complexity and cost.

The Blueprint is the culmination of an extensive review and is augmented by *Strategy and Audit for Community and Economic Infrastructure 2021-2036*. This document informs this current Blueprint review and has underpinned its development.

The *Town Community Infrastructure Audit* with accompanying maps is found in *Appendix 1* of that document.

From the *Town Community Infrastructure Audit*, over 905 community facilities and open space sites were identified within the Shire with Council owning or managing about 60 percent of these assets. Another 380 sites are either community owned, managed by the community on behalf of the Crown, or are in the private sector. The audit also highlights the role of volunteers and their significant contribution in supporting Council's and community infrastructure. There have been only small changes to the number of facilities over the past six years, although the quality has varied between Council managed sites and some community managed sites.

<sup>&</sup>lt;sup>2</sup> SGSC Council Plan 2020-2024 Vision Infrastructure P10

### 2.1 Outcomes of the audit established that:

#### Demand

There isn't a large demand for new services that require new or the extension of infrastructure (asset type); most often there is a need for renewal of existing facilities, which may involve improvements because of the age of the structures. For example, indoor stadium court sizes are often not compliant and a renewal project may increase court size and run-off area but would still be considered a renewal project. There are regular requests for smaller open space and path projects in the order of thirty per annum.

#### Consolidation

There is a need for a range of multifunction facilities that allow for the co-location of a number of existing services and functions that can operate collaboratively i.e. multifunctional hubs. This model aims to reduce the oversupply of facilities that need to be maintained, with more social connection achieved through sharing and shared resourcing. This is a sensible approach for the reasons above but also necessary when parts of the building portfolio are nearing the end of life or functionality is compromised.

### Equity

Existing non-council facilities are ageing and do not have the same level of maintenance, renewal and reinvestment as do Council owned and managed facilities, resulting in more urgent requests to community grants for condition upgrades to maintain usability and increase functionality, e.g. commercial kitchens, rooves, access, energy efficiency and structural deficiencies;

- > Some of the inequities of resourcing between Council and non-Council facilities are historical, i.e. Council has inherited some facilities where community groups have been unable to continue for a variety of reasons. There is some discussion<sup>3</sup> around equity of funding to all community infrastructure whether council managed or not. This is articulated briefly later on, suffice to say this approach would be very costly to Council and will require some innovative funding approaches, if adopted.
- Where Council owns and/or manages these facilities, the above issues can and are directly addressed through the renewal programs in the respective Asset Management Plans (AMP). Issues regarding a community managed facility can be

<sup>&</sup>lt;sup>3</sup> Local Government Act 2020

raised in a forum such as the Halls Network where Council can recommend some avenues for financial relief e.g. Community Grants.

#### Volunteers

The number of facilities for the size of the municipality's population continues to place a large time/organisational/financial burden on the community, sometimes resulting in the loss of volunteer support and burn out;

Forecasts indicate an ageing population in some areas of the municipality and an increase in children and families in some of the larger towns. Planning for infrastructure should reflect these demographic changes.

The existing community infrastructure has developed organically over the past 120 years of settlement. Retro-fitting infrastructure to meet current 'urban standards' will always be problematic and generally inappropriate for the municipality given the low population/high facility ratio and the large number of sites that already exist. There are some unpopular and difficult decisions to be considered when planning for future community needs.

A facility trigger model has been developed (chapter 13) to assist in understanding the demands on community infrastructure that is managed and/or owned by Council. The example applies a set of criteria to the asset types using town/catchment population, population facility trigger, population capacity estimates for any infrastructure renewal and extension, all of which are to be accompanied by a business case justifying a proposal whether by Council or the Community.

There have been many successes from the original Blueprint, these are described in greater detail in Appendix 9 'Outcomes from the Blueprint Community facility actions.

- Sport and Recreation Infrastructure Strategy 2021-2036 has been completed;
- Planning for infrastructure in coastal towns include the Venus Bay Precinct plan and several others are in progress like the Foster Structure Plan 2021;
- Community networks are mature and functioning well as community forums
- Trail construction works have started on the Leongatha/Korumburra to Nyora sections of the Great Southern Rail Trail (GSRT). Council now has management of the whole of the GSRT from Nyora to Welshpool. The extension proposal from Welshpool to Alberton has been secured in conjunction with the Wellington Shire;
- Paths and Trails strategy reviewed and adopted in 2018. It should be reviewed in 2022;

- Korumburra Community Hub planning is close to finalisation;
- Significant upgrades to several key skate parks.

## 2.2 Identified Blueprint weaknesses

Since 2014, the Blueprint has evolved in response to Council and community expectations and needs. The original Blueprint was successful in providing some actions, guiding principles and key directions. These were generally adopted by staff in the infrastructure planning process, however they are not widely recognised by the community.

Several key shortfalls in Blueprint 2014 were identified: -

- There was no process or method available to allow for a fairer, consistent and more transparent assessment of proposals.
- No method of prioritisation of the proposals.
- Projects had limited analysis prior to listing in the either unfunded project list or capital works program
- There was no single avenue for projects to enter Council which resulted in an inefficient and at times uncoordinated results.
- There is no single point of reference for the 'Project list 'with many of these un-costed items listed in several inform lists.
- No combines understanding of upgrade, extension and new requests for limited Council funds.

The points above have come into focus since the original document was written primarily because of a lack of a cohesive process to manage the ever-growing un-funded capital works list. To address these shortcomings, the guiding principles have been modified together with development of several management tools have been proposed.

- 1. Similar to the Community grants process, a proposal form (see Appendices 2 & 3) has been developed as a conduit to help address the random nature in which projects are received by Council. It is recommended that this form be available to the community with aim of eliciting as much information about any proposal early or at its inception. The completed proposal form can be used to inform any Council or Community strategic document.
- 2. Prioritisation Matrix 1: Proposals listed in a strategic document are then passed through a one-tier assessment and prioritisation process that allows: -
  - 2a. proposals under \$100,000 to be quickly assessed and prioritised using Matrix 1 for

possible inclusion in the capital works budget or returned for more information, decline proposal or advocate.

2b. More complex proposals and those over \$100,000 are to be assessed in a more thorough manner by using Matrix 1 and the accompanying detailed assessment criteria checklist before being prioritised into the major or 4 years capital works budget program, being in an adopted Council plan or strategy and then via recommendation from the Community Infrastructure Advisory Committee (CIAC) to Council.

## **3 INTRODUCTION**

In the Council Plan 2014, the South Gippsland Shire identified the need "To develop an integrated planning approach for the location of social community infrastructure in townships and villages in South Gippsland, to ensure it is located in areas where it is most appropriate for future growth of the Shire". This view has not changed in the intervening years, the current Council plan reinforces this approach.

Infrastructure planning can help local government to:

- provide greater certainty to the local community and investors about its expectations for the future form of development in its activity centres
- manage change to ensure activity centres are attractive, vibrant areas to live, work and shop
- ensure economic and social vitality of the area
- make best use of council resources and focus council investment to best serve the community.

## 3.1 Capital Expenditure Accounting Definitions:

#### Maintenance:

Expenditure on an asset that maintains the asset in use. It can be either breakdown or routine maintenance.

Examples: Fixing broken weatherboard on a building, repairing a single pipe in a drainage network or a pothole in a road.

- **Renewal:** Substantial reconstruction or replacement of an existing asset or components of an asset such that the level of service is not changed or the original service level is restored.
- Examples: demolition of a building and replaced with same (including if updated only on compliance grounds: toilet design because of regulations; resurfacing an oval; re-sheeting roads, resurfacing roads, replacing pipes with pipes of the same capacity.
- **Upgrade:** Construction of part of an existing asset or a single component of an asset such that a new service or an expanded or higher level of service is provided over that which previously existed at that location. *Examples: building extension that does not increase user no's; drainage augmentation projects; widening a sealed area of an existing road, unsealed road changed to sealed road; replacing drainage pipes with pipes of greater capacity,*
- **Expansion:** Construction of an asset or a component of an asset where the level of service is expanded so it can now service more customers over that which previously existed at that location

or extends the physical building footprint. Examples: an extension so that a Maternal and Child Health Service can now operate in a new wing at a Pre-school; Basketball courts are expanded from 1 to 2 courts resulting in more patronage. A new preschool building in another location. Building extension that increases capacity or another service.

• New: Construction/Gifting of complete assets such that a new service is created that did not previously exist. Examples: Construction of a new Motocross facility and track where none exists in the municipality; Electric vehicle charging stations; Equestrian facility where Council had never had a facility. This should be a rare category – local government is unable to fund much that is actually 'new'.

This Blueprint review considers the utilisation of Council and other community managed and owned facilities in the Shire with the aim of providing support for socially and economically sustainable infrastructure into the future.

This is considered in context of the data from the *Strategy and Audit for Community and Economic Infrastructure 2021-2036* that shows Council currently owns and/or manages over 525 community facilities with the community owning and/or managing over 380 sites.

Council recognises the importance of maximising the use and the capacity of existing facilities and developing multi-purpose spaces in the future in order to provide best value for its investment. It acknowledges the role of volunteers and their significant contribution in supporting the Community's and Council's social infrastructure.

## 3.2 Blueprint review outcomes

Since 2014 the Blueprint has evolved in response to Council and Community expectations and needs. This 2020 version includes some management tools determined by Council as critical to the continued development of community infrastructure management. The original Blueprint was successful in providing some actions, guiding principles and key directions, these were generally adopted by staff in the infrastructure planning process, however they are not widely recognised by the community.

Several key shortfalls in Blueprint 2014 were identified: -

- There was no process or method available to allow for a fairer, consistent and more transparent assessment of proposals, resulting at times in community expectations being unfairly raised.
- No method of prioritisation of the assessment results.
- Projects had limited analysis prior to listing in the either unfunded project list or capital works program.
- There was no single avenue for projects to enter council which resulted in an inefficient and at

times uncoordinated results.

### 3.2.1 What the Blueprint seeks to manage

Renewal projects are mostly derived from Asset Management Plans developed for each asset groupings and are therefore not directly relevant nor included in the Blueprint assessment and prioritisation processes.

The facilities considered in the Blueprint review include: -

- Multipurpose District Community Hub
- Community Halls and Meeting Spaces
- Health Facilities
- Education
- Performing Arts Venues
- Aged And Disability
- Libraries
- Parks and Open Space

- Playgrounds
- Outdoor Pools
- Indoor Leisure Centre
- Caravan Parks
- Path And Trails
- Youth Spaces
- Public Toilets
- Recreation Reserves

The above shortfalls have come into focus since the original document was written primarily because of a lack of a cohesive process that would allow a fair and transparent management of the ever-expanding unfunded capital works list. The discretionary amount available for Blueprint projects (buildings, structures and open space, refer to the list above) is equivalent to 1.5% of the annual capital works budget of Council. Although important to communities, the reality is there is a disproportionate time that Council Officers spend on discretionary amounts which detracts from major work of renewal planning through the asset management plan process.

At the current level of capital works discretionary budget allocations, it would take a minimum of 24 years to clear the current unfunded capital works list for buildings, recreation reserves, parks etc, this estimate does not take into consideration new proposals that are requested by the community almost daily.

## 3.3 Addressing the shortfalls

The responses to the above issues are what forms this current iteration of the blueprint and represents some significant changes to the way Council approaches project adoption, planning and management. Due to the demand for infrastructure proposals from the Community, coupled with a very limited discretionary budget, several tools have been developed to address manage the capital works proposal list:

- For proposal input, similar to the Community grants process, a *Proposal Application Form* (see Appendix 2) has been developed to help address the random nature in which projects are received by Council. It is recommended that this method will be available to the community with aim of eliciting as much information about any proposal, early at its inception. The proposal can be directed to a community forum or Council strategic plan submission and be accepted if it meets Council's core services and strategic direction. The proposal application can be used as a tool to inform any Council or Community strategic document. Once in an endorsed plan, the proposal moves to the next stage described below. Advancement, however, is not necessarily an indicator of success. A proposal will be listed and ranked for Council consideration and available discretionary funding.
- Proposal Assessment Matrix 1 (Appendix 4): An assessment process, firstly an initial assessment matrix for proposals under \$100,000 (and standard projects) for minor capital works and secondly a detailed assessment criteria checklist (Appendix 5) that expands the criteria from the first triage, this stage reflects all the considerations that occur when assessing a new proposal over \$100,000 and/or is a complex project. The assessment criteria checklist can also be used for more detailed or nuanced scoring if required. These criteria have been garnered from lengthy discussions with staff and grouped according to the Guiding principles. Although many of the values assigned to the criteria are and will be open to debate, they have arisen from many years of accumulated experience and benchmarked against best practice in the industry.
- Prioritisation; results from sorting those that achieve the highest weighted score to the lowest in
  the first matrix. However, care must be taken to ensure small communities are not swamped by
  the larger ones. A geographic spread of projects can be reviewed if required, sorting by location
  can ensure there is a range of projects by area and/or community size if needed.
- Costing estimates; early in the proposal, the costings are preliminary estimates. As the proposal
  is developed, more detailed costings can be determined. Prioritisation by cost has not been
  included partly to ensure low cost proposals are not lost to the more expensive and that all are
  assessed on their relative community benefit merits. Prioritisation by cost is not emphasized in

this document but sorting by cost can allow projects within a dollar range to be seen more easily, given a time frame and be advanced for annual consideration

Any extra documentation that is deemed necessary particularly from the assessment criteria checklist review, such as feasibility studies can be recommended to Council for the proposal to be taken further. These need to be scoped using the assessment criteria as a minimum reference, to be managed by Council's Infrastructure Planning Department.

The 2014 -2019 Blueprint document provided infrastructure triggers to support and guide officers when determining infrastructure need in the community. This approach has been further refined in this review by providing an assessment tool that ties estimated population user data with agreed user capacity numbers. As this approach uses several variables and it is important that they determined and set by those with the most experience within the organisation and should reviewed regularly to best reflect best practice and the reality in the field. These are described in detail chapters 12- 14.

### •

## 3.4 Blueprint Overview

## 3.4.1 Objective

#### The Community and Economic Infrastructure Blueprint will deliver

- A consistent, equitable and transparent cross organisational approach to infrastructure planning to ensure that adequate infrastructure is being provided to meet community demands and funds are allocated accordingly.
- Closer integration and alignment between the community, service planning, the capital works program and asset management.
- Process driven approach that ensures we are making data driven and evidence-based decisions consistently.

## 3.5 Key findings

#### Key Findings that guide the direction of the Community and Economic Infrastructure Blueprint

- Community infrastructure improvements should be driven by community needs and service priorities
  as articulated by the guiding principles and facility triggers within the limited budget constraints.
- 2. Decisions will be data driven, based on reliable and consistent evidence.
- It should be a strategic and municipal wide view of the community infrastructure needs, opportunities and potential solutions, spatial and long term in approach. The Community Infrastructure Advisory Committee has to be convened to promote this view.

- 4. Infrastructure improvements should be developed through a collaborative approach between the community, service areas, asset managers, and other relevant stakeholders.
- 5. All proposals that are identified as Upgrade, Extension or New asset items must be set out in the *Proposal Application form* and submitted through a Council strategic document or via the annual budget process. Other proposals considered renewal should be addressed in the Council internal renewal program through asset management plans.
- 6. All proposals will be assessed and prioritised through the lens of the Blueprint guiding principles, a clearly defined, transparent process that includes being identified in a Strategic, Community or Council document and assessment will be overseen by Council's Community Infrastructure Advisory Committee (CIAC) which will make recommendations to Council on an annual basis.
- 7. Revisit the function of Council-owned single use facilities in partnership with the community because of the inefficiencies and cost to community they bring.
- 8. Focus Council's capital investment in the major growth towns of the Shire by consolidating existing community infrastructure in those towns.
- Support the development of smaller multi-purpose social infrastructure projects in smaller towns, villages and hamlets through the development of a business case which also includes funding sources.
- 10. Community hubs will incorporate a range of compatible groups and functions, be designed with ultimate flexibility in order to cater for more than one concurrent activity and may incorporate a commercial component.
- 11. Plan for the potential future growth areas such as Nyora and the Coastal towns.

## 3.6 Blueprint Outputs

### Successful implementation of the Community and Economic Infrastructure Blueprint process will deliver

- Clear statement of infrastructure priorities over 1, 1-4 and-4-10-year timescales, including improvement options that are strategically aligned and that support the community's changing and growing needs.
- Decisions based on an appropriate level of information, taken within an overall Portfolio or program position.

## **4 GUIDING PRINCIPLES**

The following six principles will guide the planning, building, refurbishment and redevelopment, acquisition and sale of community facilities and open spaces across the South Gippsland Shire. In order to be eligible for consideration as part of Council's Capital Works Program, the proposal must demonstrate it meets a number of the following principles.

## 4.1 Principles

The following six (6) new principles help guide and assess all proposals. Each proposal should aim to:

#### 1. Community benefit is maximised

Maximise **community benefit** by promoting access, inclusion, economic contribution and by building social connection.

#### 2. Alignment with strategic direction

Undergo strategic **community planning** to ensure the proposal aligns with Council's service and strategic direction.

#### 3. Whole of Life Costs are clear

Demonstrate **whole of life costs** and adherence to **asset management principles** to ensure community facilities are multi-functional (where possible), well maintained, well managed, fit for purpose and in the best position for the municipality.

### 4. Service and use are appropriate

Ensure the proposal meets the **level of service** and appropriate **use** of the facility so that it will meet the community's needs now and into the future, accounting for contemporary regulations and standards.

#### 5. Risk is managed

Demonstrate **risk** mitigation within a proposal to safeguard the future project for all concerned.

### 6. Financial commitment is understood

Justify all **financial** aspects of a proposal with consideration of Council's whole of life responsibilities by thorough planning and business case/feasibility studies where the need is identified.

Each Principle has its accompanying assessment criteria which are used to guide, score and prioritise each proposal. The First triage uses the criteria as a guide to scoring out of 10, these scores are then weighted to achieve a score out of 100. In the second triage the criteria are scored individually resulting in a weighted score of greater depth and complexity, this stage would usually be applied as checklist to proposals over \$100,000 or of greater complexity.

The weightings are open to discussion and review as Council and community values and expectations shift

with time.

Table 1 Guiding Principles Explanations

Principle (What)	Assessment Criteria (How)	Why		
Principle 1  Community Benefit	<ul> <li>Multi-Purpose and Flexible</li> <li>Community Benefit (direct and indirect)"</li> <li>Participation</li> <li>Proximity/Driveability</li> <li>Social Connection</li> <li>Access</li> <li>Public Consultation</li> <li>Portfolio Balance</li> <li>Environmental Impact</li> <li>Missing Out</li> <li>Partnerships</li> <li>Financially Sustainable</li> </ul>	Maximise community benefit (social, economic, and environmental). The underlying aim of any infrastructure /open space proposal is to provide short-medium and long-term benefits to the community This is best achieved by listening to the community and responding by providing transparent and fair assessments of any proposal.		
Principle 2:  Planning	<ul> <li>Demographics</li> <li>Catchment/Seasonal variation</li> <li>Service demand</li> <li>Clear relationship to strategic importance /council plan</li> <li>Meets blueprint ratios</li> <li>Capital works business case LTFP reference</li> <li>Documented evidence</li> <li>Further research required</li> <li>Land owner consent</li> <li>Group permission evidence</li> <li>Alternative options</li> </ul>	Documented evidence is required for any proposal (non-renewal).  Every project that is accepted for Blueprint assessment must be articulated in either an adopted Council or Community strategy, an agreed community plan or it will not be considered for Blueprint assessment and prioritisation for consideration in the Council capital works budget.  Examples include: - Structure Plans Urban Design Framework Raise up Community Plan		
Principle 3: Proposal Basics	<ul> <li>Asset Management/Maintenance</li> <li>Timely Delivery</li> <li>Asset Integration</li> <li>Ancillary Asset Components</li> <li>Amenity Value/Built Environment</li> <li>Optimisation</li> <li>Site Suitability</li> <li>Code Adherence</li> <li>Unintended Consequences/Negative Impact</li> </ul>	Renewal and Maintenance is funded without question through existing budget process' e.g. individual AMPs  Note: Upgrade and Expansion are funded from remaining discretionary budget after proposals work their way through  Blueprint Evaluation Criteria and prioritised into the capital works budgets  Relevant legislation and regulations need to be identified early in the B/P process, a legislative requirement may push a		

Principle (What)	Assessment Criteria (How) Why			
		proposal forward but may prevent a proposal from proceeding without review		
Principle 4  Service	<ul> <li>Future Utilisation</li> <li>Hierarchy of Importance</li> <li>Levels of Service</li> <li>Functionality</li> <li>(Mandatory or Discretionary)</li> </ul>	To ensure community infrastructure is designed and managed to make best use of existing facilities, where appropriate, before embarking on any upgrade or expansion  New facilities are only planned and delivered where they meet gaps in infrastructure.		
Principle 5: Risk	<ul> <li>General Risk</li> <li>Financial Risk</li> <li>Reputational Risk</li> <li>Safety</li> <li>Environment Risk</li> </ul>	Layers of risk are assessed to ensure that facilities are safe and that the community and Council are not exposed to legal, environmental or reputational risk		
Principle 6:  Finance	<ul> <li>Financially Sustainable</li> <li>Economic Impact</li> <li>Identification Funding</li> <li>Likelihood of Funding</li> <li>Expenditure</li> <li>Impact on LTFP</li> <li>Economy Business</li> <li>Life Cycle Costing</li> <li>Cost Benefit Ratio</li> </ul>	A financial assessment or business case is undertaken on proposals to determine the viability of the project and value for money.  Consideration is given to the broader economic effect of the project on a local community.  Life-Cycle costing and its implications is an important component of any proposal.		

## 4.2 Proposal Evaluation Phases:

There is a basic assessment matrix 1 and an assessment criteria checklist and two pathways (Table 3 below) by which a proposal can be budgeted for in the Councils capital works. Proposals using either pathway can achieve prioritisation & ranking through Matrix 1 and/or the assessment criteria checklist.

Table 2 Proposal Capital works pathways

Pathway 1:	Pathway 2:
Community Project – Upgrade, Extension or	Council Strategy Submission or s223 process
New	
Complete Proposal Application Form	Advertise for submissions for relevant strategy
	or alternatively for a s223 (or equivalent)
	submission for the annual budget
Submit to Annual Community Plan/Update Process	Complete Proposal Application Form
FIOCESS	
Proponent is sent correspondence either No or yes with information sheets	Liaison with Project Manager and assign Project No.
Liaise with Community Strengthening Officer	Added to list of proposals
and assign Proposal No.	
Community votes on all proposals –	Initial matrix 1 triage on Proposals
Priority: Green/Orange/Red	
Initial Matrix 1Triage occurs on Green projects	Score/Rank/Prioritise all submission proposals
	Community Infrastructure Advisory Committee
	determines suitability
Score/Rank/Prioritise all community plan	More information may be sought on proposal
proposals. Community Infrastructure Advisory	from submitter.
Committee determines suitability	
More information on proposal required from	Decide Projects if Under \$100,000 or Simple,
submitter	Matrix 1
	If over \$100,000 or complex, = Matrix 1 and
	assessment criteria checklist
Decide Projects if Under \$100,000 or Simple	Adopt Strategy
Matrix 1	
If over \$100,000 or complex = Matrix 1 and	
assessment criteria checklist	
List in Prioritised Project Ranking	Feedback into Evaluation Matrix 1
Ranked and Prioritised for funding	List in Prioritised Project Ranking

### blueprint for community and economic infrastructure 2021-2036

Projects proceed to Feasibility if required	Ranked and Prioritised
Following Feasibility, re rank	Projects proceed to Feasibility if required
	managed by the Infrastructure department
Committee assess proposal and endorse project with available funds	Following Feasibility, re rank through Matrix 1
	CIAC will assess proposal and endorse project
	with available funds or placed in longer term
	budgets

### 4.2.1 Response options

It is recommended that once a proposal has been forwarded seeking council funding, the response may take one of the following four options using a generalised template modified to reflect the request.

- Advocate: Council will act as an advocate for the proposal with other bodies. Usually this occurs with Council or Senior Management approval
- Grants: There are alternative funding sources available via grant submissions
- No involvement: Council will not be involved with the proposal (with explanation)
- Receive information pack and application form: This approach asks the proponent to explain the proposal in sufficient detail to ensure a fair and transparent assessment and prioritisation.

### 4.3 Assessment & Prioritisation Process with Timeline

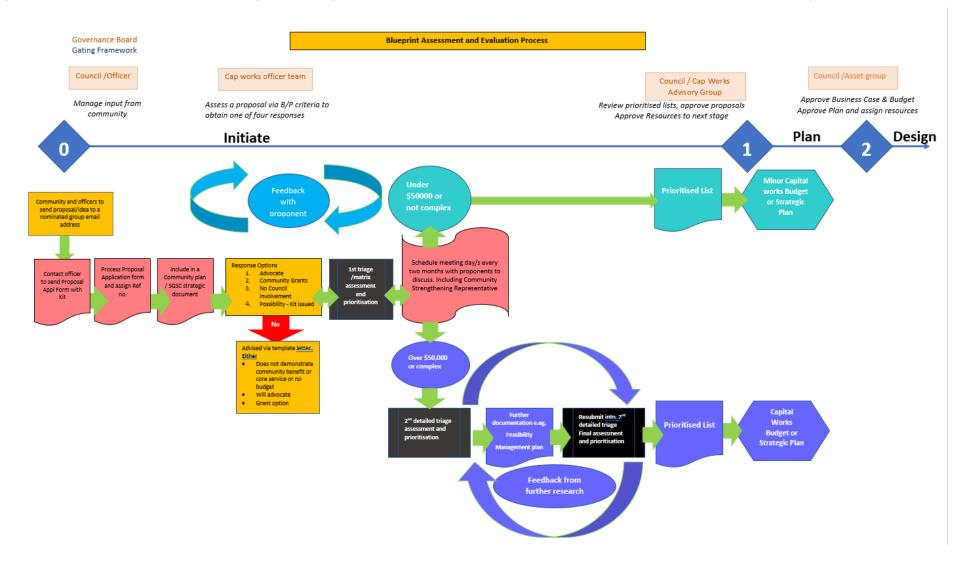
The figure below highlights the capital works proposal process through Council with the corresponding timeframes: At this point the Community Infrastructure Advisory Committee (CIAC) will review all proposals and makes recommendations for budgeting. The table in the bottom right hand corner indicates where a proposal may be funded depending the dollar value and project complexity (complexity indicates the level of resources a project might require for completion).

All-channels-use-same-Proposal application form for their submission.  $\P$ Anytime Submit-proposal | Continuous-feedback and consultation with stakeholders Consultation with Community to determine proposal-listing in strategic documents. Sufficient details are provided. There is a reasonable-level of clarity and definition. Doesn't duplicate an existing proposal, provides a net-benefit, and aligns with strategy. Evidence of stakeholder support and funding availability. Meets minimum-criteria for assessment Input·into·strategic·plan¶ Evaluate against Asset, Community Benefit, Financial, Risk and Service criterion:—benefits, assessment measures, and high:level costing and resource availability ¶ Submit-Council-Report for Approval of recommendations Proposal·Evaluation Agree-Funding Establish priority rating against within Portfolio/program. Align with strategic intent and capability. & Resourcing Model¶ Prioritise Include in and Adopt Budget ¶ Select-Proposals-for implementation Allocate-Strategic-reference¶ Capital /-Infrastructure Program-July-of-new-F.Y. Scale·project·proposal·and·establish-pathway·for·implementation.¶ **Program**¶ Management Scale Delivery Key characteristics Project Delivery scope¶ Focus on few strategic actions and requires few Focused 9-12 Months resources or implementation items. May be community led and delivered. These projects require goal setting, structured Infrastructure · Medium 12-24 Months implementation.
These projects include visioning and design, capacity Delivery Process¶ Major/ Priority 2-5 Years building, full project delivery and community Projects engagement.

These projects require long lead time planning can be Long Term Projects 5-15 years associated with future town development and major infrastructure projections in growth areas

Figure: 1. Proposal Timeline

Figure: 2. Proposal Flowchart featuring 1st Triage and 2nd checklist assessment within the Infrastructure Delivery Framework



## 4.4 Asset Management

The Proposal Flow Chart/Asset Management Framework below illustrates the relationship and process by which a proposal can be assessed, prioritised and budgeted for inclusion in a capital works program, and where it fits within the existing asset management framework,

Social Community Infrastructure Council Vision (20 years) Blueprint Social, Environmental, Economic, and **Guiding Principles** Civic Leadership Capital works proposal application **Key Policies and Strategies** Asset Management Policy **Planning Documents** (Council and Community), **Asset Management Strategy** Social Community Infrastructure Blueprint Assessment and Prioritisation **Asset Management Plans** Community **Buildings** Infrastructure Advisory Roads Open Committee infrastructure Space Council adopts Budget Long Term Capital Works Program Financial Plan **Operational and Maintenance Program** (LTFP) **Council Plan** Good Annual Plan and Annual Budget Governance SERVI Compliance and CE monitoring Annual Business Plans Staff Growth and DELIVERY **Achievement Plans** Reporting and Accountability

Figure: 3. Capital works proposal flow Asset Management Framework

## 5 CURRENT & FORECAST COMMUNITY PROFILE

- The Shire is a rural, residential and tourist area. It encompasses 3,295 square kilometres, including
  extensive coastal areas and the spectacular Wilsons Promontory National Park.
- The municipality has a resident population of 29,914<sup>4</sup> an increase of 2,402 residents from the 2011 Census. Refer to Table 4.
- Much of the rural area is used for agriculture; with dairy, beef, sheep, and snow pea farming being the main agricultural pursuits. Fishing, viticulture, forestry, and tourism are also important industries that contribute economic diversity to the Shire.
- The community of South Gippsland is a diverse and dispersed community, as is its infrastructure.
- Below is a statistical snapshot of South Gippsland Shire provided by the Australian Bureau of Statistics (ABS) from the 2016 Census and id. community accessed June 2020.

Table 3 Forecast population, households and dwellings<sup>5</sup>

South Gippsland Shire	Forecast y	Forecast year			
Summary	2021	2026	2031	2036	
Population	30,436	32,116	34,023	35,982	
Change in population (5yrs)	1,502	1,680	1,908	1,959	
Average annual change	1.02%	1.08%	1.16%	1.13%	
Households	12,927	13,770	14,631	15,518	
Average household size	2.33	2.31	2.29	2.29	
Population in non-private dwellings	361	361	471	471	
Dwellings	16,962	17,951	18,959	19,995	
Dwelling occupancy rate	76.21	76.71	77.17	77.61	

- The resident population Estimated Resident Population for 2019, 29,914 was up from the 28,934 in 2016 (2011: 28,934);
- Average annual population growth since last Census was 1.02 percent;
- The most populous age group was 65 69 years (2,351 persons);
- The five most populous towns are Leongatha (5,654), Korumburra (4,469), Mirboo North (2,324),

<sup>&</sup>lt;sup>4</sup> ABS Estimated Resident Population 2019

<sup>&</sup>lt;sup>5</sup> forecast.id.com.au/south Gippsland

## blueprint for community and economic infrastructure 2021-2036

Foster (1,842), and Nyora (1,527);

- The average household size is 2.4 people; and
- The median age is 47 years up 3 since 2011;

#### In 2036:

- The Shire population is forecast to be 35,982 residents. The average household will be smaller with 2.29 people.
- The largest increase in people between 2016 and 2026 is forecast to be in ages 75 to 79.
- The largest 5-year group in 2026 is 65 to 69 years with 2,392 people
- Between 2016 and 2036 lone person households will increase by 1,251 people to 4,731

## **6 GROWTH AREAS**

Council recognises that the entire Shire is growing, with some areas to a greater degree than others. The highlighting of the 'Growth Areas' below does not exclude other areas from consideration when assessing infrastructure needs. This approach is supported by ensuring that the suggested infrastructure triggers in chapters 12-14 are both flexible and responsive changing community needs and infrastructure condition. Outside the growth areas there will continue to be growth. However, that may be constrained by one or more of the following; the lack of sewer, reticulated water, geography, planning restrictions, and available land.

Strategies and actions that address the current and future community facility needs are therefore considered primarily in the context of these growth areas and applied to all areas on a sliding scale in relation to the town hierarchy, catchment/population figures (amongst other criteria).

For the purposes of this study, the towns described include their local catchments. Town activity areas are structured around their main streets, offer access to goods, services, transport, facilities, and therefore, provide a focal point for community social interaction for the district.

These areas have been determined by: population growth, housing demand, available land, designated growth areas (from the *Housing and Settlement Strategy 2013*), available growth data to date, and future population growth analysis.

These 'Growth Areas' are:

- Nyora, Loch, Poowong district.
- Leongatha.
- Korumburra.
- Venus Bay and Tarwin Lower.

- Meeniyan, Stony Creek, Dumbalk, Buffalo.
- Foster
- Mirboo North

## 6.1 Population Forecast by Growth Area

Table 5 provides an overview of the population increase forecast by town and district, the greater growth will be in the western cluster and the larger towns, and ranked in order by the 'change percentage' which represents growth rate.

Table 4 Population forecasts by growth area

			Total	Avg.	%
Area	2021	2036	change	annual	Change
Alea	2021	2030	2021to	%	2021 -
			2036	change	2036
South Gippsland	30,436	35,982	+5,546	+1.10	18.22
Nyora, Loch Poowong district	3,060	4,608	+1,548	+2.54	50.59
Korumburra	5,060	6,563	+1,503	+1.89	29.70
Leongatha	6,347	8,038	+1,691	+1.70	26.64
Meeniyan Buffalo, Venus Bay Tarwin	2,878	3,078	+200	+0.43	6.95
Lower (South West Coastal District)					
Foster, Corner Inlet	5,537	5,838	+301	+0.39	5.44
Mirboo North	2,323	2,476	+153	+0.27	6.59
Koonwarra Leongatha South (Rural West)	2,392	2,538	+146	+0.24	6.10

Venus Bay and Sandy Point may experience a greater growth percentage than forecast if the large number of unoccupied dwellings (80.8% and 84.8%) and available allotments (692 and 99 respectively) attract permanent residents over time.

## 7 AUDIT OF COMMUNITY FACILITIES

## 7.1 What are community facilities?

Community facilities are those spaces for individuals and organisations to participate in a range of community development, recreational, social, and cultural activities that enhance the community's wellbeing. For the purposes of this Blueprint, community facilities include facilities owned, leased or managed by the South Gippsland Shire Council, the community, private individuals, government, and non-government organisations.

## 7.2 Community Facility Classification (or how they are managed)

### 7.2.1 Live, Govern, Thrive

When thinking about services that local government provides, it is possible to divide services into the most basic of service provision, that which allows existence hence 'Live', the regulatory role of legislation, statutory obligations and enforcement as 'Govern'; and all other discretionary services, those which we could do without but civil society has decided is necessary as 'Thrive'. This high-level classification is another way of looking at prioritisation of service to help decision making.

#### 7.3 Service classification

Services have been divided into five (5) natural groupings. Each service may be primary but some facilities have secondary services within them.

### 7.3.1 Administrative/Operational Services

- Administration
- Operational

### 7.3.2 Human/Social Services

- Early Years
- Emergency Services
- Aged services
- Health

### 7.3.3 Community and Cultural Services

- Community Venue large (hub)
- Community Venue medium

- Community Venue small
- Toilet/Public amenity

- Heritage and history
- Youth
- Library

- Interest group
- Clock

### 7.3.4 Passive and Active Recreation/Open Space Services

- Non sporting interest
- Service Club
- Recreation
- Open space

- Leisure/indoor sport
- Aquatic
- Toilet in Recreation Reserves

#### 7.3.5 Commercial Services

- Eco development/tourism-caravan park
- Multi/community/commercial centre
- Tourism/heritage park

There are currently over 905 community facilities provided within the South Gippsland Shire. Council owns or manages 525 (or 58 per cent) of these facilities. Of these there are 385 buildings with the remaining consisting of open space facilities.

An audit and maps of community facilities located within the Shire is provided in *Part 2* of the *Community Facilities Resourcing Strategy 2020* that underpins this document.

Table 6 shows the total number of community facilities located in the Shire by facility type.

It is intended that this table will be an updatable reference together with the accompanying full towns audit and maps for the Community and Council.

Table 5 Audit of Community and Economic Infrastructure as at 30 June 2021 update

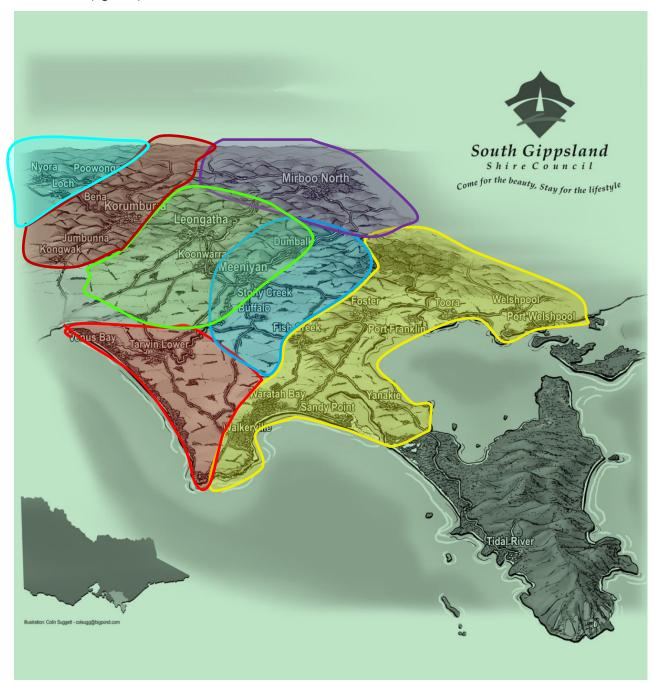
Building Asset Group	Definition	Total No.	No. of Council facilities
Community Venue	Unstaffed building for meetings, gatherings, events, functions, and program delivery	46	15
Function Centre and performing arts centres (PAC)	Staffed facilities providing places for events, functions, and conferences. Often provided within catered and licensed premises, such as RSL. Several Community Halls provide opportunity for a PAC in several towns but are not purpose built	5	0
Meeting Room	Spaces set up for meetings (includes tables, chairs, and equipment).	99	32
Multipurpose District Community Centre	A district level facility that provides more than one function and multiple spaces that can be adapted and changed for various uses.	4	3

Building Asset Group	Definition	Total No.	No. of Council facilities
Cultural Facilities	Art galleries, theatres, museums, outdoor venues for public events.	35	15
Parks	Parks with infrastructure (e.g. BBO, rotunda, playgrounds). Does not include open space.	105	65
Playgrounds	Children's playgrounds in parks.	53	40
Public Open Space	Parcels of land owned by Council and accessible to the public including Community Gardens.	153	160
Indoor Leisure Centre	An indoor public or private facility providing spaces for health, fitness and recreation activities, including pool and/or courts, such as Splash.	7	6
Outdoor Pools	Public outdoor pools (Splash is listed above).	6	5
Recreation Reserves	Ovals, tennis courts, skate parks, velodrome, hockey field, netball, basketball, golf courses, bowling clubs, lifesaving clubs.	72	25
Aged and Disability	Facilities such as senior's centres, adult day care, seniors' groups' venues such as U3A (if separately provided), disability services, aged care accommodation.	14	6
Caravan Parks	Council managed or privately owned.	12	4
Early Childhood Education and Care	Staffed facilities or that provides pre-school, long day care, occasional care or playgroups for children aged 0 to 5 years.	26	15
Education	Facilities such as public and private primary and secondary schools, TAFES, and Universities.	35	0
Emergency Services	CFA, SES, Ambulance.	30	4
Health	Facilities that provide health services, such as a community health centres, hospitals or allied health service, dentists.	26	1
Library	Local permanent library services	7	5
Maternal and Child Health Centre	Centres providing baby health services.	5	5
Men's Sheds	Spaces used for meetings and Men's Shed activities.	6	3
Neighbourhood Houses	A neighbourhood house that includes neighbourhood services.	6	6
Toilets	Public amenity.	68	40
Tourism Centres Path & Trails	Coal Creek, Visitor Information Centres. As identified in the Paths & Trails Strategy 2018.	17 43	27
Youth Centre	Facility providing space for programs and services for young people.	8	7
Other	Venues providing internet access.	13	11
	TOTALS	901	502

## 7.4 Towns and their population catchments

Below is the Shire Map highlighting major towns and their respective district service catchments. These catchments have evolved organically over the past 120 years of settlement and vary in relation to service/function accessibility.

The development of the existing district townships and their corresponding structural size and population, to a large degree reflect those natural service catchments. Factors that have influenced their development include geography, pre amalgamation municipal boundaries, and their historic transport and industry connections (eg. Rail).



# 8 IDENTIFIED COMMUNITY FACILITY NEEDS

Community facility needs were identified using multiple sources:

- Current and forecast demographic profile Shire wide and by settlements these inform the facility need trigger calculations.
- Existing local, State and national policies and plans provide high level strategic direction down to 'wish' lists of possible projects.
- Audit and assessment of existing Council and non-Council community facilities provides some gap analysis.
- Best practice trends in community facilities provide methods and solutions towards infrastructure planning.
- Consultation with Council, community and Government stakeholders utilising existing community
  plans, strategies and other consultation documents elicit community aspirations and
  infrastructure needs.
- Benchmarking against industry and internal standards provide real examples to compare the community aspirations against needs and wants

### 8.1 Overview

- 1. There is not a significant demand for large new infrastructure projects.
- 2. The existing number of community managed facilities has potential to place a large time/organisational burden on the community resulting in the loss of volunteer support.
- 3. There is a need for a range of multifunction facilities that allow for the co-location of a number of existing services and functions that can operate collaboratively. One aim is to free up and retire older infrastructure. Sometimes timing of the planning of hubs is forced upon us by deterioration or unsuitability of existing facilities
- 4. Existing non-council facilities are ageing resulting in more urgent need for condition upgrades to maintain usability and increase functionality, e.g. kitchens upgrades, rooves, access and other structural deficiencies.
- 5. There are some discrepancies in resourcing for some facilities which in most cases are historical, i.e. Council has significantly larger resources than community groups this is evidence by the disparity of facility condition and at times resulting in Council inheriting some facilities where community groups have been unable to continue for a variety of reasons.
- 6. There are issues around equity of access to funding resources to community groups. Where Council manages facilities, the above issues can be directly addressed. Those that manage Community facilities have few avenues of funding but Council does support forums such as the

Halls Network where these issues can be raised and allows access to community grants.

- 7. Where Council has assets to retire such as buildings at the end of their useful life, an assessment will be made as to whether there is still a service needed and at that stage Council may consider replacement. This is what is happening at Meeniyan where Council is retiring their public toilets and community meeting area so, and as there has been a continued identified need, Council plans renew this asset.
- 8. Where Council is asked to inherit or manage an additional facility, this must be assessed via the Blueprint. Council is not in a position to be responsible for any additional Crown Land where there are no funds to operate, maintain and renew infrastructure.

# 8.2 Multipurpose district community hub

From the original Blueprint, three multi-purpose-built community hubs were identified as requiring planning - Leongatha. Korumburra and Nyora.

- To date, the Korumburra Hub is well advanced in the planning stage with a site selected at in Victoria Street Korumburra. This hub will include a Library Service, Milpara Community House services, Senior Citizens, Rotary Club Art display, historical society, customer service and public / council meeting spaces.
- Investigations need to occur on how to accommodate a library and other community services in Leongatha. A hub could be investigated. The precinct may also include the redevelopment of Memorial Hall as a performing arts centre. Community preliminary planning has begun.
- 3. Nyora has been identified as a growth area, planning for community infrastructure on a greenfield site to accommodate such services as Library Service, Early Years, Senior Citizens, and Public / council meeting spaces, has not commenced. Several planning studies have been completed, identifying development areas and other infrastructure needs like drainage. Planning for an early years hub needs to start in the short term due to the long lead times in constructing such a complex piece of infrastructure (funding strategy, including land purchase, business case etc.)
- 4. Council is looking for opportunities for Council services to be distributed throughout the municipality. Foster will have a Structure Plan developed which will look at availability of land, infrastructure and services.
- 5. Non-Council community hubs for smaller communities can be achieved by repurposing existing spaces available to the community by sharing, improving service connections, modernising and upgrading facilities and attracting branch services. The Welshpool Rural Transaction Centre (<a href="http://www.welshpool.vic.au/rtc/">http://www.welshpool.vic.au/rtc/</a>) is an excellent example of a community utilising vacant or underutilised shops. Services provided by the Welshpool RTC include;

blueprint for community and economic infrastructure 2021-2036

- Bendigo Bank agency
- A Centrelink Computer
- V Line bus bookings
- Welshpool Community
   Library

- Clothes
- Next door is an Op shop
- Passports
- Visiting clinicians

# 8.3 Early Years

There is no current gap in services; however, there is an identified gap in existing facilities capacity (floor space) to provide future service provision in the growth areas –, Foster and the western end of the Shire.

To date increased demand for kindergarten in Leongatha and Korumburra has been met in existing infrastructure through a mix of operational changes, reduced child-care capacity, (which has a flow-on impact of inhibiting economic growth), and where necessary by limiting three-year-old kindergarten places to the minimum hours.

This strategy is unsustainable in the long term, with waiting times for child care increasing significantly and a shortfall in kindergarten places predicted for these localities from 2021 onwards.

Council has approved the development of a new early years' facility in Leongatha as a first step in responding to demand and has commissioned a further review to develop a longer-term early years' infrastructure strategy.

South Gippsland Shire was selected by the Victorian state government as one of six municipalities to rollout subsidised three-year-old kindergarten in 2020. To support this initiative, Council commissioned a review to determine immediate and short-term early years' infrastructure requirements to assist council's investment decisions and currently Council is in the preliminary stages of developing a medium to longterm strategy for Early Years Infrastructure investment in the municipality.<sup>6</sup>

This work has also been undertaken in the context of:

- 1. Implementation of universal three-year-old kindergarten effectively doubling demand for kindergarten services across the Shire.
- 2. Increasing demand for kindergarten and already constrained child care services driven by population growth and labour market needs.
- 3. Aging and inflexible infrastructure, limiting the capacity of the service system to meet demand.
- Increased community expectations regarding provision and availability of early years services and facilities

<sup>&</sup>lt;sup>6</sup> Taken from the tender Early Years Infrastructure strategy

- 5. Council's ability to fund and manage infrastructure demands across the entire portfolio.
- 6. Any new or significantly upgraded early year's facility should be multi-purpose. For sustainability and service accessibility, Council will consider relocation of some of these services into future multipurpose community hub facilities which could include school precincts.
- 7. The *Nyora Community Structure Plan* recommends a kindergarten in the proposed Nyora community hub for the anticipated population growth to 2021 and beyond.

# 8.4 Community Halls and Meeting Spaces

This asset group has not increased in number since 2014, although the condition of the halls gap has widened between Council and non-Council facilities. This raises an interesting question of equity of service provision between Council and non-Council facilities, halls failing to be maintained can experience a rapid decline in function and their ability to service their respective communities. An unfortunate example is the Jumbunna Hall which has had to consider closing recently due safety concerns around the hall's structure. Historical supply of facilities in very small communities needs to be considered into the future.

- 1. Work is currently being undertaken to compare and assess condition ratings of council facilities and ideally, into the future, non-council facilities data can be included, with the aim of gathering sufficient information to be able to cost the gap in condition. Council can then better pursue external funding sources by grouping similar items for renewal. Note *The 5 Halls Study* commissioned by the Shire
- 2. Council facilitates a hall group and will continue to work with committees to ensure continued independence and utilisation of these venues as a low-cost community facility.
- 3. Not every community building requires a meeting room. The requirement for rooms needs to be viewed in the local meeting room availability. These could be repurposed, upgraded to meet current and future community needs rather than constructing new facilities.

### 8.5 Health facilities

- 1. Health facilities are not Council operated and are in the most run by the private sector.
- 2. Leongatha Hospital has been updated and extended since 2014.
- 3. For those outside the major centres of Leongatha, Foster, Korumburra and Mirboo North, travel continues to be the on-going issue.

There a couple of council owned, multipurpose community hubs that offer meeting rooms as consulting spaces for visiting medical practitioners,

4. Tarwin Lower (community health centre) this may need reviewing as it is an anomaly in terms of

#### blueprint for community and economic infrastructure 2021-2036

core Council business but provides a senior citizens centre.

- 5. Sandy Point Community Centre offers consulting space.
- 6. Council to advocate for alternate arrangements and external providers.

# 8.6 Education

- 1. In the municipality, there is currently a sufficient supply of primary and secondary school places.
- 2. Council will continue its broad-based advocacy role.
- 3. Council will continue working with individual schools that encourage integration of school facilities with community programs and activities such as Early learning services, playgroups and use of school recreational facilities by local community groups. Mirboo North Secondary College indoor recreation facility is a good example among many of this process.

# 8.7 Performing Arts Venues

- There is a community proposal for the renewal of Memorial Hall in Leongatha to accommodate some performing arts use. The extent that Memorial Hall is renewed is yet to be determined, and discussions continue with the stakeholders.
- 2. FAMDA in Foster is proposing an extension to the capability and capacity of the Foster War Memorial Arts centre, due to current limitations.

Neighbouring local government areas have well large provisioned Performing Art Centres and Council cannot afford to emulate these standards,

- 1. Wonthaggi.
- 2. Warragul.
- 3. Latrobe Performing Arts Centre (under construction).

# 8.8 Aged and Disability

- 1. There is a general demand for more aged care services across the Shire some of which are identified in the older Community Plans.
- 2. All aged care accommodation is owned/managed by the private sector/health organisations and have limited spaces available.
- 3. There is an increasing need for space for older people's programs (e.g. U3A) with computer access, health and fitness and Home and Community Care services. These activities are generally run in community halls and meeting rooms, many of which are Council owned.

### blueprint for community and economic infrastructure 2021-2036

- 4. Opportunities to expand the above-mentioned activities in community spaces exist by improving the utilisation of the existing senior citizens centres, halls and meeting spaces, a major limitation however is the lack of volunteers. Facilities in some non-council operated community spaces need renewal and upgrading to meet the changing demand for quality space. Some volunteer committees struggle due to lack of numbers and income.
- 5. Council recognises the need to support 'Active aging' activities.

# 8.9 Libraries

Council's five library buildings are community facilities within the Shire they include: Foster, Korumburra, Leongatha, Mirboo North, Poowong The South Coast Mobile Library no longer visits South Gippsland except for Nyora. The sixth Library is in Welshpool, run by West Gippsland Libraries and owned by the Welshpool District Advisory Committee. Toora has a small privately run library and 'Book Nook' located at the Toora Hall. All are functioning as libraries and community centres providing space for youth programs, social groups, and community exhibitions.

- 1. The Korumburra Library will move from its current site to the new Korumburra Hub building by 2022.
- 2. A review of the current site of the Leongatha library is underway, currently limited operationally due to lack of space and operational costs. Options include incorporating the library into a future Leongatha Municipal Hub or by occupying a vacant main street commercial space.
- 3. The Poowong library is an inappropriate structure for library services due to an aging building and substandard toilets. A future option may be that the service is located to a future Nyora community hub that will service Loch, Nyora and Poowong cluster.
- 4. Floor space issues and access to community meeting/program space in the Mirboo North, Foster and Leongatha libraries needs to be discussed in the hub context.
- 5. WGRLC have formed a partnership with the Welshpool District Advisory Committee to open a small library in its premises in Welshpool to service the eastern end of the Shire.
- 6. Other libraries include community libraries in Toora and some book borrowing services in the smaller communities.

# 8.10 Parks and Open Space

- 1. There continue to be new reserves, with or without infrastructure added with subdivisional growth in the municipality.
- 2. Baromi Park Mirboo North and Venus Bay's Van Cleef Reserve have had Master Plans completed,

- recommendations have been mostly funded by Council capital works funding and supplemented by grants and volunteer hours.
- Open space managed by Council has increased by approximately 48.2 hectares and includes;
   Nature Reserves, Restricted Land possible contamination, public open space, restricted Land grazing and air strip.
- 4. New parks and open space will be required in new growth areas to meet the open space standards, these parks are usually created by developers as part of their open space contribution, a current example is the proposed large development at Nyora.
- 5. Continue to develop strategic linkages, linear parks, walking cycling links between parks/open space, and activity centres.

SGSC Parks and Gardens have a continuous improvement program within budgetary limits. All parks and Gardens are maintained from the operational budget and their infrastructure including playgrounds is maintained through the capital renewal budget via the Parks and Gardens Asset Management Plan.

# 8.11 Playgrounds

- 1. There is no gap in playground provision in the Shire, however the size and quality of the play experience can always be improved.
- 2. No new playgrounds are required, except in new subdivisions and are to be supplied by developers in accordance with the SGSC open space provisions.
- 3. SGSC Parks and Gardens have a continuous improvement program that audits safety, quality of experience, records maintenance issues which are then prioritised and addressed within budgetary limits.
- 4. Baromi Park playground Mirboo North has had a significant extension to the existing equipment through the Community Budgeting program.
- 5. Playgrounds have progressively been renewed throughout the Shire through the Parks and Gardens playground audit and budgetary process'.

# 8.12 Outdoor Pools

Two major studies have been completed, the Aquatic Facility Provision Prior to Aquatic Strategy Review and Aquatic Facility Summary – 2019

- 1. Council will build no new outdoor pools.
- 2. Mirboo North pool has new changerooms, 2 pools and a waterpark.
- 3. Toora and Poowong pools have had significant works to upgrade facilities.

4. Korumburra pool, Plant room replacement, change room upgrade, access improvements have been identified<sup>7</sup>.

# 8.13 Indoor Leisure Centre

- 1. Three school sites provide indoor basketball stadiums/gymnasiums and are available to the community after school hours.
- 2. Indoor gymnasiums have been identified in the Mirboo North and Nyora community plans.
- 3. An indoor Leisure centre in Mirboo North has strong community support as does Nyora, however, Council will need to review the Poowong Indoor Stadium in regard to its current condition and strategic placement within the western town cluster.

### 8.14 Caravan Parks

- Bass Valley camping area being closed because of the proximity of the failing septic system adjacent to the Bass River. Franklin River has also been closed recently due to inadequate infrastructure and effluent management, both were in close proximity to rivers.
- Sandy Point community has identified a need for camping opportunities in their community plan
  due to the changes made to the existing site from camping and caravans to cabins. Council has
  explored has identified several possible sites for private park development.
- 3. In the future, a private sector business case will be made for any new privately-operated caravan park.
- 4. Walter J Tuck Reserve allows limited camping as does Loch Recreation Reserve, Meeniyan Recreation Reserve and Korumburra Showgrounds.
- 5. Several towns are aiming for 'RV' friendly status with Campervan and Motorhome Club of Australia (CMCA)., this usually means RVs have access to
  - Provision of appropriate parking within the town centre, with access to a general shopping area for groceries and fresh produce.
  - Provision of short-term, low-cost overnight parking (24/48 hours) for selfcontained recreational vehicles, as close as possible to the CBD.
  - Access to potable water.
  - Access to a free dump point at an appropriate location.

<sup>&</sup>lt;sup>7</sup> Blueprint 2021-2036

### 8.15 Path and Trails

Includes shared paths, bridle paths and cycle paths.

- 1. The Paths and Trails Strategy was reviewed and adopted by Council in 2018, this document will guide the prioritisation and funding of future paths and trails projects. The assessment and prioritisation matrix from the P&T strategy can be used as an additional filtering tool for P&T projects after they have been through the Blueprint Assessment Matrix 1.
- 2. High community demand in almost all communities for shared paths linking existing infrastructure is evidenced by the high priority proposals are given in community plans and submissions to the paths and trails strategy.
- 3. Community Plans identify that there is a need in coastal settlements for more shared/walking paths due to safety, and to accommodate high seasonal demand. There are access and vegetation issues in Sandy Point and Venus Bay that limit shared path development.
- 4. Council is proceeding with the Great Southern Rail Trail development between Leongatha and Korumburra and Korumburra to Nyora. The latter is anticipated to link with the proposed rail trail from Nyora to Clyde, to achieve this result it will require close coordination with the neighbouring Cardinia and Casey Shires.
- 5. The continuation of the Great Southern Rail Trail from Welshpool to Yarram (or Port Albert), is a longer-term project that requires grant funding and coordination with Wellington Shire. This final link will create a journey from Clyde (proposed Cranbourne rail line extension) to Port Albert in the East creating one of the longest rail trails in the country. Longest is the Brisbane Valley Rail Trail at 161 kilometres so it might be the longest!
- 6. The Black Spur missing link of the GSRT has been completed.
- 7. Investigate the extension of the Rail Trail from Nyora to Anderson with Bass Coast Shire. This is a long-term proposal and one not met with much enthusiasm as it would siphon of users south into the Bass Coast Shire.
- 8. It is recommended that a Great Southern Rail Trail Management Plan be developed.m ??The purpose would be to set maintenance levels and provide direction and a thematic reference to any infrastructure proposed along the trail. Communities along the trail (and those with trail links) understand its economic potential and are planning infrastructure development.
- 9. There is a growing interest in the community in the development of mountain bike trails for Mirboo North and Foster. The Foster site is well developed and has hosted several competitions at club level whilst the Mirboo North trail is in it is infancy. Recommended that Council work with the various State agencies and the community as an advocate to advance these facilities.

Both sites are close the facilities in the respective towns and can be accessed from the adjacent rail trails. An excellent model for this type of proposal is the Forest trails complex on crownland in the Otways. The Forest trails have revitalised the township by providing a surge of economic opportunities provided by the many visiting users.

Figure:4. Foster Mountain bike trails



Figure:5. Mirboo North existing trails



# 8.16 Youth Spaces

1. There are many informal meeting/gathering spaces such as skate parks, shops, parks, and recreation reserves.

- 2. Skate parks, BMX, and mountain bike riding (growing alternate activities) facilities need to be strategically placed across the Shire and other youth specific spaces can designed into any such proposal.
- 3. The demand for skate parks is being driven also by users used to urban skate parks and what they see on social media, raising expectations for better equipped and more challenging facilities. In response, skate parks have been upgraded in Leongatha, Mirboo North whilst further upgrades are being planned for Korumburra and Venus Bay. Additional proportionately sized skate parks may be considered for Fish Creek, Sandy Point and Meeniyan (to name a few).
- 4. A strategic review of skate parks needs to be undertaken, skate parks could follow a similar hierarchy as the one used for playgrounds to guide service level and size.
- 5. Youth spaces should be considered and designed into and co-located within a multipurpose community centre e.g. libraries. Therefore, continue to plan/design dedicated youth spaces in any new Libraries spaces. They would be under the auspices of the WDSRLC.
- 6. Traditional facilities such as sporting clubs and Scouts/Guides (and youth groups) although still well used may not meet the need for specific spaces for many young people;

### 8.17 Public Toilets

- 1. The Loch community has assumed responsibility for a public toilet which they funded separately on land leased from the Shire.
- 2. A replacement toilet has been installed by SGSC in the park adjacent to the Waratah Bay Foreshore Reserve.
- 3. Baromi Park has had an additional public toilet installed at its eastern end. There is a renewal budget for the refurbishment of the toilets at the western end in 2022/23.
- 4. There is currently no demand for new public toilets. Many public toilets need upgrading and refurbishment to meet current standards and these are in the renewal capital works budget program.

### 8.18 Recreation Reserves

Over the next decade many of these facilities will face significant challenges including:

- 1. Volunteer burnout / drop off.
- 2. Infrastructure condition decline in recreation reserves managed by the community due in part by the different historical management, ownership and operational arrangements across facilities

- 3. A decline in organised Sport and Recreation participation due to an aging population.
- 4. Increasing community expectations, these can occur coupled with the desire to increase the competition level, e.g. from local to regional competition for basketball. Combined with an escalating cost of facility renewal projects driven by State Sporting Organisations' (SSOs) infrastructure guidelines make it difficult for Recreation Reserves management to keep up with the community.
- 5. A broadening participation beyond traditional sports (AFL, Cricket, Tennis) requiring greater range of facilities. Facilities for these could be accommodated when considering replacement or upgrades of existing facilities, if demand/space allows.

The 2020-2030 Sport & Recreation Infrastructure Strategy (S&R Strategy) has been developed to provide a framework for how these challenges can be addressed by Council and the community.

- A major infrastructure shortfall is the provision of suitable change rooms, showers and toilets for females (refer to Fig 4 below). This issue is consistently highlighted in the various Recreation Reserve Management plans produced by the reserve's committees. This provision needs to be given a high priority when assessing infrastructure needs across the community.
- 2. The use of data such as the AUSPLAY survey results assists with demand forecast, eg. Participation by activity <sup>8</sup>– Victoria top 15 activities (adults) include

Walking (Recreational)

Fitness/Gym

 Athletics, track and field (includes jogging and running)

Swimming

Cycling

Bush walking

Basketball

Yoga

Tennis

Golf

Pilates

Football/soccer

Australian football

Netball

Cricket

- 3. The list above does not include other popular recreational activities such as: Surfing, Fishing, Hunting, Bowls, Croquet, Target shooting to name a few.
- 4. Most facilities require upgrading of their ageing infrastructure to meet current peak sporting body standards and legislative requirements e.g. When hiring out a facility, a commercial kitchen that meets Health regulations may be required to help remain relevant and financially sustainable.

<sup>&</sup>lt;sup>8</sup> AusPlay survey results January 2019 - December 2019

### blueprint for community and economic infrastructure 2021-2036

- 5. Continue to support the recreation reserve committees within the Shire, focusing on sharing information and resources relating to management, operating, and maintenance costs, sourcing infrastructure grants and labour similar to the Halls Network example.
- 6. Continue the planning for a multipurpose surface for various sports in Leongatha South (between Simons Lane and current town boundary<sup>9</sup>) using population numbers and sub division capacity percentage triggers to initiate planning;
- Adopt the following South Gippsland Shire Council Sport Recreation Infrastructure Strategy 2020-2030 actions and prioritise them utilising the primary matrix and/or the use of the assessment criteria to further interrogate proposals where needed.
  - Future Council planning and budgeting should consider the full portfolio of S&R assets on public land rather than just those where Council has direct responsibility.
  - Gather data on the variety, condition, compliance, functionality, service levels, anticipated lifespan, and value of S&R assets including associated infrastructure such as internal roads, car parking, and storm water drainage.
  - Further planning is required on the current condition and future priorities for all reserves and stadiums across the municipality.
  - Council to explore funding a rolling program of equipment replacement across all reserves.
  - Develop a S&R infrastructure funding policy that details the facility components that Council will or will not fund.
  - Develop a project development and evaluation process / policy.

Figure:6. South Gippsland Recreation Reserve condition<sup>10</sup>

<sup>&</sup>lt;sup>9</sup> Southern Leongatha Outline Development Plan

<sup>&</sup>lt;sup>10</sup> SGSC 2020-2030 Sport & Recreation Infrastructure Strategy p30

# blueprint for community and economic infrastructure 2021-2036

	PRELIMINA	RY INFRASTRUC	TURE COND	TION ASSE	SSMENT -	To be conf	irmed by d	ata collect	tion proces	s				
Recreation Reserve Name	Reserve Hierarchy	Locality	Changeroom Condition	Female Friendly Facilities	Public Toilets	Storage	Roads	Car Parking	Drainage	Sportsfield Lighting	Fencing	Trees Condition	Oval surface	Hard Courts
Leongatha Recreation Reserve	Municipal	Leongatha		No										
Foster Showgrounds	District	Foster		No										
Korumburra Showgrounds	District	Korumburra		No										
Walter Tuck Recreation Reserve	District	Mirboo North		No										
<b>Arthur Sutherland Recreation Reserve</b>	Local	Welshpool		Yes	No					No				
Dumbalk Recreation Reserve	Local	Dumbalk		No						No				
Foster Recreation Reserve	Local	Foster		No	No					No				
John Terrill Memorial Park Recreation Reserve	Local	Fish Creek		No										
Koonwarra Recreation Reserve	Local	Koonwarra		No						No				
Korumburra Recreation Reserve	Local	Korumburra		Yes	No									Not in u
Loch Memorial Reserve	Local	Loch		No										Not in u
Meeniyan Recreation Reserve	Local	Meeniyan		No										
Nyora Recreation Reserve	Local	Nyora		No										
Poowong Recreation Reserve	Local	Poowong		No	No									
Stony Creek Recreation Reserve	Local	Stony Creek		No										
Tarwin Lower Recreation Reserve	Local	Tarwin Lower		No										
Toora Recreation Reserve	Local	Toora		No										
Mirboo Recreation Reserve	Hamlet	Mirboo		No						No			No	
Nerrena Recreation Reserve	Hamlet	Nerrena		No						No				No
Outtrim Recreation Reserve	Hamlet	Outtrim		No						No				

# HOW WILL THE BLUEPRINT BE RESOURCED?

The actions resulting from the processes in the Blueprint review 2021 will be directed to funds that are surplus after renewal obligations have been met via Council's Long-Term Financial Plan (LTFP), which comprises the 15-year Capital Works Program budget, Council's Asset Management Plans, and relevant recurrent budgets.

# 8.19 Linkages to strategic planning documents.

Council's long-term planning documents such as its Community Plans, Vision Statements and associated Service Strategies drive the legislatively required Council Plan. The Council Plan covers a four-year period and as such is considered a medium-term planning document. It describes the strategic objectives of the Council, strategies for achieving the objectives and strategic indicators for monitoring the achievement of the objectives.

The Annual Business Plans and Asset Management Plans are informed by the Council Plan. The service level requirements described in Annual Business Plans also drive the development of Asset Management Plans. These plans drive the annual and longer-term budgets for South Gippsland. The funding requirements are captured and collated in budgeted financial statements. These budgeted statements cover differing periods including the:

- Annual Budget 1 year;
- Strategic Resource Plan 4 years; and
- Long Term Financial Plan 15 years.
- Financial plans not only have to be 'sustainable', they also have to be financially 'affordable' for the ratepayers and community.

From an internal management perspective, the greatest challenge Council faces is defining its service level requirements and funding them in a financially 'sustainable' and 'affordable' manner in a rate-capped environment.

The Long-Term Financial Plan seeks to efficiently and equitably accommodate ongoing funding requirements, first of existing and then enhanced levels of service. The Long-Term Financial Strategies provide strategic guidance in developing Annual Budget's, the four-year Strategic Resource Plan and the 15-year Long Term Financial Plan.

# 8.20 Funding models for community and economic infrastructure

Council may investigate a range of funding options for future multipurpose, recreation and community facilities, including developer contributions, community contributions of a negotiated pre-set percentage, realisation of existing assets, government grants partnerships with both government and non-government organisations and by providing income generating spaces within multipurpose facilities (e.g. a café or gym). Consideration should be given to how a community centre might be staffed to prevent any facility being underutilised.

Options for staffing multipurpose centres include a designated lead service providing front of house staff to manage the facility, thereby increasing the available services such as selected Council functions. An alternate option could include accommodating non-Council services onsite and incorporating income generating activities.

# 9 REVIEWED SGSC/COMMUNITY STRATEGIES AND PLANS

(Refer to Appendix 1 for the list)

# 9.1 Summary;

Many community plans that predate 2016 (for the purposes of this review a standard document review cycle is four years) have been reviewed as a part of this Blueprint 2021-2036 project.

The individual community direction planning appears to have be rekindled through the efforts of the Community Strengthening Team (CST), a current example is Toora And District Community Plan Update (2020).

The status of other Community plans is as follows;

- Welshpool & District started the process of updating theirs.
- Mt Best have combined their community and hall plans
- Meeniyan reviews (fairly constant plan)
- Loch doing reviews (fairly constant plan)
- Korumburra round table work on theirs
- Foster about to start the process on updating – changing their process
- Venus Bay / Tarwin Lower no further action at this time (plan was impossible)
- Poowong community group implosion
   no active group to enable
- Nyora inactive
- Fish Creek inactive
- Mirboo North plan exists, but quiet
- Leongatha no plan exists

#### Dumbalk – inactive

The CST uses a simple but effective method of red, yellow and green dots against proposals to determine community priorities. This planning, although a fruitful process, does tend to increase the expectations of the community usually beyond available resources. That said, many of the proposals in these documents have been completed over time so it is perhaps timely to re-establish this process. Some community plans require only minor updating although most require complete rewriting due to changes in the community age spread, population numbers, committee changes and priorities. New community plans could then embed the blueprint guiding principles and processes within the document, ensuring a lot more thought and detail is being brought to the table via their needs list.

The Building Asset Management Plan will be adjusted to reflect current Council portfolio/value/costs and also perhaps it could consider the value and condition of non-council community assets such as Early Years facilities, Recreation Reserves, Libraries and Halls, many of these facilities are on crown land and managed by volunteer groups. Capturing the whole of the community social community infrastructure portfolio (a large exercise) will give Council a much greater understanding of the extent, condition and cost to maintain them, enabling them to better help plan with the community their assets into the future. Such a large undertaking will require more resources to collect, manage the information and to then fund a complete community portfolio of renewal on an equitable basis for each community.

An overall observation; many strategies and plans, including Council documents, allude to the need for infrastructure upgrades, extensions and renewals in generalised statements but do not go the next step and at least put a size, location or a cursory cost (business case), against the need/want. This is one area that is being emphasised as an outcome from the Blueprint 2021-2036 review and the principles within it. Several new recreational strategies/masterplans may need to be undertaken to ensure several high participation activities and their infrastructure needs are considered and included in future planning along with those already undertaken e.g. AFL, Cricket, Soccer Basketball, Netball to name a few.

# **10 BEST PRACTICE TRENDS**

There are generally three essential elements to putting in place sustainable social infrastructure. These are:

- Capital resources to finance the provision of physical assets such as buildings, facilities and equipment;
- Recurrent or non-capital resources to enable the provision of ongoing staffing, operational and maintenance costs of infrastructure provision;
- Governance arrangements to ensure there is appropriate planning, management and accountability for the on-going provision of infrastructure

# 10.1 Why establish social Infrastructure standards?

The planning and provision of adequate social infrastructure makes sound economic sense in the medium to long term. Apart from the research that highlights the economic advantages of socially sustainable communities in terms of health, employment and reduced crime; planning social infrastructure requirements from the outset reduces the unnecessary and costly expense of addressing social problems in communities in the future.

Establishing a system of hard and soft social infrastructure standards or guidelines has a number of advantages: These include

- 1. Establishing a baseline to guide and assist community participation in decisions relating to the range, type and model of appropriate facilities and services to be developed;
- 2. Providing a means to ensure better accountability of public funds by establishing a framework to assist in the development of objectives/targets of service provision, siting and design of community facilities, service models and management practices;
- 3. Replacing ad hoc decision making with a more rational process designed to enable the more efficient allocation of scarce resources;
- 4. When used with a range of other needs assessment processes and indicators, providing a tool to inform both planning and budgetary mechanisms;
- 5. Establishing a reference point for service provision in rapidly developing communities and in so doing should provide Government with some lead time for the provision of necessary services;
- 6. Achieving a level of consistency of approach in Local Authority Strategic Plans;
- 7. Ensuring the most efficient use of regional resources (e.g. by locating facilities in order to maximise access and site utilisation);
- 8. More appropriately matching urban development with the capital works and recurrent program budgets of human service agencies, thus ensuring the early/timely commitment of funds at key

### blueprint for community and economic infrastructure 2021-2036

stages of development;

- 9. Involving affected communities through appropriate, timely consultation and information;
- 10. Ensuring that new release areas are of sufficient size to support basic services; and
- 11. Ensuring flexibility in facility design and in the type and model of service delivery in order to respond appropriately to such things as demographic change, change in need/demand patterns.<sup>11</sup>

Standards are a guide for use in determining how well a preferred result should be achieved. Social infrastructure planning is not a static event but an ongoing process.

Any system which is developed must be seen as a guide only and should be balanced by local, social, political and economic conditions, needs and priorities and considered in reference to any existing infrastructure in the area. It must be regarded flexibly and developmentally in that the services/facilities, design, size, location, staffing and management may alter significantly in light of such things as demographic change in the local community, changing community expectations and improved models of service delivery.

It is therefore proposed that standards for social infrastructure should be used as a guideline subject to the needs and requirements of that local community.

There are a number of key best practice criteria relating to community facilities that aim to be sustainable.

These have been sourced from current best practice research including the following documents:

- 'Benchmarks for Community Infrastructure a Parks & Leisure Australia (PLA) Western Australia (WA)' is a working document.
- 'Planning for Community Infrastructure in Growth Areas Apr' 08 Victorian Department of Planning and Community Development.

Current best practice in community facility design and provision recommends a range of different spaces and functions within the one building or a cluster of buildings. Where, in the past, these spaces may have been provided in standalone buildings, the benefits of co-locating these spaces onsite with a range of other services and activities have been widely recognised.

Managing facilities as networks allow co-operation between managers on similar management, equipment and cost issues e.g. the Halls Network.

Benefits of co-location or community hubs include:

<sup>&</sup>lt;sup>11</sup> Human Services Infrastructure: a policy paper of the SEQ 2001 Project. Regional Planning Advisory Group Brisbane 1993 pp 69-70

# blueprint for community and economic infrastructure 2021-2036

- A range of community, government and retail functions located in the one area;
- A range of facilities and services located in a purpose-built facility or a cluster of smaller facilities co-located on the same site;
- Shared or joint use of facilities and the integrated delivery of services;
- Integrated, efficient use of facilities, builds social networks encourages service users to use other facilities and services co-located on site, reducing the number of vehicle trips made;
- Fully accessible to community by being centrally located and linked to the public domain. Can be
  connected to transport links, pedestrian and cycle ways supporting community access across all
  age groups and abilities;
- Provide spaces in community facilities that are independently accessible and can be used concurrently; and
- Allows sustainable management and maintenance practices to support community facilities to be financially viable in the longer-term;
- Allows Council to decommission old and unfunctional buildings and structures.

# 11 TRIGGERS FOR INFRASTRUCTURE DEVELOPMENT

The available benchmarks and standards for community facility provision provide a guideline only for the type of community facilities required by population size. State Government departments and planning consultants developed the standards in the late 1990s and early 2000s, primarily for community facilities planning in metropolitan green-field areas prior to development, where there is no existing infrastructure. Population benchmarks only give an indication of facility needs and not the specific issues raised by other indicators such as the unique:

- The facility capacity;
- Changes in level of service required by users;
- Demography of the area;
- Best practice;
- Available funding; and
- Consultation with key providers.

The standards should achieve the following desired outcomes:

- Meet the core community infrastructure needs and demands of population projections;
- A level of provision of services and facilities which is considered sustainable by the Council and their community;
- Accessible, integrated, well designed and connected facilities providing for a broad range of community services; and
- A mix of community infrastructure that will stand 'the test of time' and be able to cater for a changing service environment and fluctuating and sometimes significant increase in demand.

# 11.1 Types of standards

Two types of inter-related standards are required:

- Quantity: supply linked clearly to current demand or assumptions about future (level of service)
   demand (often described as provision ratios).
- Quality: the function, size, configuration, meets legislative requirements, location and cost of providing the community infrastructure.

Considering the above, there are some simple predictive methods are available to infrastructure planners such as the following: -

### 11.1.1 Facility Triggers

The infrastructure quantity assessment, Fig 7 below, needs to be considered in conjunction with additional assessment information provided by the proponent through the SGSC Capital Works Community Proposal Application Form and broader community consultation and feedback, benchmarking, officer and proponent experience, available funding and other funding opportunities. Depending on the complexity of the proposal, this information may need to form part of a business case and/or a feasibility study to ensure the proposal and its implications is fully understood.

The information required is considered in the light of the Guiding Principles,

- Community Benefit,
- Basic fundamentals (Asset Management)
- Financial sustainability
- Planning
- Risk
- Service

From the Guiding Principles the following can be considered in through all steps of the proposal to Project process;

#### Is the proposal:

- Multi-purpose and flexible?
- Co-located; equitably and appropriately located; Linked to pedestrian and cycle networks and public domain spaces?
- Utilised at capacity, for an agreed level of service?
- Linked to other commercial, retail and community activities?
- Viable in the longer-term through sustainable (financial and environmentally) management and maintenance?
- Promoting a positive local identity and social connection?
- To be managed in partnership and consultation with key stakeholders and communities?
- Near public transport, parking walking and cycling path/routes?
- Providing access for all?
- Safe and fit for purpose?
- Meeting all relevant Legislative, Aus. standards changes require infrastructure modification?
- A change of service delivery and/or function?
- Providing a Business Case that supports changes to the infrastructure triggers?
- Clear in regard to the extent of community shared contribution?

# 12 THE QUANTITY ASSESSMENT

The Quantity Assessment considers <u>how much</u> provision is required to meet the needs of the current and future population.

# 12.1 Population and catchments

Population estimates and forecasts for South Gippsland Shire are provided by ID Consulting and provided online at https://forecast.id.com.au/south-gippsland. Population estimates are available by gender and age for years 2016 up to 2036 for the following 'Population Forecast Areas':

- Korumburra
- Leongatha
- Mirboo North Baromi
- Nyora Poowong & District
- Rural North East
- Rural West
- South East Coastal District
- South West Coastal District

Boundaries for the above areas can be viewed at <a href="https://forecast.id.com.au/south-gippsland/about-forecast-areas">https://forecast.id.com.au/south-gippsland/about-forecast-areas</a> Many services and facilities such as libraries and open space are used by people of all ages whereas others are more relevant to people of certain ages. An example of the latter includes Long Day Care which is used by children aged up to 6 years old. The age range used to estimate the demand for a certain service or facility is called the 'age cohort'. The age cohorts used to model demand for the various infrastructure types will be determined by the previously noted methods above, listed in a future addendum to the Community and Economic Infrastructure Blueprint (circumstance has not permitted finalisation of these at this time) and eventually published on the Council web site.

The limitation of South Gippsland's population estimates (and therefore age cohort estimates) is that they are only available for the six *Population Forecast Areas* listed above. This means that demand for community infrastructure can only be determined for each Population Forecast Area or an aggregation of areas; it cannot be measured with any confidence for smaller geographic areas such as individual towns. To overcome this, the use of statistical models from the Australian Bureau of Statistics (ABS) such as state suburb and urban centre/locality provides a similar population break down for sub-areas such as small towns. Care must be taken using these ABS figures due to the inherent statistical error in the low numbers. An assessment of the facility catchment will determine which figures to use, district, town, local, neighbourhood. When operational, the tool will be used to apply the Population Standards to individual

towns and the findings will be reported through a future iteration of the Blueprint.

The size of the age cohort population within an area gives an indication of the *maximum* number of people who are likely to create demand for a service or facility; however, not all of these people will actually use one. It is therefore necessary to determine a *provision standard* that estimates the proportion of the age cohort population who will actually use (i.e. create demand for) a service or facility. For this process to be effective, Council needs to develop a set of 'Population Standards' using the methods described above for each infrastructure type.

## 12.1.1 The Population Standards

The Populations Standards are expressed as the number of people within the relevant age cohort that a facility can support. Units of measure may vary depending on the type of facility, for example the unit of measure for tennis courts is '1 court', for community venues it is '1 facility' and for kindergarten it is '1 licensed place'.

The Population Standards need to be developed specifically for South Gippsland to reflect local drivers for demand such as the existing rate of provision, legacy infrastructure, current and forecast rates of participation and utilisation, opportunities and constraints arising from new development, Council policy, and constrained capital and operational budgets. Comparison with provision rates in other municipalities can be useful to suggest how South Gippsland compares, but it is not appropriate to simply 'borrow in' these rates12.

The process of setting the Population Standards, examines current ratios of provision across the Shire and compares them with relevant information such as:

studies and plans (e.g. Recreation and Leisure Strategy or Municipal Early Years Plan) service provider knowledge of participation rates and trends, waiting lists, facility utilisation, good practice

- 1. population and development forecasts
- 2. local policy and planning objectives

models and other service planning factors

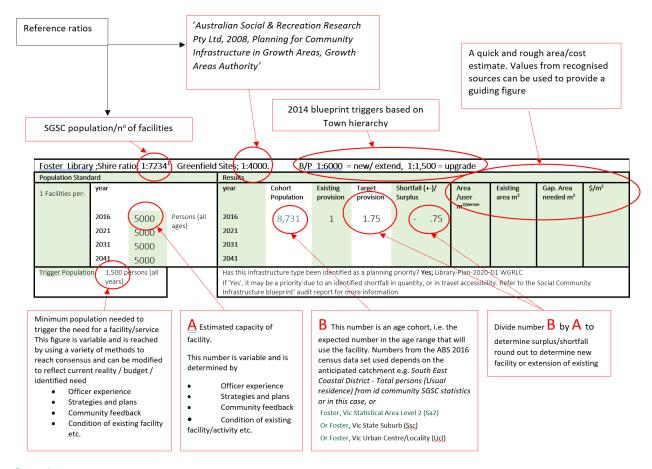
The Population Standards are expressed as two figures:

- 1. Population trigger (minimum cohort population required to trigger need for a facility)
- 2. Population ratio (the maximum cohort population a facility is able to support)

<sup>12</sup> The Victorian Planning Authority Guide to Planning for Community Infrastructure in Urban Renewal Areas specifically advises against the application of 'arbitrary benchmarks' from other LGAs

The Population Standards are defined and managed through Council's asset management system and database and will be provided through the Community and Economic Infrastructure Blueprint Provision Standards review and published later on Council's web site.

Figure: 7. Worked example: development of a Population Standard for a library in Foster; (All figures in this worked example are illustrative only.)



### Step 1:

Select an appropriate age cohort

Example Library age cohort = all persons aged 5 to 85+

### Step 2:

Calculate the current actual rate of provision

If Foster currently has one library and a district population of 8731 persons aged 5 to 85 (ABS Statistical Area Level 2), the current actual rate of provision is 1: 8731.

#### Step 3:

Consider the current rate of provision against Council's understanding of whether demand for a library is being adequately met. Apply knowledge such as current and projected attendance rates, known unmet demand (e.g. waiting lists), utilisation of existing facilities, and other relevant drivers. Comparisons with other municipalities or benchmarks may also be used.

In this example, existing facilities are fully utilised and a substantial unmet demand is known to exist. This suggests that the current rate of provision of 1:8713 is inadequate.

#### Step 4:

Select an appropriate population ratio that reflects the facility's actual operating capacity

Council selects a target population ratio of 1:5000 (i.e. substantially less than the current rate of provision)

### Step 5:

Compare the selected population ratio with current and forecast population

Table 6 Comparison of existing supply with the population ratio produces the table of results below: Figures are rounded

Year	Estimated population ofpersons aged 5-85	Facilities required to meet 1:5000 target population ratio	Existing provision	Shortfall
2016	8713	2	1	-1
2021	10,000	2	1	-1
2026	18,000	3	1	-2
2035	24,000	5	1	-4

In this example Council decides that the forecast shortfalls are realistic and that it has the resources to deliver 4 libraries by 2035. Council therefore adopts the population ratio of 1:5000 persons aged 5 to 85.

If Council decided that delivery of 4 libraries was not possible or necessary, the population ratio would be revised to a higher ratio (e.g. 1:10,000), thereby reducing the forecast shortfall to a more realistic and deliverable figure. This of course does not resolve the known unmet demand, therefore other strategies need to be considered such as, extending the physical infrastructure, development of innovative programs whilst upgrading with up to date data links etc, expanding the opening hours, change the site.

#### Step 6:

Determine a population trigger;

Based on knowledge of participation rates, utilisation of facilities, costs of operating and maintaining libraries, and other relevant information Council determines that a minimum population of 1500 persons aged 5 to 85 is required to support a library.

# 12.2 The Travel Accessibility Assessment

Another key aspect of assessing community demand for infrastructure is the location and distribution of facilities as these determine the distance that people must travel to access a service or facility.

The Travel Accessibility Assessment considers the actual on-road distance between people and community facilities. The assessment applies the Travel Accessibility Standards to determine whether people can access services and facilities within a reasonable journey time.

'Walkability' or 'driveability' are widely recognised as appropriate measures of travel accessibility. Several urban municipalities in Australia (including the cities of Ballarat, Bendigo and Melbourne) have goals of achieving 10- or 20-minute neighbourhoods where all critical services and facilities are provided within a 10 or 20 minute journey. Walking or public transport time is commonly used in urban areas but for rural areas where walking or public transport is not an option, travel time by private vehicle is a much more realistic standard.

## 12.2.1 The Travel Accessibility Standards

For rural areas the Travel Accessibility Standards are expressed as drive time. For urban areas they are a mix of drive time and walking distance, depending on the type of facility the standard is being applied to. In future the standards may also account for journeys by public transport.

A time or distance-based Travel Accessibility Standard has been set for each infrastructure type addressed by the Community Infrastructure Framework. The proposed travel standards are:

- '400m walking distance' (equivalent to a 5-minute walk)
- '800m walking distance' (equivalent to a 10-minute walk)
- '1600m walking distance / 2-minute drive'
- '5 minutes' drive time (equivalent to travelling across a person's own community)
- '10 minutes' drive time
- '20 minutes' drive time
- '30 minutes' drive time (for major regional facilities)

Settlements of different population sizes cannot all realistically be provided with the same level of access to facilities. For example, due to its much smaller population a village cannot support the same range of facilities within its boundary as a large urban area. Therefore, the Travel Accessibility Standards are defined differently for settlements of different sizes. For example, the standard for Long Day Care might be '5

minutes' drive time for a large urban area of 2,000 people but would most likely be '20 minutes' drive time for a rural settlement of less than 200 people.

The *Travel Accessibility Standards* are initially defined according to the travel time/distance that is considered reasonable for residents within settlements of different sizes to travel to access facilities. They are then refined by studying the implications of setting them at the chosen level. For example, defining a travel standard for Long Day Care of '10 minutes' drive time for all villages may result in the gap analysis concluding that five new day care centres are required across the rural east. Council may decide that such a requirement is not affordable or viable and consequently revise the standard to '20 minutes' drive time. Defining the *Travel Standards* in this manner ensures that all settlements of similar sizes are equitably assessed against each other.

The Travel Accessibility Assessment compares the standards with current travel times / distance to determine whether the standards are met or failed for each facility type, for each settlement in the Shire. The Travel Accessibility Standards are defined and managed through Council's Planning framework.

# 12.3 The Suitability Assessment

The Suitability Assessment determines whether existing facilities are physically meeting the needs of the services delivered through them or would meet the needs of different services if they were to be delivered through them instead.

The assessment measures 'suitability' using two provision standards, the *Building Condition Standard* and the *Fitness for Purpose Standard*. The *Building Condition* and *Fitness for Purpose Standards* use comparable scoring systems and together provide a comprehensive understanding of whether facilities are physically able to meet the needs of their users (as well as ensuring they are safe for public use).

# 12.3.1 Building Condition Standards

The Building Condition Standards set a minimum level of building condition that users should reasonably expect of community facilities of different types.

Approximately every four years Council commissions a professional condition audit of its buildings. The audits typically assess buildings based on their major components such as roof, exterior and interior walls, windows, plumbing and electrics. A score is given to each component. The score of a building component is a rating of the current condition of the component with respect to its original (as-built) condition and the effect of destructive forces such as weathering, corrosion, age, usage, damage etc as defined in the table below.

As audits are only carried out for Council assets, the Building Condition Standard can only be applied to

existing Council-owned facilities.

Table 7 The scores given to each building component and the building overall are:

Score	Building condition
0	New facility
1	Excellent (>90% of new condition)
2	Very Good (75-90% of new condition)
3	Good (50-75% of new condition)
4	Fair (25-50% of new condition)
5	Poor (10-25% of new condition)
6	Failed/Unserviceable

Minimum acceptable building condition scores for each infrastructure type are contained within the Building Condition Manual. These will be defined and managed through Council's Asset Management Framework.

### 12.3.2 Fitness for Purpose Standards

The *Fitness for Purpose Standards* consider physical characteristics of buildings that are not addressed in the Building Condition Manual. They set a minimum measure of fitness for purpose that users should reasonably expect of community facilities of different types.

'Fitness for Purpose' can change over time. If the users of the service want to lift the service level from local to regional, the quality, size of the facility may need to be increased to cope with extra level of use, this change may also trigger the need for extra components such as toilets, lighting, kitchens, car parking upgrades to name a few.

Basketball is a good example, the courts start as a local fitness activity for the kids and grows to include adults, then aspires to the next level of competition. The peak body requires a prescribed standard with accompanying facilities, the local level facility will need to extend its' quality and capacity.

A Fitness for Purpose assessment comprising questions on many aspects of building function has been developed in-house by council officers. The assessments are conducted by Council's Asset Management officers and the service unit managers who use each facility. The assessments will be updated as often as required. At present they will only be applied to Council-owned, leased or managed facilities or ones to which Council provides operational funding.

Table 8 Example ;The scores given to each category of the assessment and the facility overall are:

Score	Fitness for Purpose
1	Fully meets the service needs with no impact on service
	delivery
2	Minor impact on ability to deliver the required services
3	Moderate impact on ability to deliver the required services
4	Significant impact on ability to deliver the required services
5	Severe impact - required services cannot be delivered
6	Unfit for use

NOTE: Building Condition and Fitness for Purpose assessments may be conducted later in 2020 once the results of Council's updated Building Condition Audits are available. These condition audits are being carried out by an external supplier, this data can then be fed into the proposed Asset Management modelling software (Predictor) due to come on stream late 2020.

#### 12.3.3 The Utilisation Standards

The Utilisation Standards are still in development and are omitted from the Framework until audits of condition, capacity, availability and utilisation have been completed for all Council-owned facilities. They need to be assessed in conjunction with 'Fit for purpose standards'.

The Utilisation Standards will define the maximum level of use that should be reasonably expected of a facility and compare it with current actual availability and usage. These standards will allow Council to measure whether facilities are being over or under used. To help address some conditional inequality circumstances with non-Council facilities, it would be useful to collect this data for all Social Community Infrastructure in the Shire.

#### 12.3.4 Identifying gaps in provision (gap analysis)

Differences between existing infrastructure provision across the Shire and desired (target) levels of provision are determined by comparing the Community Infrastructure Audit (the 'supply') with demand data and the various *Provision Standards*:

Comparison between the Audit, the age cohort populations and the Population Standards suggest where there are shortfall or surpluses in the number and distribution of services and facilities. Comparison between the current location of facilities and the Travel Accessibility Standards using spatial GIS<sup>13</sup> analysis

<sup>13</sup> Geographical Information System (GIS) is software used to analyse the spatial (geographical) relationships between objects and data

can identify geographic gaps in provision where people have to travel unreasonable distances to reach infrastructure.

Comparison between the Building Condition audits, Fitness for Purpose assessments and the Provision Standards identifies where facilities are unsuitable in terms of their physical attributes.

Comparison between the capacity, availability and utilisation audits and the Provision Standards suggests where infrastructure is being over or under used.

These comparisons are projected into the future using Council's population forecasts and its' understanding of how future growth and development is likely to affect the size and makeup of settlements, transport patterns, and the nature of people's demand for services and facilities.

#### 12.3.5 Service-based Needs Prioritisation

The Service-based Needs Prioritisation stage identifies which of the findings from the Community Needs Analysis represent the most important areas of community need for each infrastructure type and each location. The prioritisation is carried out on a service-by-service basis by council's internal service managers who have an intimate understanding of community and service needs. Council officers consider the evidence and identify the gaps that are most significant and need to be taken forward to the Strategic Project Prioritisation Stage.

This stage identifies aspects of community need for infrastructure that will need to be addressed through asset management plans, capital projects and/or service improvements; it does not identify specific projects. It also identifies locations that are perhaps oversupplied and could present opportunities to rationalise existing infrastructure.

One of the Community Infrastructure Planning and Design Principles is that "Community infrastructure projects respond to priority community needs and service objectives and corporately agreed levels of service". Given Council's limited budgets for community infrastructure, the prioritisation stages of the Framework seek to prioritise 'needs' over 'wants' and address the most critical community needs first.

This approach is reflected in the Long-term Financial Plan (LTFP) 'Service level funding gaps will be identified and classified as primary or secondary in nature to clearly distinguish the cash flow requirements of maintaining existing service levels (primary gaps) and for service level enhancements (secondary gaps)'.<sup>14</sup>

### 12.3.6 Strategic Project Prioritisation

The purpose of the Project Assessment and Prioritisation stage (matrix 1 & the assessment criteria 2) is to consider projects that meet the priority areas of need identified through community consultation and the

\_

<sup>&</sup>lt;sup>14</sup> Council Plan 2020-2024 P10 point six

service-based needs prioritisation. Discussions between service providers and the community identify where multiple areas of need can be met through multipurpose facilities and where opportunities for alignment, collaboration, co-location and/or integration between services and projects exist.

Priority projects will need to provide significant strategic benefits to the broadest possible range of people.

### 12.3.7 Delivering infrastructure improvements

The funding, design and delivery of community infrastructure improvements can mostly be achieved through the *Asset Management Plans (renewal)* which are prepared subsequent to formal Council adoption of this report. These plans will identify specific *renewal* infrastructure improvement projects, their estimated cost, timing and funding mechanisms and are considered mostly '*Primary*'. As this process is focused on renewing infrastructure it is outside this Blueprint review. The '*Blueprint*' addresses '*Secondary*' gaps in service provision and are generally dealt with by accessing community grants, external grants and the limited funding available in the discretionary budget.

# 13 COMMUNICATION PLAN

The Blueprint review 2021-2036 recommended capital works assessment and prioritisation tools are what will be communicated to the community via a community engagement plan. The community engagement plan is critical to the success of this blueprint process to firstly test the process and secondly, from their input and reaction refine the blueprint process

### 13.1 Context

The South Gippsland Shire Community and Economic Infrastructure Blueprint (B/P) has been developed by Council to improve the management of and planning for, the future development of community social infrastructure for both Council owned and managed and non-council facilities. Since 2014 the B/P has evolved in response to community expectations and needs. This 2021 version includes some management tools identified by Council as critical to the continued development of community infrastructure management. The original Blueprint was successful in providing some guiding principles and key directions, these being generally adopted by staff in the infrastructure planning process, however they are not widely recognised by the community. Due to the demand for new infrastructure proposals from the Community, coupled with the a very limited budget, several key shortfalls in B/P were identified: -

- There was no process or method available to allow for a fairer, consistent and more transparent assessment of proposals
- No method of prioritisation of the assessment results
- Projects had limited analysis prior to listing in the capital works budget
- There was no single avenue for projects to enter council which resulted in an inefficient and at times uncoordinated results.

The responses to the above issues are what forms the current iteration of the blueprint and what will be communicated to the community. Community engagement is critical to the success of this blueprint process to firstly test the process and secondly, from their input and reaction refine the blueprint process.

### 13.1.1 Project Statement

(Refer to introduction)

Why is the engagement required?

To confirm or otherwise that the direction the Blueprint assessment, whether the application/ prioritisation process is acceptable, appropriate and viable within the broader community context.

What triggered the project?

A large list of unfunded capital works (upgrades, extensions and new projects) that continues to grow daily, places pressure on the limited funds available. The need to ensure adequate information about any

proposal is thought through early and to provide a more streamlined and efficient project delivery through Council.

What is the required result of the project?

A clear and transparent proposal process that gathers as much information as possible early in its inception which can then be assessed and prioritised in accordance with the B/P guiding principles and budgeted accordingly

• What stage of the project are you in? Has any related work/engagement been completed lately?

Process has been developed but is largely untested. The Blueprint process requires rigorous examination by the community to ensure acceptance

Preliminary consultation has been positive, the current COVID 19 situation has stalled that process.

Non-negotiables for the project are:

The Blueprint process may be non-negotiable

Negotiables for the project include:

 Desired outcomes can be discussed by the community to identify their concerns and views. To record any thoughts and ideas to improve the process or elements of the process then adopted where appropriate.

## 13.1.2 Stakeholders and Community

Aim will be to target existing community groups/forums, representatives can disseminate the Blueprint information out into their groups/communities. To include

- Cluster meetings.
- Hall network.
- Progress associations.
- Sport and Rec groups.
- Electronic media, Shire notice board, 'IN the Know" newsletters, Documents on display etc.
- Internal stakeholders.

# 13.2 Purpose and Goals

#### 13.2.1 Purpose

To inform the community of why there is a Blueprint process and what are its components and how they fit together to create a more efficient and transparent route to funding and delivery

To increase the understanding of the community of the B/P process, to record their reactions and assess the implications or consequences of their responses to the blueprint proposal

#### 13.2.2 Goal

To not only inform but to engage and elicit responses from the community that will enhance the resulting Blueprint documents/process for future use by the community and Council staff

## 13.2.3 Influence Analysis

Having identified who we will be engaging with and the purpose and goals it is necessary to identify how much influence the stakeholders will have on the project.

This engagement process has the opportunity to inform, consult, involve, collaborate or empower its participants by openly canvassing what is proposed and being prepared to evolve the blueprint process details in response to their feedback.

## 13.2.4 Principles and Approach

- Getting ready, what will be presented to the community and how?
- Activation, who and what will be involved in the presentation where and when?
- Participation, who will be at the presentation (numbers from where?) how will they participate
- How evaluation data can be collected at these engagement points? Notes taken and subsequent correspondence will be recorded. E-mail, phone, meetings.
- Analysis, review the responses collate and assess for inclusion into the document
- Feedback and reporting. Feedback and responses will be recorded as an appendix the final Blueprint document
- Success of the communication plan will be measured by the number of groups connected with,
   number of responses and the overall quality of the feedback

#### 13.2.5 Resources

Internal resources include

- Community strengthening group, access to their extensive networks is critical to the success or otherwise of this Community engagement plan.
- Council communications team
- Facilities TBA
- Projectors, tea coffee etc

External resources may include:-

 Use of meeting rooms in halls, hotels, other community meeting spaces. Venues depend on availability and COVID restrictions.

# APPENDIX 1. LIST OF STRATEGIES AND PLANS REVIEWED

Com	nmunity/SGSC Documents	Status	Comments
1.	@leisure - South Gippsland Regional Equestrian Exhibition Centre Feasibility July 2019	Current	Abandoned
2.	2018-19 Council Plan 2019 20 Annual Initiatives Version (1)	Current	Review in 2021
3.	2018-2020_Economic  Development and Tourism  Strategy Final	Current	Review in 2021
4.	Aquatic Facility Provision Prior to Aquatic Strategy Review	Current	Review in 2024
5.	Aquatic Facility Summary – 2019	Current	Review in 2023
6.	Art, Culture & Creative Industry South Gippsland Strategy 2017-2021	Current	Review in 2024
7.	Asset Management Strategy Adopted 24 April 2017	Current	Review in 2021
8.	Buffalo, Fish Creek community directions 2013	Out of date	Review in 2020
9.	Building Asset Management Plan 2017 (internal doc)	Update	Although still current Review in 2021
10.	Community Grants Basic Process	Update	Review in 2020
11.	Community Infrastructure Assessment 2013	Out of date	Blueprint review 2020
12.	Community Infrastructure Project Management Policy and Guidelines -Adopted	Update	Review in 2020
13.	Council Plan 2021 2024	Current	Review in 2024
14.	Draft SGSC S&R Infrastructure Strategy 2020-2030	Current	Review in 2024

Con	nmunity/SGSC Documents	Status	Comments	
15.	Dumbalk Community Plan 2012	Out of date	Review in 2020	
16.	Early Years Data Early Years Infrastructure Policy Framework March 2013	Out of date	Elements currently under review. Long term infrastructure planning is about to occur	
17.	Early Years Infrastructure Review Leongatha	Current	New infrastructure in planning stage	
18.	Foster Community Infrastructure Plan - Adopted 22 June 2016	Update	Blueprint will supersede this need	
19.	Foster Community Plan 2011	Out of date	Review in 2020	
20.	Foster Structure Plan June 2008	Out of date	To be reviewed in 2020/21 since review will still be going in 2021	
21.	Koonwarra Community Ideas Bank 2013	Out of date	Review in 2020	
22.	Korumburra Community Hub DRAFT 12/10/18	Out of date	Project has since been updated and is in final planning stages	
23.	Korumburra Community Infrastructure Plan	Update	Blueprint will supersede this need	
24.	Korumburra Revitalisation Project <b>2017</b>	Current	Review other elements than Hub	
25.	Korumburra Streetscape Masterplan	Current	Next step is detailed design	
26.	Leongatha Community Infrastructure Plan April 2014	Update	Blueprint will supersede this need	
27.	Library Plan 2017 2021 D1 WGRLC	Current	This plan was revised in 2020 review in 2024	
28.	Loch Community Directions 2010	Out of date	Review 2021	

Com	Community/SGSC Documents		Comments	
29.	Loch Community Plan Final 2010.	Out of date	Review in 2020	
30.	Long Term Financial Strategies 2018-19 October 2018 1	Current	Long view to 2033/34, reviewed annually	
31.	Meeniyan & Stony Creek Update 2011	Out of date	Review in 2020	
32.	Meeniyan Community Plan 2012?	Out of date	Review in 2020	
33.	Mirboo North Community Infrastructure Plan 25 June 2014	Out of date	Blueprint will supersede this need	
34.	Mirboo North Structure Plan Refresh - February 2020 Update Post Panel Report for Council Adoption - Amendment C115	Current	Mirboo North Structure Plan Refresh was finished 2015, updated 2020 and is about to be updated again shortly following our current bushfire work.	
35.	Mirboo North, Baromi Park Master Plan 2018	Current	Review 2022	
36.	Mount Best Community Hall and District Development Plan 2011	Out of date	Review in 2020	
37.	Municipal Health and wellbeing Plan 2017 2021 Final	Update	Review in 2021	
38.	Municipal Precinct Study 2014	Out of date	Review in 2020	
39.	Nyora Community Infrastructure Plan May 2014	Update	Blueprint will supersede this need	
40.	Nyora Community Plan Final 2010	Out of date	Review in 2020	
41.	Nyora Development Strategy 'Future Nyora' 2016	Current	Consider Nyora future development overlaps and expands on the 3	

Community/SGSC Documents		Status	Comments
			documents above, infrastructure direction.
42.	Nyora Structure Plan 2011	N/A	not really a document that is referred to now (best to refer just to framework plans in the planning scheme), not out of date or to be reviewed soon
43.	Parks, Gardens & Reserves Asset Management Plan 2017 - New Plan	Current	Incomplete Review in 2021
44.	Paths and Trails Strategy adopted 30 May 2018	Current	Review in 2022
45.	Poowong Structure Plan 2013	N/A	Not really a document that is referred to now (best to refer just to framework plans in the planning scheme), not out of date or to be reviewed soon
46.	Port Welshpool Marine Precinct Plan 2018	Current	Further work required.
47.	RSD Internal Audit - Budget Management for Capital Major Works Project	Current	Review in 2023
48.	RSD SGSC Report 2019 - Budget Management V3 (Draft Date 18 Feb 2020)	Current	Currently under review
49.	Sandy Point Community Plan 2017	Update	Review in 2021
50.	Sandy Point Urban Design Framework 2006	N/A	No review
51.	Social Community Infrastructure Blueprint 2014- 2029	Update	Review in 2020

Com	Community/SGSC Documents		Comments	
52.	South Gippsland Housing and Settlement Strategy 2013	Current	Just finished Amendment C90 which implemented final parts of this strategy	
53.	South Gippsland Shire Council - Sport Recreation Infrastructure Strategy 2020- 2030 draft	Current	Review in 2020	
54.	South Gippsland South  Eastern Districts Urban Design  Framework  Port Franklin, Welshpool,  Toora, Port Welshpool, Mt  Best, Agnes, Hedley	Current	Review in future existing reference document in planning scheme	
55.	South Gippsland Youth Strategy 2019-2023 FINAL	Current	Review in 2024	
56.	South Gippsland Community Grants Program Guidelines 2019/20	Update	Review in 2021	
57.	Strategic Risk Review, Grant Funding of priority projects and operational requirements November 2019	Current	Usually reviewed annually	
58.	Strategy and Audit for Social Community Infrastructure 2014 2029	Update	Currently under review	
59.	Sustainability Strategy 2016 2020 endorsed 24 Aug 2016	Update	Review in 2020/21	
60.	Tarwin River Precinct Plan 2019	Current	Community document	
61.	Tennis Facilities Plan 2017	Current	Review in 2021	
62.	Toora & District Community Plan Report Card Working Version 2013	Out of date	has been updated in 2020	

Con	Community/SGSC Documents		Comments	
63.	Venus Bay Tourism Precinct Plan 2020	Current	Commenced early design/planning	
64.	Venus Bay Urban Design Framework 2006	<b>Current</b> docu		
65.	Venus Bay Van Cleef Reserve Masterplan 2019	Current	Has this been included in Cap Wrx?	
66.	Venus Bay, Tarwin Lower Community Infrastructure Plan.2014.	Out of date	Blueprint will supersede this need	
67.	Waste Management Strategy 2016-2021	Current	Review in 2021	
68.	Welshpool & District Community Plan 2011	Out of date	Review in 2020	
69.	69. SGSC Open Space Strategy 2007		Currently being reviewed and updated	

# APPENDIX 2. PROPOSAL APPLICATION GUIDELINES

logo

# SGSC Capital Works Proposals Application Form & Guidelines



# 1. INTRODUCTION

Council supports the assessment of community infrastructure proposals against a series of criteria to determine a priority status with the allocation of Council's Capital Works funding.

Capital works proposals are improvement works that the Council carries out on its and sometimes other community managed community infrastructure. Council funding can assist Capital Works Proposals in the following areas:

Parks and Gardens, open space and infrastructure e.g. Playgrounds, skate parks .
Meeting rooms and community spaces such as neighbourhood houses/community hubs
Multipurpose district community hubs
Early Years infrastructure
Libraries
Outdoor Pools
Indoor Leisure Centres
Caravan Parks
Shared paths and cycle paths including horse trails
Youth Spaces
Public Toilets
Community buildings including. community hall facilities; e.g Scout Pavilions
Recreation Reserves and associated amenities; e.g. Coaches boxes, scoreboards, playing
nets etc.

There are two avenues for Capital Works proposals to be included in the Capital works budget.

1.	The	e capital works proposals can be included into Community or Council planning documents
	suc	h as;
		Community planning documents (Town Plans)
		Council planning strategies, studies, service plans, structure plans and frameworks and
		asset management plans
		Recreation Reserves master plans and strategies
		Park master plans.

Note: Council and community planning documents may be developed and/or reviewed on an annual or longer cycle (up to four years) so it is important to engage in the community infrastructure planning process and submit any proposal as the opportunity arises.

Also, proposals submitted for funding could be considered for Council endorsement for external funding programs, such as the Sport and Recreation Victoria's <u>Local Sports Infrastructure Fund</u>

Alternatively, proposals can be submitted as a part of Councils annual capital works budgeting
process, applications received after the closing date below (in *Timeframes* section) will not be
considered by Council.

For Council to further consider your request for Capital Works funding, please complete the attached application form (providing supporting information where applicable) and submit the proposal into the appropriate strategic plan or directly into the Capital Works Budget by the nominated closing date.

If the proponent is not seeking funding for a Capital Works Program proposal, the Community grants application form can instead be completed. This can be obtained by contacting Council's community strengthening team by downloading the Community Grants form from the Council website.

# 2. APPLICATION PROCESS

There are six key steps which all proponents need to be aware of in the Capital Works application process. These being:

- **1.** Download and complete Council's Community and Economic Infrastructure Blueprint Proposal application form and an information pack or contact Council via <a href="mailto:infrastructureIdeas@southgippsland.vic.gov.au">infrastructureIdeas@southgippsland.vic.gov.au</a>.
- 2. Should Council Officers require further information about the proposal application, you will be contacted as a follow up meeting may be required (booking required).
- **3.** Should the application require Council contribution funding, the application would need to be included in a Community/Council recognised *plan*, *strategy*, *or* submitted to Council prior to 1 August, in order to be considered for the future Capital Works Program.
- 4. Staff from Council's Asset management unit will assess the application, assign a reference number, and either add it prioritised for consideration as part of Council's Capital Works Program or recommend an alternate option (i.e.: different funding program, request additional information to resolve questions arising from the assessment process etc.).
- **5.** Council's draft budget for the following year will be released in May, with all the prioritised proposals for the coming year included.

<b>6.</b> Pr	oposal initiators will be notified of the outcome of their request when the budget is confirmed in ly.
2 (	DBJECTIVES
	be eligible for consideration as part of Council's Capital Works Program, the proposal must
uemonstra	ate it meets a number of the following principles <sup>15</sup> .
0	Maximises community benefit by promoting access, inclusion and building social connection
	<b>Undergone strategic Community Infrastructure Planning</b> to ensure the proposal aligns with Council strategic direction.
0	Asset Management principles and some basic fundamentals are considered to ensure community facilities are multi functioned (where possible) well maintained, well managed, fit for purpose and in the best position.
	That the proposal meets the level of <b>Service and use</b> of the facility and will meet the community's needs now and into the future
	All levels of <b>Risk</b> are considered and implemented to safeguard the facility for all concerned
0	Any proposal must be <b>Financially</b> justifiable and achievable, through good planning and analysis e.g. business case
4. P	ROPOSAL EVALUATION
4.1 Evalua	ation Panel

 $<sup>^{15}</sup>$  From the community and economic infrastructure blueprint guiding principles

An evaluation panel consisting of community members appointed by Council, known as the Community Infrastructure Advisory Committee (CIAC), will assess all costed community infrastructure Capital Works proposals and recommend a priority listing to Council.

Dependent upon the nature of the proposal, the evaluation panel may co-opt other members to obtain specialised advice relating to proposals.

## 4.2 Evaluation Criteria

In the evaluation of each proposal, the evaluation panel will consider how the proposed proposal meets the following principles (as designated within South Gippsland Shire Councils *I Community and Economic Infrastructure Blueprint 'assessment criteria'*) scored against those principles designated weightings:

*I.e.* how the proposal will

	Drovido	maximum	Communi	tu hana	fi+. 200/
_	Proviae	maximum	Communi	tv pene	TIT: 3U%

- □ Contribute to the community infrastructure planning process; 25%
- Maintain or enhance current Service and use; 15%
- Demonstrate that it is financially sound and achievable;10%
- Follow sound Asset management principles and provide some proposal basics; 10%
- □ Undertake a Risk analysis (all levels) to ensure proposal is safe and fit for purpose; 10 %

### 4.3 Interviews

The Evaluation Panel/ Council officer may invite applicants to an interview to discuss the application at further length. This can be booked when first applying.

# 5. OTHER CONSIDERATIONS

Where applicable, sufficient evidence of proposed Group/Club financing for the proposal
must be provided (i.e.: Bank Account Statement, Bank Guarantee etc.) if applicable e.g.
Community/Council partnerships.

- □ Council will not act as guarantor for loans arranged by the Group/Club to assist the financing of proposals.
- All applications will be considered in accordance with the Council's 5-year Capital Works Program and reviewed thereafter.
- Council may choose to delay consideration of proposals to meet its Capital Works Program or to allow for future proposal planning to occur.
- For a proposal to be assessed, all supporting information must be provided. This includes but is not limited to designs, site maps, cost estimates etc. Council accepts no responsibility for incomplete applications.

# 6. TIME FRAME

Currently Community plans can span several years between rewriting, this application form will allow community groups to ensure proposals are ready to be included in their community plans and strategies to be forwarded to Council.

Council strategies ideally cycle through every 4 years, it is important to ensure community proposals are included in this process.

Community facilities can develop management plans and strategies to assist in future planning and help guide that facilities' development by using them to secure funding from a variety of sources including this process.

An indicative timeframe for the development of Council's Capital Works Program is detailed below:

Closure of applications August

Assessment of applications September- October

Announcement of Council's draft budget May Confirmation of Council's budget July

# 7. FURTHER INFORMATION

Requests for further information can be directed to: infrastructureIdeas@southgippsland.vic.gov.au.

# 8. RELATED DOCUMENTS

	Council Pla	n 2017	2021
ш	COUNCII PIA	n /UI/	7071

- ☐ Asset Management Strategy Adopted 24 April 2017 (2)
- Municipal Health and Wellbeing Plan 2017 2021 Final
- 2018 2020 Economic Development and Tourism Strategy Final
- Capital Works Policy
- Recreation Reserve Management-Framework-August-2016
- □ 2020-2030 Sport & Recreation Infrastructure Strategy Draft
- Sporting Reserve and Facility Development Guidelines Policy
- Aquatic Facility Provision Prior to Aquatic Strategy Review
- Tennis Facilities Plan 2017

- Seasonal Tenancy Responsibilities
- □ Paths and Trails Strategy adopted 30 May 2018
- Community Plans and Strategies

The above documents can be found on Council's website at <a href="www.southgippsland.vic.gov.au">www.southgippsland.vic.gov.au</a>

# APPENDIX 3. PROPOSAL APPLICATION FORM

# South Gippsland Infrastructure Proposal Application Form

Please ensure you have read the accompanying information documentation before completing and submitting the following application form:

# South Gippsland Shire Council Blueprint Proposal Application Form

Please ensure you have read the accompanying information documentation before completing and submitting the following application form:

# Section 1. : Applicant Details

Proposal initiator	
Name:	
Postal Address:	
Postcode:	
Telephone:	
Fax:	
Principal Contact	
Name:	
Position:	
Telephone: (BH)	(AH)
Mobile:	
Email Address:	
Is your organisation incorporated?	□ Yes □ No
Incorporation Number:	

ABN Number:				
Is your organisation regi	stered for GST? 🗆 Yes 🗆 I	No		
Site Details				
Name:				
Address:				
Partnership Details (for applicable)	this proposal, is your group in pa	rtnership with any ot	her group/authority, leave blank if r	ıot
Name	Contact Name	Telephone	Email Address	
			_	
Site Location of Proposa		ion highlighting v	where on the respective site t	hρ
	-		ndicating the exact location of t	
		•	eideas@southgippsland.vic.gov.a	
via email.				

# Section 2. Proposal Details

Owner	ship	
0	wns the land?  DELWP/Crown  Council  Freehold title  Other	
DO you	have evidence of permission from the land owner?	
	Yes No Other	
Propos	sal Type	
0	Open space (Inc. Parks and Paths and trails) new/upgrade/development Building, new/modification upgrade/extension Streetscape upgrade/development Sporting facility upgrade/development Other (please specify)	
Does th	ne Proposal meet the standards/legislation/codes applicable to it?  No  No  No	
	If no, why?	

roposal Summary lease outline the Capital Works that your community is proposing.	
Proposal Benefits	
Please provide details of the community benefits of the proposal and the community need or	needs i
esponding to.	
roposal Reach	
lease highlight how the proposal benefits the widest possible community and/or encourages par	
articularly by members of traditionally disadvantaged groups (i.e.: disability, women, child	iren, ol
dults, CALD).	

# **Proposal Plan**

Please provide specific proposal details, including cost estimates, initial designs, site maps and propo timelines. Please attach supporting information.							

What makes the proj	ect special?
Please highlight how	the proposal encourages innovative approaches to address items including risk
management, inclusiv	re design, multi-purpose use and environmental sustainability.
Proposal Support	
Please provide details	of how the proposal is strategically supported by local or Council plans and strategies,
regional plans and/or	State Sporting Associations/Peak Bodies planning documents. Also, please ensure any
relevant letters of sup	port are attached and record of community discussion.
Section 3.	Funding Details
Proposal Budget	
Please indicate the to	tal cost of this proposal and the anticipated sources of funding.
Total Cost	\$
. 5 (4) (5)	٧
How was this cost det	ermined?
Ouote (Pleas	e attach a copy of quotation/s)

Other (Specify)							
Funding							
Funding sources  Plags a provide supporting evidence for all fu	unding sources i.e. bank statements or loan details						
rieuse provide supporting evidence for an ju	maing sources i.e. bank statements or loan details						
Community Contribution	\$						
Council Funding Request	\$						
State Government	\$						
Federal Government	\$						
Other (e.g. sponsorship etc)	\$						
Please specify							
Amount requested from council	\$						
Total Funding	\$						

<sup>\*</sup> Please note council do not permit in-kind or voluntary labour and donation of materials for Capital Works proposals.

# Section 4. : Further Information Please provide any further details you believe necessary for this application. Section 5. : Declaration

I understand this is an application only and may not result in funding approval.

Please advise Council of any information changes.

Signature: \_\_\_\_\_\_Date: \_\_\_\_\_

Printed Name: \_\_\_\_\_\_

# Section 6. : Submission Details

This form along with any other supporting documentation is to be returned to via e-mail to <a href="mailto:infrastructureideas@southgippsland.vic.gov.au">infrastructureideas@southgippsland.vic.gov.au</a>

For any further information regarding this application or the Capital Works Program please do not hesitate to contact Council

Proposals are considered by Council's Community Infrastructure Advisory Committee and recommendations made to Council.

# APPENDIX 4. TRIAGE 1 ASSESSMENT MATRIX NOTE:

This proposal assessment example is listed with the all proposals and ranked by weighted score, this example will be compared to all the other scores, and prioritised.

		RAW SCORE OUT				
INITIAL TRIAGE	ASSESSMENT CRITERIA	of 10 Hm Evidence - 0 Same Evidence -5 Evidence meetr all	¥EIGHTING (²)	TOTAL SCORE	Score	Feedback
	Halli Paryone and Plenible	iti- 18		Ban Soor o Wrighting  o 18		
	Community Brandil (direct and indirect)					
Community Benefit	Social Constelled		30	19.5	6.5	
	Pablic Cassallalian Parlacrabiga					
	Drangraphian					
	Caleboral/Seasonal narialism Service demand					
Community Planning	Clear relationship to obsolegio importante demonit plan Addressante bloopsial trigger adoubation Demonsted reidener		25	11.25	3.75	
	Crass premission raidrage					
	Allernalise splissa Palare Blilinalisa					
	Birrarshy of Importance			40.405	6.75	
Sertice	Louds of Section		15	10.125	6.75	
	Pinannially Soulainable					
	Pasiaras saur					
	Ei- l-pl					
Finance	lanner Fanding Libeliband of Panding		10	3.75	3.75	
	Espesdilare					
	Life Cyale Caaling					
	Prajeal Eashling/Preliminseq Caula					
	Annel Hanagenenl/Hainlenanne Annel Inlegealinn					
	Eales physical elements					
Proposal	Acroila Talor/Doill Environment					
Basics	Sile Sailabilily		10	8	8	
	Legislalisa					
	Land searce seasons					
	Brgalier layasl					
	Grarral Bish					
	Pinannial Bink					
Risk	Begalalianal Bink		10	3.75	3.75	
	Safelq					
	Essireseral Risk					
	Sub total / 60	0				
	Total / 100			56.375		

This detailed checklist can be applied as a guide or reference to data gathering for any proposal or scored as shown

talled	cnecki	ist can be app  Initial Proposa		le or refere	ence to d	ata gathe	ering for a	ny pro	oposal o	or scored as sho	wn					
				Location												
		Proposal Sponsor:			Leongatha											
		Proposal Manager: Proposal Department:		Asset Class	Library											
		Date: Assessed by:		Planning document REF	WGRLC Plan											
		Proposal Management Approach:														
Weighting	Guiding Principle	Assessment Criteria					Assessi	ment Sco	re							
	I	Asset Management/Maintenance	0 (triggers review or ineligibility	5 Substantial impact on AM and	10 Impact on AM and	15 Some impact on AM or	20 Little impact on AM or	Raw Score	Re-submit extra documentation	Comments	Scored Yes/No	Considerations	Weighted Score	Priority Order		
	<u>s</u>	Asset Management/Maintenance How does the proposal impact on the existing maintenance and service levels? Lifecycle Maintenance	Heavy impact on AM and maintenance/op costs excessive. Budget blowout = Review No consideration = Review	Substantial impact on AM and maintenance/op costs. Budget cannot be sustained Extremely costly to maintain for	maintenance/op costs moderately known. Budget deficit Benefits outweigh costly	op/maintenance costings mostly known and understood fits budget Lifecycle cost considered no	op/maintenance costings well understood and accurately reflected	0			yes					
	Basics)	Lifecycle Maintenance How has the proposal considered the resourcing of this? How much will it cost and who will pay? Asset Integration (Functional and Visual)	Negative is detrimental to its surrounds	council	maintenance cycle	responsibility assigned.	Low lifecycle costs, considered and built into proposal Integrates with and adds	5			yes					
		Asset Integration (Functional and Visual) thow does the proposal fit in to the local environment (built and natural) both visually, aesthetically, traffic flow and access? Ancillary Asset Components & Cost Are there any unidentified extras needed for	Many uncosted ancillary components results	Basic integration with and adds no value to existing infrastructure, environment 10% considered there are several	Somewhat integrated with and adds some value to existing infrastructure 50% considered there are a	Fairly well integrated with and adds high value to existing infrastructure and surrounds 80% Considered and included in	Integrates with and adds significant value to existing infrastructure and surrounds All Ancillary Components have	10			yes					
	(Proposal	Are there any unidentified extras needed for this proposal to function well? E.g. Carparks, lighting, drainage? Amenity Value How does the proposal fit in the context of the	budget blowout (and risk to council) re submit If detrimental to Amerity Value/Built	anciliary costs identified, cost to Council/stakeholders may blowout No improvement to Amenity/Built	few ancillary costs identified, cost to Council/stakeholders may blowout Some Improvement to Amenity/Built Environment	the proposal costings  Improvement to Amenity/Built	been considered and costed in proposal Significant Improvement to Amenity/Built Environment	15			yes					
<b>%0</b>		elements that contribute to the overall character or enjoyment of an area. For	Environment, re-design and re-submit	Environment	Amenity/Built Environment	Environment	Amenity/Built Environment	20								
7	ement	example, open land, trees, historic buildings and the inter-relationship between them, or less tangible factors such as tranquility Site Suitability	If location is not suitable, allow re-	Proposal is somewhat suited to the location	Proposal is adequately suited	Proposal is very well suited to	Proposal is ideally sited for the location and complements surrounding infrastructure				yes					
	nage	Site Suitability Suitable topography, access to utilities and services, safety, lack of contamination, access (pedestrian & Vehicular), lighting, links Code Adherence Does the proposal meet all legal requirements.	Contravenes design codes, standards or legislation	Minimal adherence to design codes, standards or legislation or not		Mostly complies with design , codes, standards or legislation	surrounding infrastructure  Meets all design codes, standards and legislation and				yes					
	Manage	Code Adherence Does the proposal meet all legal requirements, Codes, Aus. standards? Planning Scheme Unintended Consequences May cause loss of business, negative environmental impact, overloaded sewer,	Significant unintended consequences/negative impact/ re-design	considered Several unintended consequences/Negative Impact	standards or legislation  Some unintended consequences/Neutral Impact	Negligible unintended consequences/positive Impact	has them designed into the proposal No Unintended Consequences/positive Impact	15			yes					
	Asset	environmental impact, overloaded sewer, power outage etc i.e. proposal causes decline in service else where	consequences/negative impact/ re-design and re-submit					10			yes					
	4			Asset total sco				95					5.94			
		Multi Purpose and Flexible How does the proposal increase number of uses/user type? Does the proposal consider changes of use into the future.	Intentionally leave blank	Stand-alone inflexible or restricted use.		combines several existing community functions/assets	Proposal combines several assets, services/functions, commercial and social	0								
		Freedom of Access How does the proposal demonstrate inclusiveness and not restrict entry to others? Community Benefit (direct and indirect)	Intentionally leave blank  The outcomes will not benefit any of the	Restricted  The outcomes will benefit up to	Semi Restricted  The outcomes will benefit up	Semi Open  The outcomes will benefit up to	Open for all  The outcomes will benefit up to	10								
		How and how many people does this proposal positively affect? Does it provide value to the community? Participation	catchment demographic or community members Proposal reduces participation	20% of the catchment demographic Participation does not increase	to 50% of the catchment demographic Minimal participation increase	80% of the catchment demographic Some participation increase with	100% of the catchment demographic  Proposal has clear evidence of	15								
		How does the proposal demonstrate there will be an increase in participation? Proximity/Driveability Is the proposal readly accessible to its user	Location remote from user catchment, discourages use	Readily accessible e.g. Max. 20 min drive	anecdotal evidence  Readily accessible e.g. 800 m from user catchment local	evidence  Is conveniently located to user catchment 400 m neighbour	significant increase in participation Is readily accessible by public transport, foot, car, cycle etc.	20								
	Ħ	group? By foot, car, public transport, cycle , horse, etc. Social Connection Does the proposal encourage social connectivity? How? e.g. opening times, marketing, inclusiveness, broader demographic	Discourages social connection re submit/ or ineligible	Limits social connection	Neutral does not change	Social connection is improved by a demonstrated process	Social connection is significantly improved	10								
	Benefit	Physical Access, DDA	Proposal goes against Access guidelines and legislation. There are physical barriers	Proposal does not address Access guidelines	Proposal partially addresses Access guidelines	Proposal addresses access guidelines and actively	Proposal exceeds access guidelines e.g. DDA. People of									
25%		Does the proposal meet with any DDA requirements? Does the proposal provide suitable physical accessibility?  Public Consultation Has this proposal undergone a suitable	legislation. There are physical barriers limiting access Strong opposition or no consultation	guidelines  No community support or inadequate process	Some Support but consultation process could be	encourages physical access  General community support, good consultation process	guidelines e.g. DDA. People of all abilities are encouraged to access this proposal Unanimous support for proposal through a rigorous consultation	15								
~	Community	consultation process that was open inclusive and transparent? Portfolio Balance	Negative effect on asset portfolio	Mild negative re-balancing of asset portfolio	expanded This Proposal slightly rebalances asset portfolio	evident  This Proposal somewhat rebalances asset portfolio -	This Proposal significantly	15								
	So	How does this proposal impact on the building/open space portfolios? e.g. Too many playgrounds not enough public art? Public toilets against Meeting rooms. Does the proposal actually meet the community needs?				positive	rebalances asset portfolio - positive in sector	5								
		Environmental Impact How does the proposal impact on the immediate and broader natural environment? Contamination/remediation?	Catastrophic Impact = ineligible	Negative Impact / re submit	No Impact	Some positive Impact improves existing natural environment		10								
		Missing Out Who will be disadvantaged by this proposal, how and by how much? Gender? Other communities?	adverse impact on other services/proposal opportunities  Intentionally leave blank	proposal may need changes to addresses a negative impact	Neutral  Partnerships are limited or	Adds some value to other services/proposal opportunities	Adds value to other services/proposal opportunities	15								
		Organisational Partnerships What are the partnerships formed to deliver this proposal and are they needed? Positive? Constructive? Share responsibility?	intersocially leave blank	Partnership is sheric	don't have the capacity to contribute to the developmen of the proposal	and contributing to the proposa	The partnership is a l collaboration, is integral and will add value to proposal	5								
			Com	nmunity Benefi	t Total			115					11.98			
		Financially Sustainable An assessment that a project will have sufficient funds to meet all its resource and	If proposal is weak with no financial considerations, allow re-submission	Preliminary business case (costings) needs development does not indicate sustainability	Average business case, loooks finacially sustainable but needs further checking	Good business case and easily confirmed	Excellent Financial Model verified by audit									
		sufficient funds to meet all its resource and financial obligations, now and into the future. Does this proposal come with an adequate business case commensurate with its size? How this project been thought out financially Economic Impact (local) Does this						5								
		proposal benefit the groups financial situation making it more resilient?	Intentionally leave blank	The proposal has no potential to generate any economic activity for the proponent	The proposal has potential to generate small levels of economic activity for the advocating group Less than 50 % of External	The proposal has potential to generate medium levels of economic activity for the group and local area	region	10								
	_	Identification of Funding Does the proposal identify how it is to be funded/ by whom?/when. Expenditure	If proposal does not show this, allow re- submission  If proposal does not show these, allow re-	100% Council funding Proposal costs are somewhat	Funding  Proposal costs are developed	50 - 60% of External Funding Proposal costs are reasonable	Proposal costs are extremely	5								
40%	Financial	Do the financial details for the proposal show and income/ expenditure analysis? Quotes/ cost estimates? Design, material, plant, labour costs. Future maintenance costs? Is	submission	undeveloped for size and scope of Proposal and are limited in detail and accuracy. More work is need in finalising expenditure and future maintenance costs.	for size and scope of Proposa and appear to be detailed and accurate. Will need verification	for size and scope of Proposal and are reasonably detailed and accurate, may need verification.	well developed for size and scope of Proposal and are very detailed and accurate.	5								
_	뜐	the proposed budget realistic? Impact on Council Budget Can Council fund fully or contribute to this proposal in the short/medium / long term or at all? If so what misses out? Compliments	If proposal does not show this, allow re- submission	Budget would need to be applied for. No existing money allocated	Partially funded in LTFP - no seed funding, relies on grant funds not yet approved. Requires budget	Partially funded LTFP, seed funding for grant available	Fully Council funded in LTFP	0								
		'Identification of Funding 'criteria above Economy/ Business Environment (Broader view) is there any impact on the local/district/regional economy? Does the proposal contribute economically in anyway?	The Proposal may adversely impact on the growth of the local economy	The Proposal will have no impact on the growth of the local economy or does not protect/enhance nor detract the natural business	The Proposal will result in a marginal increase on the growth of the local economy	The Proposal will result in an increase on the growth of the local economy or may enhance	The Proposal will result in a significant increase on the growth of the local economy or									
		proposal contribute economically in anyway?		detract the natural business environment of the area.	or marginally protects/enhances some aspects of the business environment of the area.	the business environment of the council area in a sustainable manner.	e protects/enhances the business environment of the council area in a sustainable manner.	20								
				Financial Tota				45					3.75			
		Demographics What is the demographic cohort for the proposal and does the proposal actively target it? Is there any evidence to support any such?	The Proposal is targeted to a very small localised group and not aligned to broader community needs.	The Proposal marginally targets the broader community in terms of age and interests. Narrow demographic with low numbers	section of the local community in terms of age and interests, Broader age	The Proposal strongly targets a substantial cross-section of the community in terms of age and interests.	The Proposal strongly targets the entire the community in terms of age and interests.	15								
		Catchment/Seasonal Variation	Vastly out of all proportion to the estimated user number	Proposal too big/small for user	Proposal is seen as too large	Suitable for user number expectations	Meets all user criteria and may									
		Is the proposal proportionate to the demographic size? What is the forecast catchment population (see above) Does it address seasonal use? Can numbers be quantified at a local/ district/ regional level?	user number	numbers (see Triggers), ABS figures town size etc.	for town population but with seasonal population variation might be suitable	expectations	significantly increase current user numbers. An district/regional attractant?	5								
		Housing and settlement strategy 2013, Town hierarchy, ABS figures etc. can be used as a catchment guide and to determine possible user numbers.														
	6	Service Demand What effect does the proposal have on existing service levels of the facility /space?	Proposal will have a negative impact on the existing service demand	Proposal has a neutral impact on service demand and does not increase service level	Proposal has a neutral impact on service demand and does slightly increase service level	Proposal has a large impact on service demand, and increases service level, may trigger the need for surrounding	Proposal provides a higher level or capacity of service, OR, Proposal required in order to comply with legal or statutory	10								
	Planning	Environmental Impact How does the proposal impact on the immediate and broader natural environment?	Catastrophic Impact = ineligible	Negative Impact / re submit	No Impact	infrastrucutre to repond Some positive Impact improves existing natural environment	provisions. Significant positive impact	15					0			
*		Contamination/remediation?  Meets Blueprint Ratios/Triggers Test proposal against Blueprint infrastructure triggers and ratios for guidance on need	Little or no adherence to Blueprint , does not meet Councils strategic infrastructure aims = ineligible	Proposal reflects moderately to Blueprint ratios and triggers	Proposal correlates partially with Blueprint triggers and ratios	Somewhat addresses a gap in supply identified by B/P ratios and triggers	Resolves gap in supply identified in the B/P infrastrucutre ratios and triggers and significantly	15								
15%	Community	Community Management- Project Proposal Land Tenure/Authority	Private Land without a community function or where state of federal is in direct control	Private Land with community function or Crown Land - Local	Crown Land - Community Managed	Crown Land - Council Managed direct or through committee	meets Councils strategic direction Council owned	20								
	E	Documented Evidence Does the proposal provide clear and substantiated evidence of need/ user	=ineligible  No evidence of need =ineligible	Manager Little evidence of need	Need somewhat identified/developed	Well developed case for need identified	Clear identifiable need, may also address safety/legislative/ environmental/ economic needs	10								
	రి	numbers/ community benefit/ community support etc in the proposal application? Further Research Required Has the proposal been fully developed? If not what further research is required?	Amount of research required exceeds need	Re submit with more information	Some extra reasearch/study required	Some research/ study required, e.g. Feasibility/ structural etc.	No extra study required	0								
		Land Owner Consent for Proposal Does the land owner/manager agree with this proposal? Evidence? Group Permission Evidence	Landowner does not consent, resubmit with more information  The auspicing group does not consent	Landowner not consulted, re-submit  No evidence of the auspicing	Landowner needs convincing  Anecdotal evidence of the	Landowner provides conditional consent  The auspicing group has given	Landowner provides written consent  The auspicing group are	15								
				Has the proponent received Group/ community body consent?  Alternative Options What alternative options are there? Is this project normally or	=ineligible  There is an existing viable alternative =ineligible	groups' consent resubmit  Alternative may exist but needs development	auspicing groups' consent Alternative may exist but has seriuos shortfalls	written consent  Proposal is superior to any alternative	forwarding the proposal  There is no viable alternative to the proposal	20						
		able to be provided by others i.e. Private Alternate Physical implementation of infrastructure, Alternate Supply of Infrastructure, Alternate Management options						5								
				Planning tota	nl			130					8.86			
		Risk A general overall risk assessment on eventuality of successful completion of proposal. Environmental risk	There are extreme risks associated with the proposal = ineligible	There are high level risks associated with the proposal	There are medium level risks associated with the proposal	There are minimal risks associated with the proposal	There are low level risks associated with the proposal	0								
*	~	Financial Risk  Financial Risk  To Council, community, fund contributors  Reputational Risk	>\$10 - \$50 million = ineligible	\$2 - \$10 million	\$200,000 - \$2 million	< \$200,000 Adverse public relations	No financial risk	5								
10%	Risk	To the proposal partners  Safety - Risk  What is the safety risk to users? What are the	Potential for an inquiry / legal action which may threaten existence of the council = ineligibility May result in a fatality, catastrophic = ineligibility	Major and on-going public opposition with long term impact or the council Extreme and may result in multiple medical treatments/lost time injury	Significant adverse publicity - a Proposal or operation may not recover Medium, may result in Medica treatment for injury	recoverable over the long term	Resolves existing safety issues and is demonstrably safe &	20								
		results of a safety risk assessment		Risk Total			meets all design standards	35					4.38			
		Future Utilisation How does the proposal change the use of the facility should increase by patronage/time/space	Decrease in current usage	No increase in usage from current usage	small increase in usage from current usage	Strong Increase from current usage	Significant and long term increase from current usage	0								
	a a	Hierarchy of significance How does the proposal fit into the town /service hierarchy? Levels of Service Does the proposal improve	someone's' personal agenda with no other impact etc.  Large potential for Service Creep/fundability	Neighbourhood  Small potential for Service	Local  Does not change service	District  Adds value/quality to Service	Regional  Improves and expands the	15								
10%	Service	and/or increase/expand or add to the quality of the existing service level? Equity/Proportion Does it address an existing inequity in infrastructure or service or portfolio balance		Creep/fundability issues  Identifies an inequity in service / infrastructure but solution is not in proportion to it	level/quality	(not bigger just better)	Addresses a significant shortfall in equality of infrastructure and	0								
	Se	infrastructure or service or portfolio balance proportion  Functionality How does the proposal affect the existing functionality of the facility?	Reduces the functionality	proportion to it  Does not alter the functionality	Neutral to existing functionality by improving site	service/infrastructure Improves existing functionality redesign	/ or service. E.g. Fixes hazard Significantly improves existing functionality through innovation	5								
				Service Total	facilities			30					3			
*			CUDT													
80%			SUB I	OTAL SCORE				450					40.00			
20%	Planning	Assessment Criteria	0 (triggers review or ineligibility	100	250	350	460	Raw Score	Re-submit extra documentation	Comments	Scored Yes/No	Considerations	Weighted Score	Priority Order		
7	Pla	Clear relationship to Strategic Importance/Council Plan Does the proposal exist in a community or Council plan/strategy?	No contribution to Council or Community objectives. Is not planned. Resubmit into strategic document e.g. Community Plan, Sport and Rec Strategy	Moderate contribution to Council objectives. Appears as an undeveloped proposal in a Strategy or plan/ Site management plan	Significant contribution to Council and Community objectives. Identified in a plar - Community Plan	Major contribution to Council and community objectives. Prioritised and developed as planned objective/ Strategy	Critical contribution to Community and Council objectives. Highlighted in a Plan/Major Strategy	350					15.56			
100%				AL SCORE				800					59.26			
												1				

# APPENDIX 5. RISK ASSESSMENT MATRIX

The Risk assessment matrix is used to quickly assess the likelihood of an incident occurring and its corresponding consequence. This matrix uses the standard risk/consequence table and can be used for most categories of risk, general, safety, reputational, non-completion and failure.

Risk As	sessment	Likelihood of Risk  Consequence of Risk		Risk I	Rating		
What is the Likelihood and Consequence of Risk due to the project not proceeding?		Unusual but possible		Major			Medium
				Estimated Cost		\$	80,000

The cost component reflects early estimates by the proponent and/or the SGSC staff.

# APPENDIX 6. PROJECT SIZING AND COMPLEXITY MATRIX

This matrix provides a ready reference regarding project size and complexity. These are not mutually exclusive when costs are considered. E.g. a lower value job may be very complex and large, complexity assessment can be an indicator of the planning and project management resources that may be required complete a job. These resources are often hidden, not fully considered or not fully costed at the projects' inception, often contributing substantially to the final cost. When these resources are absorbed without due consideration (funding) in an organisation other projects can be negatively impacted as result.

This matrix can assist in triggering the background resourcing need question at the proposal initiation.

				Assessment	
					-
					-
Standard Project	Task or Minor Works	Complex Project	Programme	Assessment	puts to Assessn
ness Significant contribution to business objectives	Minor contribution to business objectives	Major contribution to business objectives	Critical contribution to business objectives	Task or Minor Works	Council Plan Themes
e to a The outcomes will be visible to a Department Manager.	The outcomes will only be visible to a Line Manager.	The outcomes will be visible to the organisation as a whole.	The outcomes will be visible both inside and outside the organisation.	Standard Project	
Work outcomes have minor operational impact.	The outcomes have no operational impact.	Work outcomes have major impact on operations.	Work outcomes have major impact on operations and customers.	Complex Project	Resources, financial, policy, procedure, compliance
Fort < Budget < \$150K and/or work effort < 26 weeks FTE	Budget < \$5K and/or work effort < 3 weeks Full Time Equivalent (FTE)	Budget >\$150K and <\$2M and/or work effort > 26 weeks FTE	Budget > \$2M and work effort > 52 weeks FTE	Simple Project	External budget and/or work requirement
to 11) Medium in-house project team (12 to 20)	There will be no more than three people doing the work.	Large project team with external contractors and consultants	The team is complex, involving staff from numerous departments, contractors, consultants and regional input.	Complex Project	
There are many stakeholders in one or two departments	The Line Manager is the only stakeholder	There are many stakeholders in the whole organisation	There are many stakeholders in the whole organisation and/or from external organisations	Standard Project	
Some requirement uncertainty, minor changes during project	Clear fully-defined agreed objectives and the solution is not complicated	Major requirement uncertainty, major changes during project	The vision is clear and there are many options for delivery of the strategy	Simple Project	
Some major dependencies but considered low risk.	No dependencies.	Major high-risk dependencies.	Major high-risk dependencies over the life of the programme.	Programme	
Several (2 to 5)	None	Many (6 to 10)	Multiple (>10)	Task or Minor Works	Sponsor decision points
rity The work has some linkages or er interfaces to other projects or k. interrelated work.	The work is standalone.	The work has critical or high priority linkages or interfaces to other projects or interrelated work.	All related projects or interrelated works are managed by a single governance group.	Complex Project	
There are medium level risks associated with the work.	There are minimal risks associated with the work.	There are high level risks associated with the work.	There are extreme risks associated with the work and the change processes.	Complex Project	Organisational breadth of change
standard Project pach, usel of the project rol to small processes and people lightly, Apply project governance.	Task or Minor Works Don't over complicate the approach. Administer enough project control to manage the project.	Complex Project Rigorously apply the project management method. Formally manage work packages, especially with external deliveries and apply project governance.	Programme Apply programme management method on top of the project management method and apply project governance.		
		Project Sizing /	Assessment	Standard Project	
_	project.		Project Sizing A	Project Sizing Assessment  oject requirements need to be taken into account that may cause you to ove	Project Sizing Assessment  Standard Project  Standard Project  Oject requirements need to be taken into account that may cause you to over-ride the initial assessment arrived at

# APPENDIX 7. OUTCOMES OF THE 2014 TO 2020 BLUEPRINT

	Action 2014	Timeframe	Opportunities and Constraints	Responsibility	Comments review from March2019 update	Further comments B/P review 2020
Cla					March2013 upuate	
Sn	ort term 1year					
	In collaboration with the community,	Short Term	This will require the	Community Services	This is a continual process with	Although the Karmai centre is successful, changes to Kindergarten
1.	review underutilised facilities to		identification and planning for	and Engineering	facilities being identified for	ages funding and timing has put significant pressure on most early
	optimise use to a smaller number of		facilities that are currently	Services	optimisation as the need arises.	years facilities, many are at capacity. The hours/funding has been
	strategically located multipurpose		under-utilised to be		The amalgamation of early years	reviewed and some shortfalls addressed.
	facilities. This may include a		redeveloped into multipurpose		services in Korumburra into the	The 'Korumburra hub' has been budgeted for, planning is
	reassessment of some facilities,		facilities.		Karmai Community Children's	advanced this facility will bring together Library, Milperra house,
	redevelopment of others and change of				Centre is a successful outcome.	historic society, centre link. Foodbank, rotary.
	use for some community facilities.					A community hub in Leongatha is in the early planning stages,
						includes library, community house and may include other
						community services
	Investigate staffing of future	Short Term	Staffing. It is important to	Community Services	This is an ongoing process as	The dot points are all used when considering a multipurpose
2.	multipurpose community centres by		identify not only staff funding		projects are investigated. Karmai	facility.
			sources but to clearly define and		Community Children's Centre	The incorporation of council services to date has not been included
	neighbourhood house, library or Visitor		articulate any benefits to the		Inc. is an effective outcome of	in either Hub proposal. This approach may change if the
	Information Centre and		community and/or Council.		this action being the	opportunity arises.
	☑ Incorporate Council customer service		Council to investigate methods		amalgamation of two	
	into the model.		to staff future community		organisations; Birralee Childcare	Other possible Hub sites include Nyora (a growth area) and Foster
	② Consider the location of commercial		facilities.		Centre and Korumburra	(a longer-term option)
	activities on site and a range of		Investigate the Welshpool RTC		Kindergarten.	
	government and non-government		model for providing extended		The Korumburra and Leongatha	
	services should also be considered.		services based on commercial		Community Hubs are being	
			principles		investigated (refer to action 11	
					under "Medium Term").	
	Provide spaces for the delivery of youth	Short Term	Initially focus on Leongatha and	Engineering Services	This remains an ongoing action,	People of all ages have the opportunity to hire rooms/halls etc. for
3.	programs and services within future		Korumburra e.g. Skate parks,	and Community	however it has to date been	events and functions. Younger people need support/subsidies to
	multipurpose community facilities		Flexible Youth Spaces and Drop-	Services	limited to skate parks	gain access/use of these facilities. Skate parks remain the primary
			In Centres.			SGSC infrastructure development targeted for youth
			To be determined on a case x			<u>The South Gippsland Youth strategy 2019-2023</u> provides direction
			case basis.			in this area

	Action 2014	Timeframe	Opportunities and Constraints	Responsibility	Comments review from	Further comments B/P review 2020
					March2019 update	
	Prioritise and implement Paths and Cycle	Short Term	Noted as a consistent theme in	Engineering Services	This is an ongoing action. The	The GSRT will be extended from Leongatha to Nyora, funding has
4.	paths as identified in community plans and		community plans, and consistent		Paths and Trails Strategy was	been sourced and works commenced. It is anticipated that the
	the SGSC Paths and Trails Strategy 2010 and		with the direction of Open Space		adopted at the 30 May 2018	Leongatha to Nyora extension will cost approximately \$6M.
	include in the Capital Works 15 yr. budget;		and Recreation Strategy.		Ordinary Council Meeting.	Further funding is being sought.
					Outcomes are the completed	The Jumbunna Road, Korumburra shared path construction
					Great Southern Rail Trail (GSRT)	project has progressed to the construction phase.
					works and advocacy for future	
					stages, as well as the Jumbunna	
					Road, Korumburra shared path	
					scheduled for completion in the	
					2018/19 FY.	
	Investigate the need for additional indoor	Short Term	Secondary College has an existing	Engineering and	Community discussion has	This item needs reviewing.
5.	leisure facilities in particular to service the		facility consider upgrading.	Community Services	occurred as part of the	The condition of the existing facility at the Mirboo North High
	Mirboo North catchment		Co-locate with any pool		consultation for the pool	School is in decline.
			upgrade/extension/ relocation.		redevelopment to recommend a	
					range of sites to consider.	
					Consensus wasn't sought during	
					this process so this action is to	
					be explored further. This project	
					has been postponed as the	
					Mirboo North Pool has taken	
					precedence. However, an indoor	
					activity space has been included	
					in the Mirboo North Pool	
					upgrade.	
	Investigate the expansion of Mirboo North	Short Term	Part of community hubs plans	Engineering and	This has been highlighted as part	There have been major changes to preschool facility use and
6.	Kindergarten with inclusion of Maternal and			Community Services	of the Early Years Infrastructure	capacity since 2014
	Child Health service and follow on impact on				Review with further community	Implementation of universal three-year-old kindergarten
	the Mirboo North Library.				consultation required.	effectively doubling demand for kindergarten services across the
						Shire.
						Increasing demand for kindergarten and already constrained child
						care services driven by population growth and labour market
						needs.

	Action 2014	Timeframe	Opportunities and Constraints	Responsibility	Comments review from	Further comments B/P review 2020
					March2019 update	
						Aging and inflexible infrastructure, limiting the capacity of the
						service system to meet demand.
						Growth of numbers have been in the corresponding general
						population growth areas of Leongatha, Korumburra, Foster (to a
						lesser extent) and in the west the Nyora, Loch, Poowong cluster
						Mirboo North and Meeniyan will most likely follow with demand
						that exceeds capacity in the near future.
Me	edium term					
	Continue to gather community facility	On Going	Community facility data may	Community	This is continually being	With a stronger emphasis on Equality highlighted in the <i>Local</i>
7.	information data and build community		address the discrepancies in the	,		Government Bill 2019 of the LGA. Council may need to consider all
	connections through networks with the aim		Council facility resourcing across			community infrastructure with a broader view. resulting in
	of sharing information, resources and		the Shire.			budgeting prioritising and expenditure review given the increased
	equipment				Teams as well as our Sport and	
			Some staff resourcing will need to	Engineering Services		Non-council owned/managed community infrastructure condition
			be considered	(GIS)		is falling behind Councils in many instances. Funding and volunteer
						burnout are the main contributors.
						Condition data for comparison between council and non SGSC
						facilities is scare for a variety of reasons.
					achieve this with multiple	racinates is scare for a variety of reasons.
					•	
					community organisations utilising common facilities and	
	Liaise with non-Council community facility	On Going	These volunteer groups will need	Community Services	resources.  This is continually being	Issues highlighted above, this liaison probably needs
8.	owners and managers through specific	on doing	some support to minimise	Community Services		strengthening with corresponding resourcing to ensure the
	networks seeking agreement to promote		volunteer disenchantment.		·	community groups receive support to improve facility
	access to the wider community and promote					
	shared access to these facilities networks.					management. Many non-council facilities are aging as is the
					Teams as well as our Sport and	
						Greater access and use of facilities often mean a greater load on
					close contact with the non-	
						The existing networks work well given limited resources.
					owners and managers.	Identifying areas of common need could provide more effective
						funding capability.

	Action 2014	Timeframe	Opportunities and Constraints	Responsibility	Comments review from	Further comments B/P review 2020
					March2019 update	
	Develop a Shire wide Recreation Reserve	Short to medium	A strong Recreation Reserve	Community Services and	Will commence in 2018/19	The Sport and Recreation Strategy 2020 is currently in draft form
9.	Infrastructure Plan, addressing community	term	Network has been established and	Engineering Services		as of 18/3/2020. The strategy's scope has been broadened to
	expectations for Reserve improvement and		this work should be undertaken			include recreation activities outside the more traditional Rec Res's
	equity.		collaboratively with them.			Recommendations to be evaluated through the Blueprint process
	Complete the GSRT linkages at the Black Spur	Short to medium	Dependent on government funding	Engineering Services	Complete.	Complete
10.		term				
	Develop 2 strategically located community	Medium Term	This will require the identification of	Engineering, Community	Underway. The consultants brief	Design is being finalised for the Korumburra Community Hub.
11.	hubs in Leongatha and Korumburra that are		appropriate sites and funding	and Development	for the Korumburra Hub will be	Leongatha hub has a budget allocation and its design brief is being
	well connected to public transport (where		opportunities.	Services	advertised in early June 2018.	developed.
	available), pedestrian and cycle links,		The need for a new library in		Initial internal planning has	
	commercial, retail and community activity		Leongatha and the relocation of the		commenced on the Leongatha	
	centres;		Birralee Child Care Centre and the		Hub.	
			Korumburra Kindergarten to the			
			Integrated Children's Centre are drivers			
	Plan for new recreation multipurpose	Medium Term	May be negotiated with any new	Engineering and	Negotiations with the developer	
12.	facilities in Leongatha South (north of	Wiculani Term	proposal prior to approval.	Development Services		
	Simons Lane) using a predetermined %		proposal prior to approvan		to progress this subdivision are	
	completion (50%) of sub division target as a				underway.	
	trigger for budgeting, design and					
	implementation.					
	Plan to upgrade or extend the existing and	Medium Term	Part of community hubs plans	Engineering and	Requirements for the upgrade of	Planning for a new library at Korumburra is advanced, Leongatha
13.	available library floor space for current			Community Services	the Foster Library are yet to be	Library planning is in its early stages. Lack of space continues to be
	population needs in Foster. Investigate new				determined in collaboration	an issue in Foster there doesn't appear to be a resolution to this
	static libraries in growth towns and as				with WGRLC. Planning for new	
	demanded by the community and growth					WGRLC does not directly identify any additional library sites in its
	within multipurpose facilities				Korumburra and Leongatha as	
					part of the Hub projects. The	
					tender for the design of the	
					Korumburra Hub is expected to	
	Dian for infractructure in the acceptations	Modium to Lan-	To most projected requisition	Dovolonment	be advertised in early June 2018.	Langiette Port Wolshage Leave Let al with
1.4	Plan for infrastructure in the coastal towns	Medium to Long	To meet projected population		Actions are ongoing. Completed	Long jetty Port Welshpool completed with associated car parking
14.		Term	growth, retiree influx and seasonal population variations	Engineering Services	projects are: upgrades to toilet	and display.
			Population variations	101 of 104		

	Action 2014	Timeframe	Opportunities and Constraints	Responsibility		Further comments B/P review 2020
					March2019 update	
					facilities at Sandy Poin	There will be several key infrastructure recommendations from
					Waratah Bay, and Tarwin Lowe	the following:-
					as well as a shared path alon	The Venus Bay Precinct Plan is in draft form.
					the foreshore at Port Welshpoo	<u>The Coastal Strategy 2020</u> is in public consultation phase.
						<u>The Port Welshpool Marine Precinct Plan</u> has been
						adopted by Council
	Initiate planning for the expansion or	Medium to Long	Population triggers used in	Engineering Services	Actions are ongoing. Karma	i
15.	upgrade of multipurpose facilities in the	Term	conjunction with a range of criteria		Community Childrens Centre is	a e
	smaller towns using a range of triggers and		as set out in Appendix 1		completed project. Th	e
	standards				Korumburra and Leongath	a e
					Hubs are in the early an	
					investigation stages. A similar	r
					approach is being taken to that	t
					which was used for the Baron	i
					Centre in Mirboo North t	
					enable a wider range o	f
					community groups to use th	
					facilities.	
Lo	ng Term 10 – 15 Years					
	Seek external funding for future	Long Term				All options are considered in the planning and design process of
16.	multipurpose facilities including developer		design work	and Corporate Services	outcome is the Karma	i any infrastructure proposal
	contributions, community contributions,				Community Children's Centr	e
	facility rationalisation, voluntary community				project where both State	Nyora community centre may a be consideration for this timeline
	management agreements, commercial arrangements and government grants;				Federal and community funding	to match forecast growth.
	diffungements and government grains,				was secured.	
	Continue the GSRT from Welshpool to	Long Term	Community support and funding	Engineering Services	The project has been advance	Extensions to the Great Southern Rail Trail are still on the list for
17.	Yarram		required beyond Welshpool		due to current governmen	t both South Gippsland Shire and Wellington Shire both have
					grant funding. The budget ha	recently received grant funding.
					been allocated in 2019/20 an	d
					the project will be delivere	d
		<u> </u>				

	Action 2014	Timeframe	Opportunities and Constraints	Responsibility	Comments review from	Further comments B/P review 2020
					March2019 update	
					collaboratively with Wellington	The municipalities are seeking \$1.5 million to cover the shortfall in
					Shire Council	their \$4.8 million plan to fill in the missing 20-or-so-kilometre
						section of the Rail Trail between Welshpool and Alberton.
	Investigate the extension of the Rail Trail	Long Term	Community support, adjoining LGA	Engineering Services	Currently in discussions with	Due to the progress of the GSRT between Leongatha and
18.	from Nyora to Anderson		support and funding required		Bass Coast Shire Council who has	Nyora/Clyde this project is very long term
					indicated interest in the project.	Refer to the Paths and Trails Strategy adopted 30 May 2018
					The opportunity has arisen since	
					2014 to investigate extension of	
					the Rail Trail from Leongatha to	
					Nyora and considerable initial	
					investigation work has	
					commenced on this project.	
	Investigate the need for a community hub in	Long Term	Population triggers used in	Engineering Services	Yet to be commenced.	Population growth forecasts indicate that Planning should be
19.	Nyora when population triggers are		conjunction with a range of criteria			initiated to ensure a 'shovel ready' community hub is ready for
	activated		as set out in Appendix 1			funding in 5 years

