Department of Environment, Land, Water and Planning

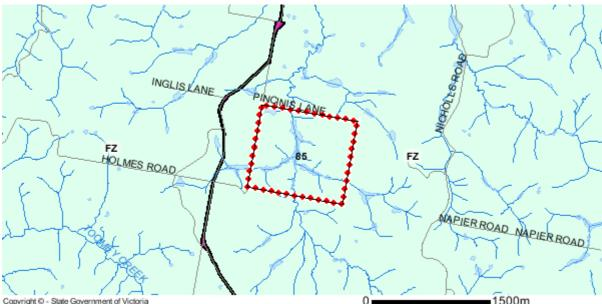
Planning Property Report

from www.planning.vic.gov.au on 17 November 2017 12:24 PM

Address: 85 TREASES LANE MIRBOO NORTH 3871 Lot and Plan Number: Lot 1 TP680233 Local Government (Council): SOUTH GIPPSLAND Council Property Number: 187483 Directory Reference: VicRoads 97 D9

Planning Zone


FARMING ZONE (FZ) SCHEDULE TO THE FARMING ZONE (FZ)



ment of Victoria Conv right © - State Go

Note: labels for zones may appear outside the actual zone - please compare the labels with the legend.

Zones Legend



Copyright © - State Government of Victoria

Disclaimer: This content is provided for information purposes only. No claim is made as to the accuracy or authenticity of the content. The Victorian Government does not accept any liability to any person for the information provided.



Environment, Land, Water and Planning

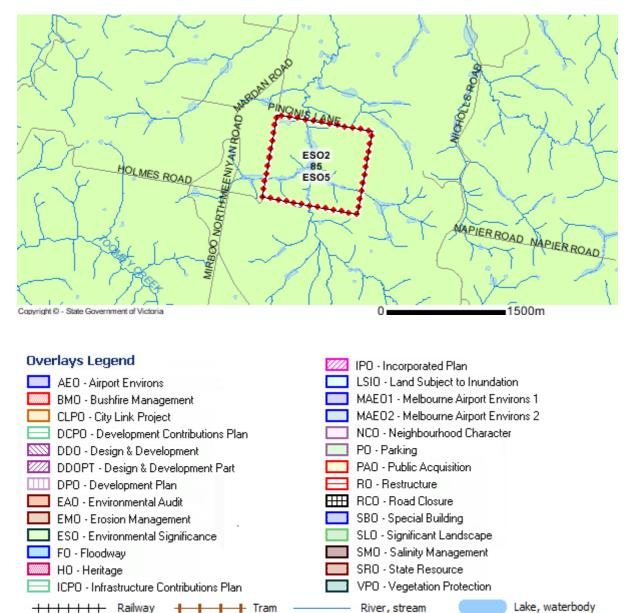
Read the full disclaimer at www.land.vic.gov.au/home/copyright-and-disclaimer Ordinary Meeting of Council No. 419 - 20 December 2017

Agenda - 20 December 2017

Department of Environment, Land, Water and Planning

Planning Overlays

ENVIRONMENTAL SIGNIFICANCE OVERLAY (ESO) ENVIRONMENTAL SIGNIFICANCE OVERLAY - SCHEDULE 2 (ESO2) ENVIRONMENTAL SIGNIFICANCE OVERLAY - SCHEDULE 5 (ESO5)



Lake, waterbody

Note: due to overlaps some colours on the maps may not match those in the legend.

Copyright © - State Government of Victoria Disclaimer: This content is provided for information purposes only. No claim is made as to the accuracy or authenticity of the content. The Victorian Government does not accept any liability to any person for the information provided.

Read the full disclaimer at www.land.vic.gov.au/home/copyright-and-disclaimer Ordinary Meeting of Council No. 419 - 20 December 2017

Department of Environment, Land, Water and Planning

Further Planning Information

Planning scheme data last updated on 15 November 2017.

A **planning scheme** sets out policies and requirements for the use, development and protection of land. This report provides information about the zone and overlay provisions that apply to the selected land. Information about the State, local, particular and general provisions of the local planning scheme that may affect the use of this land can be obtained by contacting the local council or by visiting <u>Planning Schemes Online</u>

This report is NOT a **Planning Certificate** issued pursuant to Section 199 of the Planning & Environment Act 1987. It does not include information about exhibited planning scheme amendments, or zonings that may abut the land. To obtain a Planning Certificate go to <u>Titles and Property Certificates</u>

For details of surrounding properties, use this service to get the Reports for properties of interest

To view planning zones, overlay and heritage information in an interactive format visit Planning Maps Online

For other information about planning in Victoria visit www.planning.vic.gov.au

Copyright © - State Government of Victoria Disclaimer: This content is provided for information purposes only. No claim is made as to the accuracy or authenticity of the content. The Victorian Government does not accept any liability to any person for the information provided.

Read the full disclaimer at www.land.vic.gov.au/home/convright-and-disclaimer Ordinary Meeting of Council No. 419 - 20 December 2017

