Environment, Land, Water and Planning

Planning Property Report

from www.planning.vic.gov.au on 17 November 2017 11:03 AM

Address: 30 BROWN STREET LEONGATHA 3953

Lot and Plan Number: Lot 1 TP157404

Local Government (Council): SOUTH GIPPSLAND Council Property Number: 201691

Directory Reference: VicRoads 710 A10

See next page for planning information

Copyright © - State Government of Victoria

Disclaimer: This content is provided for information purposes only. No claim is made as to the accuracy or authenticity of the content. The Victorian Government does not accept any liability to any person for the information provided.

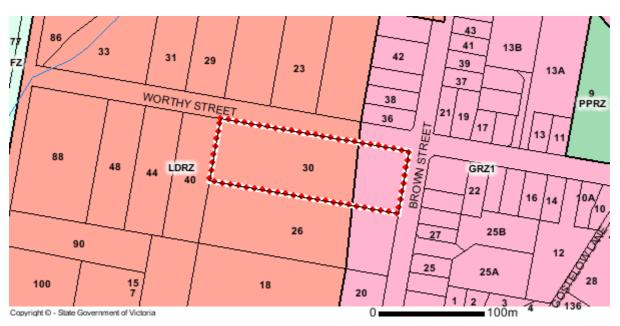
Read the full disclaimer at www.land.vic.gov.au/home/copyright-and-disclaimer Ordinary Meeting of Council No. 419 - 20 December 2017



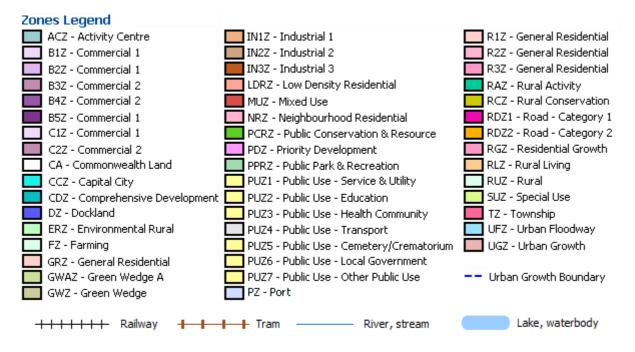
Water and Planning

Planning Zones

GENERAL RESIDENTIAL ZONE (GRZ)
GENERAL RESIDENTIAL ZONE - SCHEDULE 1 (GRZ1)
LOW DENSITY RESIDENTIAL ZONE (LDRZ)
SCHEDULE TO THE LOW DENSITY RESIDENTIAL ZONE (LDRZ)



Note: labels for zones may appear outside the actual zone - please compare the labels with the legend.



Copyright © - State Government of Victoria

Disclaimer: This content is provided for information purposes only. No claim is made as to the accuracy or authenticity of the content. The Victorian Government does not accept any liability to any person for the information provided.

VICTORIA State Government of



Read the full disclaimer at www.land.vic.gov.au/home/copyright-and-disclaimer Ordinary Meeting of Council No. 419 - 20 December 2017

Water and Planning

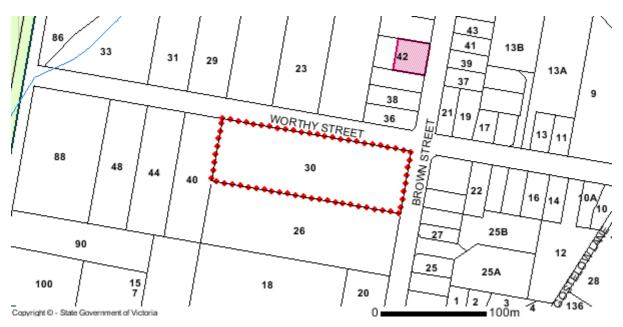
Planning Overlay

None affecting this land - there are overlays in the vicinity

DEVELOPMENT PLAN OVERLAY (DPO)

ENVIRONMENTAL SIGNIFICANCE OVERLAY (ESO)

HERITAGE OVERLAY (HO)





Note: due to overlaps some colours on the maps may not match those in the legend.

Copyright © - State Government of Victoria

Disclaimer: This content is provided for information purposes only. No claim is made as to the accuracy or authenticity of the content. The Victorian Government does not accept any liability to any person for the information provided.

VICTORIA Environment, Land, Water and Planning

Water and Planning

Further Planning Information

Planning scheme data last updated on 15 November 2017.

A **planning scheme** sets out policies and requirements for the use, development and protection of land. This report provides information about the zone and overlay provisions that apply to the selected land. Information about the State, local, particular and general provisions of the local planning scheme that may affect the use of this land can be obtained by contacting the local council or by visiting <u>Planning Schemes Online</u>

This report is NOT a **Planning Certificate** issued pursuant to Section 199 of the Planning & Environment Act 1987. It does not include information about exhibited planning scheme amendments, or zonings that may abut the land. To obtain a Planning Certificate go to <u>Titles and Property Certificates</u>

For details of surrounding properties, use this service to get the Reports for properties of interest

To view planning zones, overlay and heritage information in an interactive format visit Planning Maps Online

For other information about planning in Victoria visit www.planning.vic.gov.au

Disclaimer: This content is provided for information purposes only. No claim is made as to the accuracy or authenticity of the content. The Victorian Government does not accept any liability to any person for the information provided.

VICTORIA State Government

Environment, Land, Water and Planning

Read the full disclaimer at www.land.vic.gov.au/home/copyright-and-disclaimer Ordinary Meeting of Council No. 419 - 20 December 2017