**Planning Property Report** 

from www.planning.vic.gov.au on 11 January 2018 05:04 PM

Address: 141-143 JUPITER BOULEVARD VENUS BAY 3956

Lot and Plan Number: Lot 22 LP52658

Local Government (Council): SOUTH GIPPSLAND Council Property Number: 180293

Directory Reference: VicRoads 711 S8

This property has a total of 2 parcels.

For full parcel details get the free Basic Property report at Property Reports

See next page for planning information

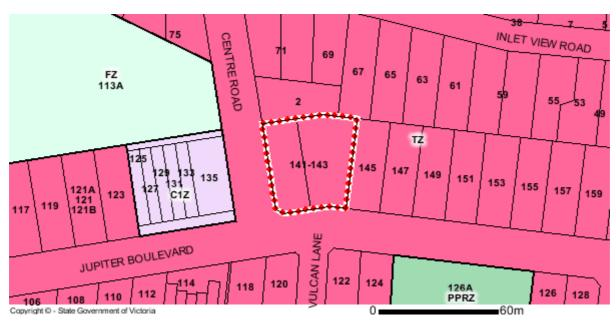
Copyright © - State Government of Victoria

Disclaimer: This content is provided for information purposes only. No claim is made as to the accuracy or authenticity of the content. The Victorian Government does not accept any liability to any person for the information provided.


Read the full disclaimer at <a href="https://www.land.vic.gov.au/home/copyright-and-disclaimer">www.land.vic.gov.au/home/copyright-and-disclaimer</a>
Ordinary Meeting of Council No. 421 - 28 March 2018

# **Planning Zone**

TOWNSHIP ZONE (TZ)
SCHEDULE TO THE TOWNSHIP ZONE (TZ)



Note: labels for zones may appear outside the actual zone - please compare the labels with the legend.

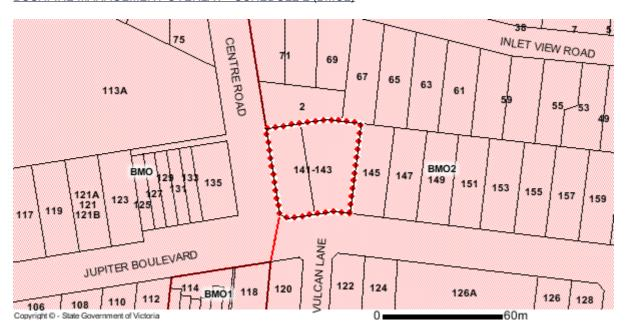


Copyright © - State Government of Victoria

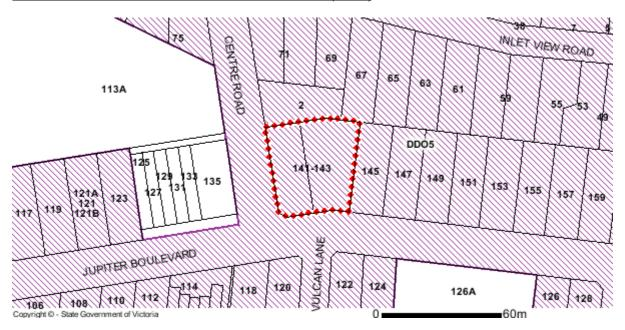
**Disclaimer:** This content is provided for information purposes only. No claim is made as to the accuracy or authenticity of the content. The Victorian Government does not accept any liability to any person for the information provided.

# **Planning Overlays**

# **BUSHFIRE MANAGEMENT OVERLAY (BMO) BUSHFIRE MANAGEMENT OVERLAY - SCHEDULE 2 (BMO2)**



### **DESIGN AND DEVELOPMENT OVERLAY (DDO)** DESIGN AND DEVELOPMENT OVERLAY - SCHEDULE 5 (DDO5)



Copyright © - State Government of Victoria


Disclaimer: This content is provided for information purposes only. No claim is made as to the accuracy or authenticity of the content. The Victorian Government does not accept any liability to any person for the information provided.

Read the full disclaimer at <a href="https://www.land.vic.gov.au/home/copyright-and-disclaimer">www.land.vic.gov.au/home/copyright-and-disclaimer</a>
Ordinary Meeting of Council No. 421 - 28 March 2018

# **Planning Overlays**

ENVIRONMENTAL SIGNIFICANCE OVERLAY (ESO)
ENVIRONMENTAL SIGNIFICANCE OVERLAY - SCHEDULE 7 (ESO7)





Note: due to overlaps some colours on the maps may not match those in the legend.

**Disclaimer:** This content is provided for information purposes only. No claim is made as to the accuracy or authenticity of the content. The Victorian Government does not accept any liability to any person for the information provided.

#### **Further Planning Information**

Planning scheme data last updated on 20 December 2017.

A **planning scheme** sets out policies and requirements for the use, development and protection of land. This report provides information about the zone and overlay provisions that apply to the selected land. Information about the State, local, particular and general provisions of the local planning scheme that may affect the use of this land can be obtained by contacting the local council or by visiting <u>Planning Schemes Online</u>

This report is NOT a **Planning Certificate** issued pursuant to Section 199 of the Planning & Environment Act 1987. It does not include information about exhibited planning scheme amendments, or zonings that may abut the land. To obtain a Planning Certificate go to <u>Titles and Property Certificates</u>

For details of surrounding properties, use this service to get the Reports for properties of interest

To view planning zones, overlay and heritage information in an interactive format visit Planning Maps Online

For other information about planning in Victoria visit <a href="www.planning.vic.gov.au">www.planning.vic.gov.au</a>

**Disclaimer:** This content is provided for information purposes only. No claim is made as to the accuracy or authenticity of the content. The Victorian Government does not accept any liability to any person for the information provided.

Read the full disclaimer at www.land.vic.gov.au/home/copyright-and-disclaimer Ordinary Meeting of Council No. 421 - 28 March 2018